# City Council Meeting City Hall Webster City, Iowa April 19, 2021 6:00 p.m.

# Council Members and minimal staff will be meeting in the Council Chambers at City Hall.

Due to the COVID-19 concerns and social distancing recommendations, this meeting will be Open to the Public by ELECTRONIC MEANS ONLY. Iowa Code Section 21.8 outlines the guidelines to hold an electronic meeting when there are valid concerns that an in-person meeting is "impossible or impractical".

Topic: City Council Meeting - City of Webster City Time: April 19, 2021 06:00 PM Join Zoom Meeting

#### https://us02web.zoom.us/j/88035264164

Meeting ID: 880 3526 4164 One tap mobile +13126266799,,88035264164# US (Chicago) +16465588656,,88035264164# US (New York)

Dial by your location +1 312 626 6799 US (Chicago) +1 646 558 8656 US (New York) +1 301 715 8592 US (Washington DC) +1 346 248 7799 US (Houston) +1 669 900 9128 US (San Jose) +1 253 215 8782 US (Tacoma) Meeting ID: 880 3526 4164 Find your local number: https://us02web.zoom.us/u/keaJ0sC4lk

Join by Skype for Business https://us02web.zoom.us/skype/88035264164

The meeting can also be accessed by visiting the City of Webster City Facebook page where it will be live-streamed at <u>https://www.facebook.com/cityofwebstercity/</u> The video will also be posted to our YouTube Channel.

Anyone wishing to submit questions prior to the meeting, please email those to karyl\_bonjour@webstercity.com or lhenderson@webstercity.com

Through the Zoom meeting, people will be able to message (Chat) with the Moderator if they wish or call in by phone. If they wish to speak on a topic, the Moderator will alert the Mayor of the participant wishing to speak. Participants speaking must provide their names and addresses. All participants will be muted upon joining the meeting and the Moderator will unmute Council Members and participants who have messaged and wish to speak on a topic. (Participants are encouraged to keep their individual computers muted at times when they are not speaking to minimize background noise). The Moderator of the Zoom meeting reserves the right to remove any participant engaging in inappropriate behavior or obscene language. City Council Meeting Agenda April 19, 2021

# **ROLL CALL**

## Motion on Approval of Agenda

## Pledge of Allegiance

# A. PETITIONS – COMMUNICATIONS – REQUESTS

This is the time of the meeting that a citizen may address the Council on a matter not on the Agenda. (no more than five minutes per person) Except in cases of emergency, the City Council will not take any action at this meeting, but may ask the City Staff to research the matter or have the matter placed on the Agenda for a future meeting.

# 1. Public Information

# B. MINUTES AND CLAIMS

The following items have been deemed to be non-controversial, routine actions to be approved by the Council in a single motion.

If a Council member, or a member of the audience wishes to have an item removed from this list, it will be considered in its normal sequence on the Agenda.

- 1. <u>Minutes</u> of April 5, 2021
- 2. <u>Resolution</u> on <u>Payroll</u> for the period ending April 10, 2021 and paid on April 16, 2021
- 3. Resolution on Bills Fund List

# C. GENERAL AGENDA

# 1. PUBLIC HEARING 6:05 P.M.

Public Hearing on proposed Plans and Specifications and proposed form of Contract and Estimate of Cost for Construction of 2020 Sewer Rehabilitation and Repair Project.

# COUNCIL MEMORANDUM MAPS-5 ENGR LTR

- a. <u>Resolution</u> finally approving and confirming Plans, Specifications and Form of Contract and Estimate of Cost for the 2020 Sewer Rehabilitation and Repair Project.
- b. <u>Resolution</u> awarding Contract for the 2020 Sewer Rehabilitation and Repair Project to Nels Pederson Company, Inc., Badger, Iowa in the amount of \$170,095.00

City Council Meeting Agenda April 19, 2021

- <u>COUNCIL MEMORANDUM</u>: Second reading of a proposed Ordinance, an Ordinance amending the Code of Ordinances of the City of Webster City, Iowa, 2019, by Adding Subsections (36) and (37) to Chapter 46, Article II, Section 46-50 – Stop Requirements At Certain Streets. <u>MAPS</u> <u>ORDINANCE</u> TRAFFIC MINUTES
- 3. <u>COUNCIL MEMORANDUM</u>: <u>Resolution</u> awarding contract for the Concrete Crushing Project to Mobile Crushing & Recycling Inc. in the amount of \$102,500.00.
- 4. <u>COUNCIL MEMORANDUM</u>: <u>Resolution</u> accepting work, authorizing payment of Final Estimate with the Final Retainage in the amount of \$66,996.50 in 30 days to Jensen Builders, LTD., Fort Dodge, Iowa for the completion of the 2020 Street Department Maintenance Building Project. <u>ENGRLTR-PAY10</u>
- 5. <u>COUNCIL MEMORANDUM</u>: <u>Resolution</u> authorizing entering into Amendment No. 10A to the On-Call Street Paving Specialist Agreement of February 6, 2017 with Snyder and Associates, Inc., Ankeny, Iowa in connection with the 2021 Second Street Reconstruction Project with included alternates, in the amount of \$110,300.00. <u>AMENDMENT</u> ENGRLTR
- <u>COUNCIL MEMORANDUM</u>: <u>Resolution</u> approving Amendment No. 16 to the On-Call Street Paving Specialist Agreement with Snyder & Associates, Inc., Ankeny, Iowa for professional services to complete the 2021 HMA Street Improvement Project, in the amount of \$162,800.00. <u>MAPS</u> <u>AMENDMENT</u>
- <u>Resolution</u> repealing Resolution No. 2021-092 adopted April 5, 2021 approving Change <u>Order No. 1</u> to the 2020 HMA Street Improvements Project with Fort Dodge Asphalt, Inc., Fort Dodge, Iowa, increase of \$27,498.74, by confirming the Original Contract Amount.
- 8. <u>COUNCIL MEMORANDUM</u>: <u>Resolution</u> setting time and place for a Public Hearing on an application for Voluntary Annexation located West of the Corporate limits of Webster City, Iowa. (*May 17 6:05 pm*) <u>MAPS</u> <u>APPLICATION</u> <u>COUNTY RES</u> NOTICE
- 9. Plan update Fuller Hall Hours
- 10. Discuss possible CleanUp/DropOff day.

3

City Council Meeting Agenda April 19, 2021

# D. REPORTS AND RECOMMENDATIONS OF OFFICERS, BOARDS AND COMMISSIONS

The following items have been deemed to be non-controversial, routine actions to be approved by the Council in a single motion. If a Council member, or a member of the audience wishes to have an item removed from this list, it will be considered in its normal sequence on the Agenda

- Motion to accept and place on file the March 2021 Financial Reports: Financial Report-Treasurer Bank Reconciliation Report Public Funds Checking Account Public Funds SWEEP Account Public Funds USDA Revolving Loan Account Receipts Summary of Investments
- 2. Motion to accept and place on file the <u>March\_2021 City Manager</u> Reports Electric, Wastewater, Water, Electric YTD, Water YTD. Inspection Report
- 3. Motion to accept and place on file the <u>Police Department</u> March report.
- 4. Motion to accept and place on file the <u>Fire Department</u> March report.
- 5. Motion to accept and place on file the <u>April 2021 Hamilton County</u> Solid Waste Commission Packet.
- 6. Council Committee Reports.
- 7. Other reports and recommendations

### E. Adjourn

4 of 176

NOTE: The Council may act by motion, resolution or ordinance on items listed on the Agenda

# CITY COUNCIL MEETING MINUTES Webster City, Iowa April 5, 2021

The City Council met in regular session at the City Hall, Webster City, Iowa at 6:00 p.m. on April 5, 2021, upon call of the Mayor and the advance agenda. The meeting was called to order by Mayor John Hawkins and roll being called there were present in Council Chambers John Hawkins, Mayor, and the following Council Members: Katelin Hartmann, Matt McKinney, Brian Miller and Logan Welch.

Iowa Code Section 21.8 outlines the guidelines to hold an electronic meeting when there are valid concerns that an in-person meeting is "**impossible or impractical**". Due to the COVID-19 concerns and social distancing recommendations, this meeting was Open to the Public by electronic means ONLY by utilizing the Zoom Platform. Details were provided in using the Zoom platform either by joining through the web portal or by calling in to view or participate.

It was moved by McKinney and seconded by Hartmann to approve the agenda with the removal of Items 15, 16, & 17.

ROLL CALL: Hartmann, Hawkins, McKinney, Miller and Welch voting aye.

Mayor John Hawkins led the Pledge of Allegiance.

# **PETITIONS – COMMUNICATIONS – REQUESTS**

Meredith Bargfrede, joined through Zoom, and provided an update on the fundraising efforts and plans for the basketball court at Wehrheim Park.

# PUBLIC INFORMATION

Mayor Hawkins mentioned to Council Members that in the near future they will need to take a hard look at water and sewer rates and the possibility of implementation of storm water rates as well. Dodie Wolfgram, Finance Director, provided Council with previous dates when water rates were revised in 2013 and sewer rates were revised in 2014. She mentioned that these have all been discussed previously and with all the projects coming up and needing to be completed, review of these rates need to be a priority.

# **MINUTES AND CLAIMS**

It was moved by Miller and seconded by Welch that the following motion and Resolutions be approved and adopted collectively:

1. That the meeting minutes of March 13, March 15 and March 25, 2021 be approved.

2. That Resolution No. 2021-076 approving Payroll for the period ending March 13, 2021 and paid on March 19, 2021 in the amount of \$158,937.98 be passed and adopted.

3. That Resolution No. 2021-077 approving Payroll for the period ending March 27, 2021 and paid on April 2, 2021 in the amount of \$161,331.45 be passed and

adopted. 4. That Resolution No. 2021-078 approving bills paid in the amount of \$334,408.18 be passed and adopted.

ROLL CALL: Hawkins, McKinney, Miller, Welch and Hartmann voting aye.

# GENERAL AGENDA

# 1. **PUBLIC HEARINGS (3)**

1A. April 5, 2021 at 6:05 p.m. in Council Chambers at City Hall, Webster City, Iowa and via Zoom, being the time and place for a Public Hearing on proposed Plans and

Specifications and proposed form of Contract and Estimate of Cost for Construction of 2021 Brewer Creek Shelter Project, the same was held. No written objections were received and no oral objections were presented.

1A. (1) It was moved by Welch and seconded by McKinney that Resolution No. 2021-079 finally approving and confirming Plans, Specifications and Form of Contract and Estimate of Cost for the 2021 Brewer Creek Shelter Project be passed and adopted.

ROLL CALL: McKinney, Miller, Welch, Hartmann and Hawkins voting aye. 1A. (2) It was moved by Welch and seconded by McKinney that Resolution No. 2021-080 awarding Contract for the 2021 Brewer Creek Shelter Project to Peterson Construction, Webster City, Iowa in the amount of \$51,300.00 be passed and adopted.

ROLL CALL: Miller, Welch, Hartmann, Hawkins and McKinney voting aye.

1B. April 5, 2021 at 6:05 p.m. in Council Chambers at City Hall, Webster City, Iowa and via Zoom, being the time and place for a Public Hearing on proposed Plans and Specifications and proposed Form of Contract and Estimate of Cost for Construction of West Twin Park Shelter Project, the same was held. No written objections were received and no oral objections were presented.

1B. (1) It was moved by Welch and seconded by McKinney that Resolution No. 2021-081 finally approving and confirming Plans, Specifications and Form of Contract and Estimate of Cost for the West Twin Park Shelter Project be passed and adopted.

ROLL CALL: Welch, Hartmann, Hawkins, McKinney and Miller voting aye.
 1B. (2) It was moved by McKinney and seconded by Welch that Resolution
 No. 2021-082 awarding Contract for the West Twin Park Shelter Project to Habhab Construction, Inc., Webster City, Iowa in the amount of \$65,062.00 be passed and adopted.

ROLL CALL: Hartmann, Hawkins, McKinney, Miller and Welch voting ave.

1C. April 5, 2021 at 6:05 p.m. in Council Chambers at City Hall, Webster City, Iowa and via Zoom, being the time and place for a Public Hearing on proposed Plans and Specifications and proposed Form of Contract and Estimate of Cost for Furnishing Materials for the 2021 Second and Beach Street Electrical Project, the same was held. No written objections were received and no oral objections were presented.

1C. (1) It was moved by Welch and seconded by McKinney that Resolution No. 2021-083 finally approving and confirming Plans, Specifications and Form of Contract and Estimate of Cost for furnishing Materials for the 2021 Second and Beach Street Electrical Project with removal of line item number 05617 line 3, be passed and adopted.

 ROLL CALL: Hawkins, McKinney, Miller, Welch and Hartmann voting aye.
 1C. (2) It was moved by Welch and seconded by Hartmann that Resolution No. 2021-084 awarding Contracts for furnishing Materials for the 2021 Second and Beach Street Electrical Project to: RESCO, Ankeny, IA in the amount of \$51,767.76 and Irby Corp, Rapid City, SD in the amount of \$8,687.70 be passed and adopted.

 ROLL CALL: McKinney, Miller, Welch, Hartmann and Hawkins voting aye.
 1C. (3) It was moved by McKinney and seconded by Hartmann that Resolution No. 2021-085 setting May 3, 2021 at 6:05 p.m. in Council Chambers at City Hall for a Public Hearing on proposed Specifications and proposed Form of Contract

and Estimate of Cost for furnishing 750 KCMIL Primary Cable for the 2021 Second and Beach Street Electrical Project be passed and adopted.

ROLL CALL: Miller, Welch, Hartmann, Hawkins and McKinney voting aye. Ken Wetzler, Public Works Director, through Zoom, provided details on the Public Hearings and Resolutions approved above for the projects to move forward and be completed.

2. It was moved by Welch and seconded by Hartmann that request from Police Chief to Purchase a Base Radio from Motorola and Electronic Engineering (State Bid) in the amount of \$218,390.00 be approved.

ROLL CALL: Welch, Hartmann, Hawkins, McKinney and Miller voting aye. Police Chief Shiloh Mork, joined through Zoom, and provided a short history of the current radio and explained the need for replacement.

3. It was moved by Hartmann and seconded by Welch that Resolution No. 2021-086 directing publication of Gross Wage Salaries for full time and part time City Employees for the Calendar Year 2020 be passed and adopted.

ROLL CALL Hartmann, Hawkins, McKinney, Miller and Welch voting aye. 4. It was moved by Miller and seconded by Hartmann authorizing entering into a three year agreement with Williams & Company P.C., Le Mars, Iowa, to provide auditing services for fiscal years ending 2021, 2022 and 2023 and to complete the Annual Financial Report, with the option of a possible two year agreement extension for 2024 and 2025 be approved.

ROLL CALL: Hawkins, McKinney, Miller, Welch and Hartmann voting aye. Dodie Wolfgram, Finance Director, joined through Zoom and informed Council that bids were solicited and Williams & Company, P.C., was the only one to return a bid. This is the same company that currently performs the City annual audit.

5. It was moved by Welch and seconded by Miller that the First reading of a proposed Ordinance, an Ordinance amending the Code of Ordinances of the City of Webster City, Iowa, 2019, by Adding Subsections (36) and (37) to Chapter 46, Article II, Section 46-50 – Stop Requirements At Certain Streets be approved.

ROLL CALL: McKinney, Miller, Welch, Hartmann and Hawkins voting aye. Public Works Director Wetzler, joined through Zoom and discussed the placement of these signs with Council in regard to the recommendation by the Traffic Study Committee.

6. It was moved by Miller and seconded by McKinney that Resolution No. 2021-087 accepting and executing of the easement from Mann-Son Properties, LLC for the 2020-2021 Edgewood Water Main Loop Project be passed and adopted.

ROLL CALL: Miller, Welch, Hartmann, Hawkins and McKinney voting aye. Public Works Director Wetzler, through Zoom, provided details of the easement and project location. This will be done through directional boring due to the mature trees in the area.

7. It was moved by Miller and seconded by McKinney that Resolution No. 2021-088 approving consent for MidAmerican Energy Company to proceed with actions to allow an Interconnect with the Lehigh-Webster Station be passed and adopted.

ROLL CALL: Welch, Hartmann, Hawkins, McKinney and Miller voting aye. 8. It was moved by Welch and seconded by Hartmann that Resolution No. 2021-089 authorizing the Mayor and City Clerk to enter into an Agreement for Architectural Services with RDG IA Inc. related to the Wilson Brewer Park Depot Restoration Project in the amount of \$24,580.00 be passed and adopted.

ROLL CALL: Hartmann, Hawkins, McKinney, Miller and Welch voting aye.

3

Larry Flaws, Director of Park and Recreation and Public Grounds, joined through Zoom and informed Council this is last piece of the puzzle at the Wilson Brewer Park. He stated that the Depot is sitting the same as it was when moved to the site in 1973 and provided information on some of the improvements that may possibly be considered. The architectural services will be paid with Enhance Hamilton County Funds.

9. It was moved by Miller and seconded by Welch that Resolution No. 2021-090 approving submittal of a Grant Application for Region V Surface Transportation Block Grant Program (STBG) and Commitment of Matching funds be passed and adopted. ROLL CALL: Hawkins, McKinney, Miller, Welch and Hartmann voting aye. Public Works Director Wetzler, joined through Zoom, and gave details of the Grant Program and informed the funds would be used for repairs on Beach Street and would be received in 2025. Plans can be modified as the project date gets closer.

10. It was moved by McKinney and seconded by Hartmann that Resolution No. 2021-091 authorizing the Mayor and City Clerk to enter into a three-year agreement with The Pavement Doctor, Fort Dodge, Iowa providing for Spray Injection Patching Services in the amount of \$15,000.00/year – total \$45,000.00 be passed and adopted. ROLL CALL: McKinney, Miller, Welch, Hartmann and Hawkins voting aye.

11. It was moved by McKinney and seconded by Welch that Resolution No. 2021-092 approving Change Order No. 1 to the 2020 HMA Street Improvements Project with Fort Dodge Asphalt, Inc., Fort Dodge, Iowa– increase of \$27,498.74 be passed and adopted. ROLL CALL: Miller, Welch, Hartmann, Hawkins and McKinney voting aye. Public Works Director Wetzler, through Zoom, informed Council the Change Order would consist of work to be completed in the Cemetery and for the basketball court at Wehrheim Park.

12. It was moved by Miller and seconded by McKinney that Resolution No. 2021-093 approving Change Order No. 1 to the 2021 Tree Trimming and Removal Service Project with Robb's Tree and Stump Service, Story City, Iowa – increase of \$40,850.00 be passed and adopted.

ROLL CALL: Welch, Hartmann, Hawkins, McKinney and Miller voting aye. Public Works Director Wetzler, through Zoom, explained the details of the Change Order.

13. It was moved by Welch and seconded by McKinney that Resolution No. 2021-094 awarding contract for the Sidewalk Removal and Replacement on Prospect Street Project, Webster City, Iowa to Habhab Construction in the amount of \$1,650.00 be passed and adopted.

ROLL CALL: Hartmann, Hawkins, McKinney, Miller and Welch voting aye. Public Works Director Wetzler, through Zoom, reported to Council that the current sidewalk needs to be adjusted to be ADA compliant.

14. It was moved by Miller and seconded by Welch that request from Fire Chief for Fire Captain to attend the National Fire Academy-Principles of Inspection Course in Emmitsburg, Maryland on May 9 to May 14, 2021 be approved.

ROLL CALL: Hawkins, McKinney, Miller, Welch and Hartmann voting aye.

Items Number 15, 16, and 17 were removed from the Agenda.

### REPORTS AND RECOMMENDATIONS OF OFFICERS, BOARDS AND COMMISSIONS

It was moved by Welch and seconded by Miller that the following items (1-3) be accepted and placed on file:

- 1. The February 2021 Financial Reports including Financial Report-Treasurer, Bank Reconciliation Report, Public Funds Checking Account, Public Funds SWEEP Account, Public Funds USDA Revolving Loan Account, Receipts, and Summary of Investments;
- 2. The February 2021 Wastewater Plant Report;

3. The March 18, 2021 Park and Recreation Commission Meeting Minutes. ROLL CALL: McKinney, Miller, Welch, Hartmann and Hawkins voting aye.

### COUNCIL COMMITTEE REPORTS

None brought forth.

### OTHER REPORTS AND RECOMMENDATIONS None brought forth.

#### **OTHER ITEMS SENT TO COUNCIL**

1. Council Members were previously given the City Attorney update/report dated March 31, 2021 for review.

### **CLOSED SESSION**

1. It was moved by Miller and seconded by Hartmann that Council meet in closed session to evaluate the professional competency of an individual whose appointment, hiring performance or discharge is being considered when necessary to prevent needless and irreparable injury to that individual's reputation and that individual(s) requests a closed session as provided by Chapter 21.5 i of the Code of Iowa.

ROLL CALL: Miller, Welch, Hartmann, Hawkins and McKinney voting aye.

The Council went out of Open Session at 6:55 p.m.

The Council took a five-minute recess.

The Council went into Closed Session at 7:00 p.m.

The Council returned to Open session at 7:41 p.m.

It was moved by Miller and seconded by McKinney that Council adjourn. ROLL CALL: Welch, Hartmann, Hawkins, McKinney and Miller voting aye. The April 5, 2021 Regular City Council Meeting stood adjourned at 7:42 p.m.

John Hawkins, Mayor

Karyl K. Bonjour, City Clerk

## **RESOLUTION NO. 2021 -**

BE IT RESOLVED BY THE CITY COUNCIL OF THE CITY OF WEBSTER CITY, IOWA:

That the payroll for the 80 hour period ending April 10, 2021 and paid on April 16, 2021 aggregating the sum of \$172,161.37 herewith presented, be and the same is hereby approved.

Passed and adopted this 19th day of April, 2021.

John Hawkins, Mayor

ATTEST:

Karyl K. Bonjour, City Clerk

CITY OF W	EBSTER CITY		Pay C	ode Transaction Pay period. 3/20							Apr 13, 20	Page: f 21 03:40PM
Employee Number	Name		Total Gross Amount	Total Gross Hours	3-00 OT no pen Emp Amt	4-00 OT pension Emp Amt	5-00 DBL OT np Emp Amt	6-00 DBL OT pen Emp Amt	23-00 OTHER pen Emp Amt	24-00 OTHER np Emp Amt	85-00 NET PAY Emp Amt	86-00 DIRECT DE Emp Amt
61171	ROE, DONALD J.		1,520.00	80.00	.00	.00	.00	.00	.00	.00	.00	1.032.0
Total	BUILDING											
		1	1,520.00	80.00	.00	.00	.00	.00	.00	.00	.00	1,032.0
60722	CHELESVIG, BETH A.		3,408.80	80.00	.00				101.00			
61220	HENDERSON, LINDSAY E.		2,404.00	80.00	.00	.00. 00.	.00 .00	00.	464.00	.00	.00	2,236.4
60003	SMITH, ELIZABETH A.		2,074.40	80.00	.00	.00	.00	00. 00.	00. 00.	00. 00.	00. 00.	1,707.4 1,393.0
Total (												
		3	7,887 20	240.00	.00	.00	.00	.00	464.00	.00	00	5,336.9
30980	STRONER, BRIAN M.		2,661.60	80.00	.00	.00	.00	.00	.00	.00	.00	1,862.9
Total F	NVIRONMENTAL/SAFETY;											1,002.3
TOUL		1	2,661_60	80.00	.00	.00	.00	.00	.00	.00	.00	1,862.9
61164	BONJOUR, KARYL K.		2,199.20	80.00	.00	.00	.00	.00				
61180	GRIMSHAW, STACY M.		1,533.60	80.00	.00	.00	.00	.00	00. 00.	00. 00.	.00	1,441.9
	HAGLUND, DENISE D.		720.00	48.00	.00	.00	.00	.00	.00	.00.	.00	940.
61190	NERLAND, DEDRA R.		1,634.40	80.00	.00	.00	.00	.00.	.00	.00	.00	578.
61163	PEVESTORF, ELIZABETH J.		1,846.40	80.00	.00	.00	.00	.00	.00. 00.	.00	.00	1,127.3
30329	WOLFGRAM, DOREEN A.		3,404.00	80.00	.00	.00	.00	.00	464.00	.00	00. 00.	1,335.6 2,357.1
Total F	NANCE OFFICE:											
		6	11,337.60	448.00	.00	.00	.00	.00	464.00	.00	.00	7,780.41
	CASEY, DANA R		20.00	.00	.00	.00	.00	.00	20.00	.00	.00	17,1
	DOOLITTLE, KENDALL J		120.00	.00	.00	.00	00	:00	120.00	.00	102.13	
	ESTLUND, JEROMY J		2,721.54	120.00	.00	.00	81.24	.00	.00	243.72	.00	1,975.5
	FEICKERT, DAKOTA L		140.00	.00	.00	.00	.00	.00	140.00	.00	.00	119.3
	FERGUSON, WILLIAM M		60.00	.00	.00	.00	.00	.00	60.00	.00	55.41	
	FRAKES, JUSTIN M.		80.00	.00	.00	.00	.00	.00	80.00	.00	.00	73.8
	FRAZIER, LOGAN W.		20.00	.00	.00	.00	00	.00	20.00	.00	.00	18.4
	HANSON, STEVEN M		40.00	.00	.00	.00	.00	.00	40.00	00	.00	36.9
	HARTNETT, JORDAN T.		60.00	.00	.00	.00	.00	.00	60.00	.00	55.41	
	HAYES, BRANDON W		2,507.50	118.00	.00	.00	.00	.00	.00	.00	00	1,796.3
	HAYES, HARRISON W		140.00	.00	.00	.00	.00	.00	140.00	.00	120.32	.0
	HAYES, HUNTER W.		100.00	.00	.00	.00	.00	.00	100.00	.00	92.35	_0
	HOLST, RONALD W		100.00	.00	.00	.00	.00	.00	100.00	.00	85.94	.0
	JESSEN, PHILLIP N.		168.00	.00	.00	.00	.00	.00	168.00	.00	142.84	.0
	LEHMAN, MICHEAL L		60.00	.00	.00	.00	.00	.00	60.00	.00	.00	50.4
	MADSEN, TODD M		140.00	.00	.00	.00	.00	.00	140.00	.00	.00	119.3
			40.00	.00	.00	.00	.00	00	40.00	.00	.00	36.9
	SOWLE JR. ANDREW W		2,612.68	121.00	.00	.00	126.42	.00	.00	.00	.00	1,761.8
	STANSFIELD, CHARLES T		2 904.00	80.00	.00	.00	.00	.00	.00	.00	.00	1,919.5
	STEWART, EARLL		40.00	.00	.00	.00	.00	.00	40.00	.00	.00	36.9
	(Humma, Amanda L.		40.00	.00	.00	.00	.00	.00	40.00	.00	36.94	.00
	OLLE, PAUL A		120.00	.00	.00	.00	.00	.00	120.00	.00	102.13	.00
	VEINSCHENK, KENRIC J		100.00	.00	.00	.00	.00	.00	100.00	.00	.00	92.3
41213 V	VILLIAMS, ZACHARY W.		60.00	.00	.00	.00	.00	.00	60.00	.00	.00	51,56
486.11	VILLS, DON H.		140.00	.00	.00	.00	.00	.00	140.00	.00	119.32	.00
						100				,00	113.32	.00
41340 \	'OUNGDALE, COLE C 'EHNER, DONALD F.		60.00 140.00	.00	.00	.00	.00	.00	60.00	.00	55.41	.00

IY OF W	EBSTER CITY		Pay C	Code Transaction Pay period: 3/2		-					Apr 13, 20	Page: 2 21 03:40PM
nployee lumber	Name		Total Gross Amount	Total Gross Hours	3-00 OT no pen Emp Amt	4-00 OT pension Emp Aml	5-00 DBL OT np Emp Amt	6-00 DBL OT pen Emp Amt	23-00 OTHER pen Emp Aml	24-00 OTHER np Emp Amt	85-00 NET PAY Emp Amt	86-00 DIRECT DJ Emp Ami
Total	FIRE DEPARTMENT:		12,733.72	439.00	.00	.00	207.66	.00	1,988.00	243.72	968.20	8,234.
61235	SIMPSON, CORY L		1,836.80	80.00	.00	.00	.00	.00	.00	.00	.00	1,283.
Total	INSPECTION:		·	_								
10tai		1	1,836.80	80.00	.00	.00	.00	.00	.00	.00	.00	1,283.
31210	BARNES, DERRICK S.		2,472.96	88.00	.00	322.56	.00	.00	.00	.00	.00	1,659.
31185	CASEY, DANA R.		2,661.61	80.00	.00	.00	.00	.00	.00	.00	.00	1,800.
31190	DAYTON, BRYAN K.		2,643.20	80.00	.00	.00	.00	.00	.00	.00	.00	1,848.
30678	DICKINSON, ADAM L.		3,563.00	87.00	.00	413.39	.00	.00	.00	.00	.00	2,405
31208	HUGHES, NATHAN R.		2,152.00	80.00	.00	.00	.00	.00	.00	.00	.00	1,503.
31184	MOURTON, RUSSELL E.		2,663.20	80.00	.00	.00	.00	.00	.00	.00	.00	1,504.
31186 30918	ORTON, RYAN D. PARKHILL, MARTY E.		2,661.64	80.00	00.	.00	.00	.00	.00	.00	.00.	1,768.
31077	PETERSBURG, RYAN W.		2,900.01 2,898.41	80.00 80.00	00. 00.	00. 00.	00. 00.	00. 00.	.00	.00	.00	1,978.
							.00		.00		.00	1,660.
TOUDIL	JNE DEFARIMENT.	9	24,616.03	735.00	.00	735.95	.00	.00	.00	.00	.00	16,1 <b>28</b> .
	i											
30976	MADSEN, TODD M.		1,842.72	88.00	.00	.00	.00	.00	.00	.00	.00	1,328.3
31188	PASCHKE, RODNEY A.		1,612.80	80.00	.00.	.00	.00.	.00	.00	.00.	.00	1,154.0
Total A	METER DEPARTMENT:	2	3,455.52	168.00	.00	.00	.00	.00	.00	.00	.00	2,482.4
60421	WETZLER, KARLA J.		2,722.40	80.00	.00	.00	.00	.00	.00	.00	.00	1,972.0
Total F	LANNING/ZONING:											
		1	2,722.40	80.00	.00	.00	.00	.00	.00	.00	.00	1,972.0
40540	ARENDS, PEGGY J.		2,310.40	80.00	.00	.00	.00	.00	.00	.00	.00	1,450.0
41435	ARONSON, ALISSA A.		1,551.20	80.00	.00	.00	.00	.00	.00	.00	.00	1,126.9
41500	HOLCOMBE, IAN J.		1,378.40	80.00	.00	.00	.00	.00	.00	.00	.00	984.2
	NOWELL, TANNER J.		1,723.28	84.00	.00	.00	.00	154.48	.00	.00	.00	1,246.6
	RUSH, DEBORAH G.		1,555.20	80.00	.00	00,	.00	.00	.00	.00	.00	1,057.2
	SCHULZ, RHONDA F.		1,736.80	80.00	.00	.00	.00	.00	.00	.00	.00	1,138.9
	WINDSCHITL, JOAN E.		1,736.80	80.00	.00.	.00	.00	.00	.00	.00	.00	1,113.2
Total P	OLICE DEPARTMENT-D:	7	11,992.08	564.00	.00	.00	.00	154.48	.00	.00	.00	8,117.3
								<u> </u>		1357		-,
	BASINGER, RYAN A.		2,264.68	84.00	.00	.00	.00	.00	.00	_00	.00	1,602.4
	HOUGE, CLINTON J.		2,473.85	84.00	.00	.00	.00	.00	.00	.00	.00	1,729.3
	LEHMAN, MICHEAL L. LOWE, ANDREW T.		2,262.83 2,194.92	84.00 84.00	.00	.00	.00	.00	.00	.00	.00	1,666.6
	LUFT, ANTHONY J.		2,194.92	84.00 84.00	.00 .00	.00. 00.	.00 .00	00. 00.	00.	.00. 00	.00	1,521.0
	MCKINLEY, ERIC K.		2,604.36	84.00	.00	.00	.00	.00	.00 .00	.00 .00	00. 00.	1,554.6 1,886.2
	MORK, SHILOH B.		3,080.80	80.00	.00	.00	.00	.00	.00.	.00	.00	2,053.4
41471	MOURLAM, DALTON G.		2,192.43	86.00	75.27	.00	.00	.00	.00	.00	.00	1,550.9
	PRITCHARD, BRANDON D.		2,455.32	84.00	.00	.00	.00	.00	.00	.00	.00	1,729.8
	RICHARDSON, COLT A.		2,121.06	84.00	.00	.00	.00	.00	.00	.00	.00	1,558.8
41426	ROSE, DYLAN M.		2,318.68	84.00	.00	.00	.00	.00	.00	.00	.00	1,608.7
41450												

ITY OF W			Pay C	Code Transaction Pay period: 3/20							Apr 13, 20	Page: 3 21 03:40PM
imployee Number	Name		Total Gross Amount	Total Gross Hours	3-00 OT no pen Emp Amt	4-00 OT pension Emp Amt	5-00 DBL OT np Emp Amt	6-00 DBL OT pen Emp Aml	23-00 OTHER pen Emp Amt	24-00 OTHER np Emp Amt	85-00 NET PAY Emp Amt	86-00 DIRECT DE Emp Amt
41495	WATKINS, MARK D.		2,318.40	84.00	.00	.00	.00	.00	.00	.00	.00	1,706,1
Total	POLICE DEPARTMENT-O:											
		13	30,595.41	1,090.00	75.27	.00	.00	.00	.00	.00	.00	21,471.7
50891	BAUER, LANNY R.		2,333.60	80.00	.00	.00	.00	.00	.00	.00	.00	1,591.6
70980	HARMS, BRIAN K.		1,608.00	80.00	.00	.00	.00	.00	.00	.00	.00	1,188.4
70975	LESHER, BREANNE M.		2,080.80	80,00	.00	.00	.00	.00	.00	.00	.00	1,368.5
Total I	PUBLIC GROUNDS:											
		3	6,022.40	240.00	.00	.00	.00	.00	.00	.00	.00	4,148.6
61200	ALCAZAR, MATTHEW D.		2,000.00	80.00	.00	.00	.00	.00	.00			4.440.0
61068	HISLER, KATHY J.		749.70	49.00	.00	.00	.00.	.00.	.00.	00. 00.	.00	1,146.8
20025	WETZLER, KENNETH L.		3,801.60	80.00	.00	.00	.00	.00	464.00	-00. -00.	00. 00.	551.7 2,321.5
Total F	PUBLIC WORKS:		9. 9.1									
		3	6,551.30	209.00	.00	.00	.00	.00	464.00	.00	.00	4,020.1
81653	BINDER, MEREDITH K.		216.00	24.00	.00	.00	.00	.00			101.07	
81669	DRAEGER, MAKAYLEE M.		54.00	6.00	.00	.00	.00	.00	00. 00.	.00	191.07	). 2014
70100	FLAWS, LARRY J.		2,471.20	80.00	.00	.00	.00	.00	.00	.00. .00	00. 00.	49.0 1,659.9
81708	GALLENTINE, ABIGAIL M.		87.50	10.00	.00	.00	.00	.00	.00	.00	80.80	1,009.1
81702	GAMBLE, ALYSSA P.		70.00	8.00	.00	.00	.00	.00	.00	.00	64.64	
70107	GLASCOCK, MARK A.		1,717.60	80.00	.00	.00	.00	.00	.00	.00	.00	1,123.1
81698	HEGGEBO, KAYLA A.		17.50	2.00	.00	.00	.00	.00	.00	.00	16.16	.(
81690	HURT, TIM E.		96.00	8.00	.00	.00	.00	.00	.00	.00	.00	88.6
81651	LINDSTROM, SARAH J.		55.50	6.00	.00	.00	_00	.00	.00	.00	51.26	
81594	MCBURNEY, SONYA L.		728.00	56.00	.00	.00	.00	.00	.00	.00	.00	551.5
	MCKEE, BRONWYN E.		34.00	4.00	.00	.00	.00	.00	.00	.00	.00	31.4
	NELSEN, DENISE L.		754.29	51.00	.00	.00	.00	.00	.00	.00	.00	602.3
	PRUISMANN, LINDA A.		835.28	53.00	.00	.00	.00	.00	.00	.00	.00	626.8
	SEISER, DAWSON K. SPELLMEYER, WILLIAM C.		171.00	20.00	.00	.00	.00	.00	.00	.00	.00	154.0
	WHITEHILL, AUDRIANA G.		237.19	17.25	.00	.00	.00	.00	.00	.00	177.12	.0
	WHITMORE, MAX F.		194.25 105.00	21.00	.00	.00	.00	.00	.00	.00	175.16	.0
	WILLSON, JACOB B.		37.00	12.00 4.00	00. 00.	00. 00.	00. 00.	-00. 00.	00. 00.	.00. .00	96.97 .00	.0 34.1
Total R	ECREATION:								·			
		18	7,881.31	462.25	.00	.00	.00	.00	.00	.00	853.18	4,921.88
51187	BAHRENFUSS, BRANDON D.		2,691.95	81.00	.00	49.55	.00	.00	.00	.00	.00	1,856.59
	MACRUNNEL, MATTHEW A.		1,805.24	81.00	.00	33.23	.00	.00	.00	.00	.00	1,000.0
51200	MCKIBBAN, JACOB D.		1,768.81	80.00	.00	.00	.00	.00	.00	.00	.00	1,250.0
31195	PETERSON, RICK E.		1,781.60	80.00	.00	.00	.00	.00	.00	.00	.00	1,231.4
51190	RATCLIFF, BRETT D		1,940.00	80.00	.00	.00	.00	.00	.00	.00	.00	1,282.8
	RODEN, JACOB J.		1,853.40	82.50	.00	82.99	.00	.00	.00	.00	.00	1,241.10
	WILLIAMS, ZACHARY W.		2,124.00	80.00	.00	.00	.00	.00	.00	.00	.00	1,425.56
	YOUNGDALE, COLE C.		1,652.68	64.00	.00	.00	.00	.00	.00	.00	.00	1,168.30
51124	ZIEGENBEIN, TIMOTHY L.		10,258.95	16.00			.00	.00	813.74	8,999.77	.00.	6,893.35
Total \$1	IREET DEPARTMENT											
-		9	25,876.63	644.50	.00	165.77	.00.	.00	813.74	8,999.77	.00.	17,650.76
	DINGMAN, CHAD M.		2,146.40	80.00	.00	.00	.00	.00	.00	.00	.00	1,595.55
30977	JACKSON, JEFFREY S.		2,107.60	88.00	.00	.00	.00	.00	.00	.00	.00	1,449.21

ITY OF W			Pay Code Transaction Report - Council Report Pay period: 3/28/2021 - 4/10/2021								Page: 4 Apr 13, 2021 03:40PM	
mployee Number	Name		Total Gross Amount	Total Gross Hours	3-00 OT no pen Emp Amt	4-00 OT pension Emp Amt	5-00 DBL OT np Emp Amt	6-00 DBL OT pen Emp Amt	23-00 OTHER pen Emp Amt	24-00 OTHER np Emp Amt	85-00 NET PAY Emp Amt	86-00 DIRECT DE Emp Amt
31179	WEST, JOHN A.		1,911.20	80.00	.00	.00	.00	.00	.00	.00	.00	1,368.6
Total V	NASTEWATER.											
	<u> </u>	3	6,165.20	248.00	.00	.00	.00	.00.	.00	.00	.00	4,413.3
31189	CHAMBERS, TODD A.		2,485.12	88.00	.00	.00	.00	.00	.00	.00	.00	1,635.9
31191	DANIELSON, TIMOTHY E.		3,216.25	82.00	.00	116.25	.00	.00	.00	.00	.00	2,206.2
31215	KNOWLES, NICHOLAS A.		2,604.80	88.00	.00	.00	.00	.00	.00	.00	.00	1,743.4
Total V	VATER PLANT											
		3	8,306.17	258.00	.00	116.25	.00	.00	.00	.00	.00	5,585.5
Grand	Totals.											
		110	172,161.37	6,065.75	75.27	1,017.97	207.66	154.48	4,193.74	9,243.49	1,821.38	116,442.7

# **RESOLUTION NO. 2021 -**

BE IT RESOLVED BY THE CITY COUNCIL OF THE CITY OF WEBSTER CITY, IOWA:

That we, the City Council of the City of Webster City, Iowa, having examined bills aggregating the sum of \$1,038,474.76 presented herewith, hereby approve said bills, and the City Clerk is hereby authorized to issue warrants in payment of the same.

Passed and adopted this 19th day of April, 2021.

John Hawkins, Mayor

ATTEST:

Karyl K. Bonjour, City Clerk

	WEBSTER	CITY		Invoice Register Input Dates: 4/6/20					Page: Apr 14, 2021 02:12PM
	Invoice	Seq	Туре	Description	Invoice Date	Total Cost	Period	GL Account	
55 COMN	UNICATIO	NS (	6240)						
IN	V-010640	2	Invoice	NETWORK SWITCH (SWEAZEY SUBSTATION	10/29/2020	2,637.00-	10/21	601-23-51-5566-318	
IN	V-010640	3	Invoice	NETWORK SWITCH (SWEAZEY SUBSTATION	10/29/2020	2,637.00	10/21	601-23-51-5566-871	
Tota	al INV-0106	40:				.00			
Tota	al i\$5 COM	NUN	CATIONS (	3240):		.00			
Tota	al 03/10/202	1:				.00			

FV	VEBSTER	cr	ΓY				Register - Webster City tes: 4/6/2021 - 4/19/2021				Page: 2 Apr 14, 2021 02:12PM
In	nvoice	S	ed.	Туре		Description	Invoice Date	Total Cost	Period	GL Account	
AAF	RS (5165)										
6	62693465		2	Invoice	CABLE TIES		03/09/2021	6,58-	10/21	601-23-51-5566-318	
6	62693465		3	Invoice	CABLE TIES		03/09/2021	6.58	10/21	601-23-51-5566-871	
ola	I 6269346	5:						.00			
ota	BOMGA	ARS	6 (5	165):				.00			
otal	1 03/15/20	21:						.00			

CITY OF WEBSTER CITY	Invoice Register					Page: Apr 14, 2021 02:12PM
Invoice Seq Type	Description	Invoice Date	Total Cost	Period	GL Account	_
ARTHUR J. GALLAGHER RISK (6051) 3815341 1 Invoice AIRPORT LIA	BILITY INSURANCE	04/13/2021	2,105.00	10/21	205-23-45-5372-217	
Total 3815341;			2,105.00			
Total ARTHUR J. GALLAGHER RISK (6051);			2,105.00			
CROUSE BOTHERS MASONRY & (7146)						
041321 1 Invoice KY TUCKPOIN	ITING PROJECT/INITIAL PYMT	04/13/2021	5,000.00	10/21	100-22-42-5210-880	
Total 041321			5,000.00			
Total CROUSE BOTHERS MASONRY & (7146);			5,000.00			
Total 04/13/2021:			7,105.00			

ITY OF WEBSTE	RCITY		-	ster - Webster City /8/2021 - 4/19/2021				Page Apr 14, 2021 02:12PM
Invoice	Seq	Туре	Description	Invoice Date	Total Cost	Period	GL Account	
IORTH IOWA MU		ELECTRIC	; (705)					
041321	1	Invoice	PURCHASED POWER - MARCH 2021	04/13/2021	579,881.19	10/21	601-23-50-5555-233	
Total 041321	:				579,881.19			
Total NORTH	IOWA	MUNICIPAL	ELECTRIC (705):		579,881.19			
Total 04/14/2	021:				579,881.19			

CITY	OF WEBSTER	CITY		Invoice Register Input Dates: 4/6/20					Page: Apr 14, 2021 02;12PM
	Invoice	Seq	Туре	Description	Invoice Date	Total Cost	Period	GL Account	
ACCR	REDITED SECU 21032602		(6735) Invoice	TASER/BATTERY/CARTRIDGES	03/21/2021	1,179.89	10/21	100-21-21-5110-312	
	Total 21032603	2:				1,179.89			
	Total ACCRED	ITED	SECURITY	(6735):		1,179.89			
ADAM	AS, MICHAEL ( 1937230811		Invo ce	CUSTOMER DEPOSIT REFUND	04/02/2021	12 43	10/21	601-21011	
	Total 19372308				GHOLILOL I	12.43	10121	00121011	
	Total ADAMS,		AFL (7267)			12.43	-		
	DLD MOTOR SU				-	12.43			
	26NV048296		Invoice	BRAKE PADS & ROTORS FOR 2017 CHEV TA	04/05/2021	244.36	10/21	204-23-30-5310-314	
	Total 26NV048	296:				244.36			
	26NV048429 26NV048429		Invoice Invoice	WIPER BLADES - METER TK11 WIPER BLADES - METER TK11	04/06/2021 04/06/2021		10/21 10/21	601-23-80-5935-314 602-23-80-5935-314	
	Total 26NV048	429				22.90			
-	Total ARNOLD	мот	OR SUPPLY	Y (68)		267.26			
<b>8 &amp; B</b> (	REPAIR (83)								
	040621 040621		Invoice Invoice	LED LIGHTING REBATE CB LED LIGHTING REBATE	04/06/2021 04/06/2021	31,70 31,70	10/21 10/21	601-23-36-5930-979 601-23-53-5930-979	
Т	Total 040621:					63.40			
т	Total B & B RE	PAIR	(83)			63.40			
	K HILLS ENER								
	6506969580		Invoice	GAS UTILITY/WATER PLANT	04/08/2021	216.83	10/21	602-23-61-5642-234	
T	Total 65069695	80 04	/08/21:		-	216.83			
T	Total BLACK H	ILLS E	ENERGY (3	466):		216.83			
BOLTO	DN & MENK IN 0266534 0266534 0266534	1 2	6) Invoice Invoice Invoice	ENG SVC - DAYBREAK FOODS WASTEWATE ENG SVC - DAYBREAK FOODS WASTEWATE ENG SVC - METALS DISCHARGE LIMITS ISS	03/31/2021 03/31/2021 03/31/2021	4,537.50 4,537.50 1,375.00	10/21	100-23-36-5393-212 601-23-36-5393-212 603-23-70-5923-212	
r	Total 0266534:					10.450.00			
	0266535	1	Invo ce	PROFESS SVS - WW Treatment Facility IMPR	03/31/2021	4.485.10	10/21	603-23-70-5652-860	
т	Total 0266535				-	4,485.10			
Т	Total BOLTON	& MEI	NK INC. (10	6):		14,935.10			
30MG/	AARS (5165)				÷				
	62698758	1	Invoice	4 GAS CANS & ROUNDUP SPRAYER	03/25/2021	138.95	10/21	100-22-42-5210-311	

Y OF WEBSTER	CITY	·	Invoice Registe Input Dates: 4/6/3					Page Apr 14, 2021 02:12P
Invoice	Seq	Туре	Description	Invoice Date	Total Cost	Period	GL Account	
Total 6269875	8:			-	138.95			
62699243	1	Invoice	GAS CAN & BAR+CHAIN OIL	03/26/2021	77.95	- 10/21	601-23-52-5935-315	
Total 6269924	3:				77.95			
62701453	1	Invoice	BULK SHADE/SUN SEED	04/01/2021	358.50	10/21	100-22-42-5210-318	
Total 6270145	3;				358.50			
62701660	1	Invoice	MAILBOX	04/02/2021	27.99	10/21	602-23-61-5642-318	
Total 6270166	D:				27.99			
62702655	1	Invoice	ALKALINE BATTERIES - LOCATOR	04/05/2021	14.99	10/21	204-23-30-5310-318	
Total 62702655	5:				14.99			
62702848	1	Invoice	RECIP BLADES	04/05/2021	16.09	10/21	602-23-61-5642-311	
Total 62702848	8:			_	16.09			
62702874	1	Invoice	ADJ NOZZLE & WEAHTERFLEX HOSE	04/05/2021	31_98	10/21	602-23-61-5642-318	
Total 62702874	l:				31,98			
62703136	1	Invoice	2 GAUGES / JET FUEL FILTER	04/06/2021	37,98	10/21	601-23-51-5566-318	
Total 62703136	i:			_	37,98			
62703222	1	Invoice	SUN/SHADE GRASS SEED	04/06/2021	12 99	10/21	601-23-52-5588-318	
Total 62703222				_	12.99			
62703350	1	Invoice	DEWALT CHAINSAW	04/06/2021	134 99	10/21	100-22-42-5233-311	
Total 62703350	:			-	134.99			
62703560	1	Invoice	BAR OIL/ROUND-UP/CARTRIDGE FILTER	04/07/2021	52.97	10/21	100-22-42-5233-318	
Total 62703560	6			_	52.97			
Total BOMGAA	RS (5	165):		_	905.38			
WN SUPPLY CO 109374		NY, INC. (12 Invoice	22) 2 = 8" CLAY TO PLASTIC FERCO	04/06/2021	76.00	10/21	204-23-30-5330-318	
Total 109374					76.00			
Total BROWN S	SUPP	LY COMPA	NY, INC. (122):		76.00			
DING FAMILIES 2103		!) Invoice	CHILDCARE WORKER BONUS CONTRIBUT	03/03/2021	25,000.00	10/21	601-23-36-5930-213	
Total 2103:				_	25,000.00			

CITY OF WEBSTER	CITY			ter - Webster City 5/2021 - 4/19/2021				Page: Apr 14, 2021 02:12F
Invoice	Seq	Туре	Description	Invoice Date	Total Cost	Period	GL Account	
Total BUILDIN	g Fan	AILIES (7272	2):		25,000.00			
APITAL SANITARY	SUP	PLY (6096)				-		
C321546A		Invoice	ULTRA CLEAN	03/31/2021	17 15	10/21	100-24-36-5480-318	
C321546A		Invoice	ULTRA CLEAN	03/31/2021	12.25	_	601-23-36-5480-318	
C321546A		Invoice	ULTRA CLEAN	03/31/2021	9.80		602-23-36-5480-318	
C321546A		Invoice	ULTRA CLEAN	03/31/2021	9.80	10/21	603-23-36-5480-318	
Total C321546/	A:				49.00			
C321896A	1	Invoice	ULTRA CLEAN	03/31/2021	49.00	10/21	100-22-42-5233-318	
Total C321896/	A:				49.00			
C323006		Invoice	GLOVES/TOWELS	02/17/2021		10/21	100-24-36-5480-318	
C323006		Invoice	GLOVES/TOWELS	02/17/2021		10/21	601-23-36-5480-318	
C323006		Invoice	GLOVES/TOWELS	02/17/2021		10/21	602-23-36-5480-318	
C323006	4	Invoice	GLOVES/TOWELS	02/17/2021	18.30	10/21	603-23-36-5480-318	
Total C323006:					91.49			
C3246348	1	Invoice	AZURE FOAM	04/07/2021	118.63	10/21	204-23-30-5310-318	
Total C3246346	3:				118.63			
C324878	1	invoice	GRITTYFOAM	03/24/2021	64.54	10/21	204-23-30-5310-318	
Total C324878:					64.54			
C325501	1	Invoice	MISC OPERATING SUPPLIES	- 03/31/2021	281.72	10/21	100-22-42-5233-318	
Total C325501:				-	281.72			
C325833		Invoice	NITRILE GLOVES/FOAM SOAP/MISC	04/07/2021	63.50		100-24-36-5480-318	
C325833		Invoice	NITRILE GLOVES/FOAM SOAP/MISC	04/07/2021	45.40	10/21	601-23-36-5480-318	
C325833		Invoice	NITRILE GLOVES/FOAM SOAP/MISC	04/07/2021	36.30	10/21	602-23-36-5480-318	
C325833	4	Invoice	NITRILE GLOVES/FOAM SOAP/MISC	04/07/2021	36.30	10/21	603-23-36-5480-318	
Total C325833:					181.50			
Total CAP TAL	SANIT	ARY SUPP	LY (6096):		835.88			
RD SERVICES (14	0}							
0000 04/01/2	1	Invoice	FUEL CLOUD SUBSCRIPTION	04/01/2021	.18	10/21	100-21-18-5190-315	
0000 04/01/2	2	nvoice	FUEL CLOUD SUBSCRIPTION	04/01/2021	1.02	10/21	100-21-22-5140-315	
0000 04/01/2	3	Invoice	FUEL CLOUD SUBSCRIPTION	04/01/2021	13.19		100-24-14-5435-315	
0000 04/01/2	4	Invoice	FUEL CLOUD SUBSCRIPTION	04/01/2021	17.49	10/21	601-23-52-5935-315	
0000 04/01/2	5	Invoice	FUEL CLOUD SUBSCRIPTION	04/01/2021	1.04	10/21	601-23-80-5935-315	
0000 04/01/2	6	Invoice	FUEL CLOUD SUBSCRIPTION	04/01/2021	1.04	10/21	602-23-80-5935-315	
0000 04/01/2	7	Invoice	FUEL CLOUD SUBSCRIPTION	04/01/2021	22.29	10/21	100-21-21-5110-315	
0000 04/01/2	8	Invoice	FUEL CLOUD SUBSCRIPTION	04/01/2021	.58	10/21	100-22-42-5210-315	
0000 04/01/2	9	Invoice	FUEL CLOUD SUBSCRIPTION	04/01/2021	.58	10/21	100-23-42-5371-315	
0000 04/01/2	10	Invoice	FUEL CLOUD SUBSCRIPTION	04/01/2021	22.25		204-23-30-5310-315	
0000 04/01/2	11	Invoice	FUEL CLOUD SUBSCRIPTION	04/01/2021			603-23-70-5935-315	
0000 04/01/2	12	Invoice	FUEL CLOUD SUBSCRIPTION	04/01/2021	4.05		602-23-61-5935-315	
0000 04/01/2	13	nvoice	POSTAGE EXPENSE	04/01/2021	5.89		601-23-52-5921-221	
0000 04/01/2		nvoice	REPLACE BROKEN WINDOW/TRK 2 LINE	04/01/2021			601-23-52-5935-227	
0000 04/01/2		nvoice	VOLTAGE JUMPER KIT	04/01/2021	98,48			

.

CITY OF WEBSTER CITY

Invoice Register - Webster City Input Dates: 4/6/2021 - 4/19/2021 Page: 8 Apr 14, 2021 02:12PM

Invoice	Seq	Туре	Description	Invoice Date	Total Cost	Period	GL Account
0000 04/01/2	16	Invoice	SERIAL CABLE	04/01/2021	72.01	10/21	601-23-51-5566-318
0000 04/01/2	17	Invoice	MEAL/TRAINING	04/01/2021	9.74	10/21	603-23-70-5926-231
Total 0000 04/	01/21:				930.50		
0001 04/01/2		Invoice		0.4/04/20204		10.01	400 04 04 5440 04
0001 04/01/2	1	Invoice	TRUCK DECAL WRAP SUBSCRIPTION DUES	04/01/2021 04/01/2021	800.00 150.00	10/21 10/21	100-21-21-5110-314
0001 04/01/2	3	Invoice	MISC OPERATING SUPPPLIES	04/01/2021	67.01	10/21	100-21-21-5110-21
Total 0001 04/	01/24-				_		
10101000104/	01/21.				1,017.01		
0002 04/01/2	1	Invoice	INDOOR POOL LICENSE	04/01/2021	35.00	10/21	100-22-42-5233-215
0002 04/01/2	2	Invoice	OUTDOOR SWIMMING POOL LICENSE	04/01/2021	35.00	10/21	100-22-42-5242-215
0002 04/01/2	3	Invoice	WRISTBANDS FOR OUTDOOR POOL	04/01/2021	193.59	10/21	100-22-42-5242-318
0002 04/01/2	4	Invoice	LANTERNS FOR CABINS/WILSON BREWER	04/01/2021	439.52	10/21	534-23-42-5221-318
Total 0002 04/	01 <b>/21</b> :				703.11		
0003 04/01/2	1	Invoice	POSTAGE EXPENSE	04/01/2021	1.71	10/21	100-24-16-5420-399
0003 04/01/2	2	Invoice	POSTAGE EXPENSE	04/01/2021	6.27	10/21	601-24-16-5930-399
0003 04/01/2	3	Invoice	POSTAGE EXPENSE	04/01/2021	1.71	10/21	602-24-16-5930-399
0003 04/01/2	4	Invoice	POSTAGE EXPENSE	04/01/2021	1.71	10/21	603-24-16-5921-399
0003 04/01/2	5	Invoice	CARBONITE SUBSCRIPTION	04/01/2021	1,291.42	10/21	100-24-16-5420-215
0003 04/01/2	6	Invoice	CARBONITE SUBSCRIPTION	04/01/2021	4,735.20	10/21	601-24-16-5930-215
0003 04/01/2	7	Invoice	CARBONITE SUBSCRIPTION	04/01/2021	1,291,42	10/21	602-24-16-5930-215
0003 04/01/2	8	Invoice	CARBONITE SUBSCRIPTION	04/01/2021	1,291.42	10/21	603-24-16-5930-215
0003 04/01/2	9	Invoice	RECYCLE ALKALINE BATTERIES	04/01/2021	9.30	10/21	100-24-16-5420-318
0003 04/01/2	10	Invoice	RECYCLE ALKALINE BATTERIES	04/01/2021	34.10	10/21	601-24-16-5930-318
0003 04/01/2	11	Invoice	RECYCLE ALKALINE BATTERIES	04/01/2021	9.30	10/21	602-24-16-5930-318
0003 04/01/2	12	Invoice	RECYCLE ALKALINE BATTERIES	04/01/2021	9.30	10/21	603-24-16-5930-318
Total 0003 04/	01/21				8,682.86		
0004 04/01/2	1	Invoice	CM SEARCH SUPPLIES	04/01/2021	9.69	10/21	100-24-11-5410-318
0004 04/01/2	2	Invoice	CM SEARCH SUPPLIES	04/01/2021	26.64	10/21	601-24-11-5410-318
0004 04/01/2	-	Invoice	CM SEARCH SUPPLIES	04/01/2021	6.05	10/21	602-24-11-5410-318
0004 04/01/2	4	Invoice	CM SEARCH SUPPLIES	04/01/2021	6.05	10/21	603-24-11-5410-318
0004 04/01/2	5	Invoice	LUNCH/CM PROCESS	04/01/2021	22.15	10/21	100-24-11-5410-318
0004 04/01/2	6	Invoice	LUNCH/CM PROCESS	04/01/2021	60.92	10/21	601-24-11-5410-318
0004 04/01/2	7	Invoice	LUNCH/CM PROCESS	04/01/2021	13.85	10/21	602-24-11-5410-318
0004 04/01/2	8	Invoice	LUNCH/CM PROCESS	04/01/2021	13.84	10/21	603-24-11-5410-318
0004 04/01/2		Invoice	ZOOM SUBSCRIPTION	04/01/2021	64.16	10/21	100-24-11-5410-299
0004 04/01/2	10	Invoice	ZOOM SUBSCRIPTION	04/01/2021	176.43		601-24-11-5410-299
0004 04/01/2		Invoice	ZOOM SUBSCRIPTION	04/01/2021	40.10		602-24-11-5410-299
0004 04/01/2		Invoice	ZOOM SUBSCRIPTION	04/01/2021	40.10		603-24-11-5410-299
Total 0004 04/0	01/21:				479.98		
0005 04/01/2	1	Invoice	TABLET HOLDER/MOUNTS GIS	- 04/01/2021	55.67	10/21	100-41-31-5420-515
0005 04/01/2		Invoice	TABLET HOLDER/MOUNTS-GIS	04/01/2021	55.68		601-41-31-5420-515
0005 04/01/2		Invoice	TABLET HOLDER/MOUNTS-GIS	04/01/2021	55.67		602-41-31-5420-515
0005 04/01/2		Invoice	TABLET HOLDER/MOUNTS GIS	04/01/2021	55.67		603-41-31-5420-515
Total 0005 04/0	01/21;				222.69		
0008 04/01/2	1	Invoice	CURTAINS MADE FOR STREET SWEEPER	- 04/01/2021	107 10	10/21	100-23-30 5350 344
000 04/01/2		1140108	SORTAINS MADE FOR STREET SWEEPER	04/01/2021	197.10	10/21	100-23-30-5350-314

	WEBSTER		-	Invoice Register	-				Page: Apr 14, 2021 02:12Pl
	Invoice	Seq	Туре	Description	Invoice Date	Total Cost	Period	GL Account	
									_
Tota	al 0008 04/	01/21:				197.10			
018	9 04/01/2	1	Invoice	NOTARY RENEWAL	0.1010001				
	9 04/01/2		Invoice	NOTARY RENEWAL STAMP	04/01/2021	30.00		100-23-42-5371-215	
	9 04/01/2		Invoice	TABLES/SINK-W TWIN SHELTER	04/01/2021	36.65		100-23-42-5371-215	
	9 04/01/2	4	Invoice	DOOR KNOB/KYP	04/01/2021 04/01/2021	1,347.41	10/21 10/21	100-22-42-5210-880 100-22-42-5210-310	
Tota	al 0189 04/	04/04-					10/21	100-22-42-3210-310	
1012	ai 0 109 04/	01/21.			-	1,426.06			
020	5 04/01/2	1	Invoice	MISC OPERATING SUPPLIES	04/01/2021	25.59	10/21	100-21-21-5110-318	
020	5 04/01/2	2	Invoice	AMMO FOR TRAINING	04/01/2021	284.10	10/21	100-21-21-5110-231	
020	5 04/01/2	3	Invoice	UNIFORM AND SAFETY EQUIPMENT	04/01/2021	80.42	10/21	100-21-21-5110-312	
0205	5 04/01/2	4	Invoice	ON-STAR/IMPALA	04/01/2021	21.39	10/21	100-21-21-5110-227	
0205	5 04/01/2	5	Invoice	OFFICE SUPPLIES	04/01/2021	58.40	10/21	100-21-21-5110-316	
Tota	al 0205 04/0	01/21:				469.90			
						+03.50			
	1 04/01/2		Invoice	LEATHER SHIELDS	04/01/2021	101.99	10/21	100-21-22-5140-312	
	04/01/2	_	Invoice	UNIFORM FOR CADET	04/01/2021	36.79	1 <b>0/21</b>	100-21-22-5140-312	
	04/01/2	3	Invoice	CHARGER FOR RADIO	04/01/2021	38.89	10/21	100-21-22-5140-227	
	04/01/2	4	Invoice	TRAINING ROOM ELECTRONIC CONNECTO	04/01/2021	48.80	10/21	100-21-22-5140-226	
0221	04/01/2	5	Invoice	FIRE CADET UNIFORM	04/01/2021	22.89	10/21	100-21-22-5140-312	
0221	04/01/2	6	Invoice	HATS/EMBROIDERY FOR RELIEF ON-CALL	04/01/2021	104.00	10/21	100-21-22-5140-312	
Tota	i 0221 04/0	1/21:			_	353.36			
Tota	I CARD SE	RVIC	ES (140):			14,482.57			
MSTON		ETE M	ATERIALS	, LLC (6320)					
	2315289		Invoice	CONCRETE - STORM SEWER WORK / WATE	03/26/2021	226 00	10/21	204-23-30-5330-318	
Tota	C2315289	):				226.00			
Total	CEMSTO		NCRETE N	/ATERIALS, LLC (6320):		226.00			
NTRAI		IG SU	PPLY (1298	8)	-				
	0089000		Invoice	FORMED ANGLE OF STEAL - STORM	03/25/2021	93.60	10/21	204-23-30-5330-318	
Total	10089000					93.60			
Total	CENTRAL	. IOWA	A BLDG SU	PPLY (1298):		93.60			
					-				
			ORE (7129)						
	96150M 96150M		nvoice nvoice	Repair parts for Land Pride aerator and Land P Repair parts for Land Pride aerator and Land P	03/30/2021 03/30/2021			100-22-42-5210-314 100-23-42-5371-314	
Total	96150M;				-	271.15			
		10141	EADVOT	OBE (7100)	-				
rotal	GENTRAL	IUWA	PARM SI	ORE (7129):	-	271.15			
	LINK (4614	-							
E65-4	1065 04/	1 h	nvoice	ALARM CIRCUIT LINE	04/01/2021	148.00	10/21	100-21-22-5140-230	
Watal	E65-4065 (	04/01/2	21:			148.00			
Total									

CITY OF WE	EBSTER	CITY		Invoice Register - Input Dates: 4/6/20					Page Apr 14, 2021 02 12P
Inv	/oice	Seq	Туре	Description	Invoice Date	Total Cost	Period	GL Account	
COBO LOPE 1214	EZ, MAN 180704		L (7268) Invoice	CUSTOMER DEPOSIT REFUND	03/30/2021	133.81	10/21	601-21011	
Total 1	1214180	704:				133.81			
Total (	COBO L	OPEZ	, MANWEL	L (7268)		133.81			
OUNSEL C	DEFICE		CUMENT (3	1995)					
	539511		Invoice	LEASE AGREEMENT & COPY CHARGE-STRE	04/02/2021	40.45	10/21	204-23-30-5310-225	
Total 3	34AR539	511:				40.45			
Total C	COUNSE	LOF	FICE & DOO	CUMENT (3995).		40.45			
TS LANGU		NK (6:	323)						
1	185428 185428	1	Invoice Invoice	TELE LANGUAGE TRANSLATION/PD TELE LANGUAGE TRANSLATION/UTILITIES	04/01/2021 04/01/2021		10/21 10/21	100-21-21-5110-225 601-23-80-5930-299	
Total 1	185428:					97.10			
Total C	CTS LAN	IGUA	GE LINK (63	323):		97.10			
					-				
ULLIGAN F	032021		(207) Invoice	AIRPORT-SOFT WATER SERVICE	03/20/2021	153.84	10/21	205-23-45-5372-299	
Total 0	<b>320</b> 21:					153.84			
Total C	CULLIGA	N FO	RT DODGE	(207):		153.84			
AILY FREE	MAN JO	URN	AL, INC. (21	(1)					
	6896		Invoice	LEGAL PUBL 4/1/21 = 2020 SEWER REHAB &	04/01/2021 -	48.29	10/21	603-23-71-5673-860	
Total 6	896:					48.29			
	6906	1	Invoice	SPECIAL MTG/CM 03/13/2021	03/26/2021	32.70	10/21	100-24-14-5435-210	
Total 69	906:					32.70			
	6910	1	Invoice	CM 03/15/2021	03/29/2021	296.97	10/21	100-24-14-5435-210	
Total 69	910:				-	296.97			
	6935	1	Invoice	NOTICE/ZONING BD OF ADJ	04/05/2021	35.71	10/21	100-21-18-5190-210	
Total 69	935:				-	35.71			
	6936	1	Invoice	SPECIAL MTG/CM 03/25/21	04/05/2021	30.18	10/21	100-24-14-5435-210	
Total 69	936:					30.18			
Total D/	AILY FR	EEMA	N JOURNA	AL, INC. (211):		443.85			
ELL MARKE		P. (23	21)						
1047450			Invoice	OFFICE SMALL BUSINESS/FIRE DEPT	03/23/2021	150.35	10/21	100-24-16-5420-317	
1047450			Invoice	OFFICE SMALL BUSINESS/FIRE DEPT	03/23/2021			601-24-16-5921-317	
1047450	0599	3	Invoice	OFFICE SMALL BUSINESS/FIRE DEPT	03/23/2021			602-24-16-5921-317	
1047450	0599	4	Invoice	OFFICE SMALL BUSINESS/FIRE DEPT	03/23/2021	150.35		603-24-16-5921-317	

				ster - Webster City //6/2021 - 4/19/2021				Page: Apr 14, 2021 02:12P
Invoice	Seq	Туре	Description	Invoice Date	Total Cost	Period	GL Account	
Total 1047450	)5999				1,002.34			
1047747004	1	Invoice	OFFICE SMALL BURINESSA INF DEDT	0.4/00/0000				
1047747004		Invoice	OFFICE SMALL BUSINESS/LINE DEPT OFFICE SMALL BUSINESS/LINE DEPT	04/02/2021 04/02/2021	169.41 621.15		100-24-16-5420-317 601-24-16-5921-317	
1047747004	3	Invoice	OFFICE SMALL BUSINESS/LINE DEPT	04/02/2021		10/21	602-24-16-5921-317	
1047747004	4	Invoice	OFFICE SMALL BUSINESS/LINE DEPT	04/02/2021	169.41	10/21	603-24-16-5921-317	
Total 1047747	004				1,129.38			
Total DELL M	ARKET	FING L.P. (2	21):		2.131.72			
OC'S STOP, INC.	(238)							
04017976	1	Invoice	GAS FOR EQUIPMENT	03/26/2021	20.99	10/21	601-23-52-5935-315	
Total 0401797	6:				20.99			
04018044	1	Invoice	FUEL PUMPS DOWN/GASOLINE	04/05/2021	54.95	10/21	100-21-21-5110-315	
Total 0401804	4				54,95			
04018045	1	Invoice	FUEL PUMPS DOWN/GASOLINE	04/05/2021	16.75	10/21	100-21-21-5110-315	
Total 0401804	5;				16 75			
04018046	1	Invoice	FUEL TK1 (City pump down)	04/05/2021	79.89	10/21	601-23-52-5935-315	
Total 0401804	6				79.89			
Total DOC'S S	TOP, I	NC (238)		_	172.58			
DOLITTLE OIL CO		-	))					
4777		Invoice	DIESEL FOR GENERATOR	04/02/2021	138.70	10/21	100-24-36-5480-318	
4777 4777		Invoice Invoice	DIESEL FOR GENERATOR	04/02/2021	99.07		601-23-36-5480-318	
4777		Invoice	DIESEL FOR GENERATOR DIESEL FOR GENERATOR	04/02/2021 04/02/2021	79.25 79.25		602-23-36-5480-318 603-23-36-5480-318	
Total 4777:					396.27	10/21	003-23-30-3480-318	
Total DOOLITT	LE OIL	COMPAN	( INC. (243):	-	396.27			
					080.21			
ECTRONIC ENGI 552003144-2		NG-D M (26 Invoice	0) 9 LEATHER CASES FOR NEW RADIOS	03/25/2021	612.06	10/21	601-23-52-5935-515	
Total 55200314	4-2:				612.06			
Total ELECTR	ONIC E	NGINEERI	NG-D M (260):		612.06			
IPLOYEE BENEFI 040221		TEMS (4707 Invoice		0.1/02/102				
040221		Invoice	HEALTH INSURANCE - MAY 2021 HEALTH INSURANCE - MAY 2021	04/02/2021 04/02/2021	97 040 27 13 855 00		902-11215 902-11100	
Total 040221:					110,895.27			
Total EMPLOY	E 8EI	NEFIT SYST	TEMS (4707):		110,895.27			
IS, CAMERON (72	69)							
1517800103		nvoice	CUSTOMER DEPOSIT REFUND	03/30/2021				

	кслтү		-	ter - Webster City 6/2021 - 4/19/2021				Page: Apr 14, 2021 02:12F
Invoice	Seq	Туре	Description	Invoice Date	Total Cost	Period	GL Account	
					_			
Total 1517800	0103:				131.26			
Total GEIS, C	AMER	ON (7269):			131.26			
ORDON FLESCH	COMP	ANY (6978)						
IN13282973	1	Invoice	XEROX ALTA LINK/AL C8055 H2	04/06/2021	11.40	10/21	100-24-12-5430-225	
IN13282973	2	Invoice	XEROX ALTA LINK/AL C8055 H2	04/06/2021	31.35	10/21	601-23-81-5931-225	
IN13282973	3	Invoice	XEROX ALTA LINK/AL C8055 H2	04/06/2021	7.13	10/21	602-23-81-5931-225	
IN13282973		Invoice	XEROX ALTA LINK/AL C8055 H2	04/06/2021	7.13	10/21	603-23-81-5931-225	
IN13282973		Invoice	XEROX ALTA LINK/AL C8055 H2	04/06/2021	5.13	10/21	100-24-14-5435-225	
IN13282973		Invoice	XEROX ALTA LINK/AL C8055 H2	04/06/2021	37.05	10/21	601-23-80-5931-225	
IN13282973		Invoice	XEROX ALTA LINK/AL C8055 H2	04/06/2021	11.40	10/21	602-23-80-5931-225	
IN 13282973		Invoice	XEROX ALTA LINK/AL C8055 H2	04/06/2021	3.42	10/21	603-23-80-5931-225	
IN13282973		Invoice	XEROX ALTA LINK/AL C8055 H2	04/06/2021	4.85	10/21	100-24-30-5380-225	
IN13282973	10	Invoice	XEROX ALTA LINK/AL C8055 H2	04/06/2021	4.84	10/21	601-24-30-5380-225	
IN13282973		Invoice	XEROX ALTA LINK/AL C8055 H2	04/06/2021	4.84	10/21	602-24-30-5380-225	
IN13282973		Invoice	XEROX ALTA LINK/AL C8055 H2	04/06/2021	4.84	10/21	603-24-30-5380-225	
IN13282973		Invoice	XEROX ALTA LINK/AL C8055 H2	04/06/2021	18.81	10/21	100-21-18-5190-225	
IN13282973	14	Invoice	XÉRÓX ALTA LINK/AL C8055 H2	04/06/2021	18.81	10/21	100-24-18-5470-225	
Total IN13282	973:				171.00			
Total GORDO	N FLES		ANY (6978).		171.00			
CH COMPANY (3	62)							
12373684		Invoice	TENSETTE PIPET	03/19/2021	461_94	10/21	603-23-70-5642-318	
Total 12373684	4				461 94			
12377449	1	Invoice	PIPET TIP - REAGENT SET - SIPPER KIT	03/22/2021	736.77	10/21	603-23-70-5642-318	
Total 12377449	9				736,77			
12381449	1	Invoice	SPECTROPHOTOMETER	03/24/2021	4,647.40	10/21	603-23-70-5642-318	
Total 12381449	9:				4,647.40			
Total HACH CO	OMPAN	IY (362):			5,846.11			
MILTON COUNTY	( (366)							
033121		Invoice	LOSST ELECTION EXPENSE	03/31/2021	4,334.86	10/21	500-23-30-5310-299	
Total 033121:					4,334.86			
040121	1	Invoice	TIRES FOR TAHOE	04/01/2021	496.00	10/21	100-21-21-5110-314	
Total 040121:				-	496.00			
041321	1	nvoice	IT SERVICES - MARCH 2021	04/13/2021	1,199.86	10/21	100-24-16-5420-212	
041321		nvoice	IT SERVICES - MARCH 2021	04/13/2021	4,399.47		601-24-16-5923-212	
041321	3	nvoice	IT SERVICES - MARCH 2021	04/13/2021			602-24-16-5923-212	
	4	nvoice	IT SERVICES - MARCH 2021	04/13/2021			603-24-16-5923-212	
041321				-	-			
041321 Total 041321;					7,999.04			

CITY OF WEB	STER	CITY		Invoice Register					Page: 13 Apr 14, 2021 02:12PM
Invoid	C0	Seq	Туре	Description	Invoice Date	Total Cost	Period	GL Account	
HAWKINS, INC 490	C. (366 1349		Invoice	Chlorine & SODIUM BISULFITE	03/22/2021	1,941.32	10/21	603-23-70-5641-318	_
Total 490	01349:					1,941.32	_		
490	1351	1	Invoice	SODIUM ALUMINATE & CHLORINE	03/22/2021	4,370.76	10/21	602-23-61-5641-318	
Total 490	01351:					4,370.76			
490	3236	1	Invoice	SODIUM BISULFITE	03/24/2021	566.89	10/21	603-23-70-5641-318	
Total 490	03236:					566.89			
490	7128	1	Invoice	Chlorine & SODIUM BISULFITE	03/29/2021	2,870.95	10/21	603-23-70-5641-318	
Total 490	07128:					2,870.95			
Total HA	WKINS	, INC	. (3668):			9,749.92	-		
HERRMANN, J 040	AMIE ( 0821		) Invoice	ELECTRIC REFUND	04/08/2021	272.00	10/21	601-23-80-5903-980	
Total 040	821:					272.00			
Total HEI	RRMAN	NN, J/	AMIE (7273)	):		272.00			
HOLMES MUR	<b>РНҮ &amp;</b> 9143		DCIATES, L Invoice	LC (5556) HOLMES MURPHY FEES-MAY 2021	04/08/2021	2,380.00	10/21	902-11215	
Total 589	143:					2,380.00			
Total HO	LMESI	NURF	HY & ASS	DCIATES, LLC (5556):		2,380.00			
IA DEPT OF NA IAC 567-8			SOURCES   Invoice	(3544) 2-YR LABORATORY CERTIFICATION - DNR F	03/31/2021	400.00	10/21	603-23-70-5923-212	
Total IAC	567-83	3.3(1):				400.00			
Total IA D	EPT O	FNA	TURAL RE	SOURCES (3544):		400.00			
IEUSTA (1199) 2	:021	1	nvoice	IEUSTA ANNUAL DUES 2021	03/15/2021	150.00	10/21	601-23-52-5930-215	
Total 202	1:					150.00			
Totał IEUS	STA (1	199):				150.00			
IOWA ASSN OF 23	<b>MUNI</b> 772		L UTILITY ( nvoice	451) SAFETY = CHAINSAW/BRUSHCUTTER & DE	03/31/2021	1,179.17	10/21	601-23-52-5 <b>926-23</b> 1	
Total 2377	72:				•	1,179.17			
Total IOW	A ASS	N OF	MUNICIPA	L UTILITY (451);		1,179.17			
IOWA DEPT OF 040			FETY (468) nvoice	TERMINAL BILLING - JAN-MAR		945.00	1 <b>0/21</b>	100-21-21-5180-225	

	-	ister - Webster City 4/6/2021 - 4/19/2021				Page: Apr 14, 2021 02:12P
Invoice Seq Type	Description	Invoice Date	Total Cost	Period	GL Account	
Total 040121			945.00			
Total IOWA DEPT OF PUBLIC SAFETY (468):			945.00			
DWA PRISON INDUSTRIES (489)						
958205 1 Invoice WAYFINDING	GIGNS	03/12/2021	21,995.95	10/21	601-23-36-5930-299	
Total IOWA PRISON INDUSTRIES (489):		-	21,995.95			
		-	21,995.95			
MIS TREE SERVICE & CONST. (532) 040621 1 Invoice TREE TRIMMIN	G - 2ND STREET	04/06/2021	7,704.00	10/21	260-23-36-5393-299	
Total 040621:			7,704.00			
Total JIM'S TREE SERVICE & CONST. (532)			7.704.00			
DHNSON, CRAIG (7266) 1512600813 1 Invoice CUSTOMER DE	POS T REFUND	04/08/2021	81.74	10/21	601-21011	
Total 1512600813		0410012021	81.74	10/21	001-21011	
Total JOHNSON, CRAIG (7266)			81.74			
.C. NIELSEN, LTD (6609)		-				
10339338 1 Invoice WATER PLANT	- JD MOWER PARTS	03/26/2021	137.98	10/21	602-23-61-5935-314	
Total 10339338		-	137.98			
Total K.C. NIELSEN, LTD (6609)			137.98			
AP PROPPEERTIES (7270) 913660002 1 Invoice CUSTOMER DE	POSIT REFUND	04/02/2021	121.75	10/21	601-21011	
Total 913660002:		-	121_75			
Total KAP PROPPEERTIES (7270):			121.75			
NNETZ SIGNS (547)		-	_			
	MENT LOGO DECALS	04/05/2021	122.00	10/21	204-23-30-5310-318	
Total 4/5/21;			122.00			
Total KINNETZ SIGNS (547):			122.00			
WC RADIO STATION (553)						
21030090 1 Invoice RECYCLING AD	S	03/31/2021	153.00	10/21	100-23-30-5340-235	
Total 21030090:		-	153.00			
Total KQWC RADIO STATION (553):		_	153.00			
MPERT'S (564)						
760848 1 Invoice 2x4x8 TREATED		04/02/2021	28.31		100-24-36-5480-310	
760848 2 Invoice 2X4X8 TREATED 760848 3 Invoice 2X4X8 TREATED		04/02/2021 04/02/2021	20 22 16.18		601-23-36-5480-310 602-23-36-5480-310	

	OF WEBSTER	CITY		Involce Register Input Dates: 4/8/2					Page: 15 Apr 14, 2021 02:12PM
_	Invoice	Seq	Туре	Description	Invoice Date	Total Cost	Period	GL Account	_
	760848	4	Invoice	2X4X8 TREATED	04/02/2021	16.18	10/21	603-23-36-5480-310	
1	Total 760848;					80.89			
۱	Folal LAMPER	T'S (5	64):			80.89			
LYNN F	PEAVEY COM 378491		(2111) Invoice	TOOLS FOR CAR KIT	03/31/2021	169.55	10/21	100-21-21-5110-314	
1	fotal 378491:					169.55			
Т	'otal LYNN PE/	AVEY	COMPANY	(2111):		169.55			
AINS'	TAY SYSTEM: 210115		. (598) Invoice	IA SYS PC MAINT AGREEMENT -APR/MAY/JU	04/01/2021	237.00	10/21	100-21-21-5180-299	
T	otal 210115:					237.00			
т	otal MAINSTA	Y SYS	STEMS, INC	. (598):		237.00			
IANN-	SON PROPER 2021-087		LLC (7264) Invoice	EASEMENT - (20/21 EDGEWOOD WATER MAI	04/09/2021	1,370.00	10/21	602-23-62-5673-870	
Т	otal 2021-087:					1,370.00			
T	olal MANN-SO	N PR	OPERTIES,	LLC (7264):		1,370.00			
IARTIN	MARIETTA N 31441926		RIALS (601) Invoice	1" CLEAN ROCK	03/25/2021	140.88	10/21	601-23-52-5588-318	
Т	otal 31441926:					140.88			
Т	otal MARTIN M	IARIE	TTA MATER	RIALS (601):		140.88			
IC FAR	RLAND CLINIC 3108778		609) Invoice	PRE-EMPLOYMENT SCREENING	03/23/2021	345_50	10/21	100-21-21-5110-319	
To	otal 3108778:				-	345.50			
Тс	otal MC FARLA	ND C	LINIC PC (6	:09):	_	345.50			
ETERI	NG & TECHNO 19136		Y SOLUTIC	INS (5512) 50 - 3/4" BADGER METERS & BACKPLATES	03/29/2021	6,968.34	10/21	602-23-62-5935-870	
То	otal 19136:				_	6,968.34			
Та	tal METERING	S & TE	ECHNOLOG	Y SOLUTIONS (5512):	_	6,968.34			
	RICAN ENER 510970012			BOOSTER STATION ELECTRICITY	04/01/2021	205.51	10/21	602-23-62-5662-237	
То	ital 510970012	:			_	205.51			
То	tal MIDAMERI	CAN 8	ENERGY (6)	29):	-	205.51			
UMM, I	RANDY (7274) 040621		nvoice	ELECTRIC REFUND	04/06/2021	394.05	10/21 (	601-23-80-5903-980	

CITY OF WEBSTER	CITY		Invoice Register Input Dates: 4/6/20					Page: 1 Apr 14, 2021 02:12PM
Invoice	Seq	Туре	Description	Invoice Date	Total Cost	Period	GL Account	_
Total 040621:						-		
Total MUMM, f	RAND	Y (7274):			394.05			
NUNICIPAL SUPPL 0792131-IN		. (672) Invoice	2 = 4*x15" REPAIR CLAMP	03/31/2021	355.98	10/21	602-23-62-5662-318	
0792131-IN	2	Invoice	2 = 4"x15" REPAIR CLAMP (2nd ST RECON P	03/31/2021	355.98	10/21	536-23-30-5310-299	
Total 0792131-	IN:				711.96			
Total MUNICIP	AL SL	PPLY, INC	. (672):		711.96			
IAPA AUTO PARTS 915634		Invoice	POLYFLEX BELT & CAR WASH	03/30/2021	69.70	10/21	602-23-61-5642-318	
Total 915634:					69.70			
915927	1	Invoice	NEW CV AXLE - POLICE#8	04/02/2021	90.40	10/21	204-23-30-5310-314	
Total 915927:					90.40			25
916219	1	Invoice	REMAN VALVE & NAPA AIR FILTER	04/07/2021	78.30	10/21	204-23-30-5310-314	
Total 916219:					78.30			
Total NAPA AL	ITO P/	ARTS (677)	c		238.40			
ESSA, TYLER (503 040921		Invoice	EASEMENT CONVEYANCE - 303 WHITE FOX	04/09/2021	2,000.00	10/21	536-23-30-5310-210	
Total 040921:					2,000.00			
Total NESSA, 1	TYLER	(5035):			2,000.00			
ORTH CENTRAL TI 8934		NC. (703) Invoice	5.25 STRAW WATTLES FOR CANOE ACCESS	04/02/2021	220.50	1 <b>0/21</b>	100-22-42-5210-226	
Total 8934:					220.50			
Total NORTH C	ENTR	AL TURF,	INC. (703):		220.50			
REILLY AUTOMOT 0357-489749		NC. (727) Invoice	BATTERY FOR PUBLIC WORKS #20	03/26/2021	174.51	10/21	204-23-30-5310-314	
Total 0357-4893	749:			-	174.51			
0357-490371	1	Invoice	NEW CV SHAFT - 2011 RAM 1500	- 04/01/2021	85.49	10/21	204-23-30-5310-314	
Total 0357-4903	371:			-	85.49			
0357-490954	1	Invoice	D.E.F.	- 04/06/2021	70.56	1 <b>0/21</b>	602-23-61-5935-315	
Total 0357-4908	954:			-	70.56			
Total O'REILLY	AUTO	MOTIVE, II	NC. (727):	-	330.56			

ITY OF WEBSTER	CUIT	_	Invoice Register					Page Apr 14, 2021 02:12F
invoice	Seq	Туре	Description	Invoice Date	Total Cost	Period	GL Account	
& E ENGINEERIN 5732		MPANY (733) Invoice	Eng svcs - 2020 UND ELECTRIC CONVERSIO	03/29/2021	11,647.88	10/21	601-23-51-5566-871	_
Total 5732:					11,647.88			
Tolal P & E E	NGINE	ERING COM	PANY (733):		11,647.88			
& M APPAREL (7	34)							
34751	•	Invoice	PARK & CEMETERY SEASONAL STAFF SHIR	04/01/2021	234.50	10/21	100-23-42-5371-312	
34751	2	Invoice	PARK & CEMETERY SEASONAL STAFF SHIR	04/01/2021	234.50	10/21	100-22-42-5210-312	
Total 34751:					469.00			
34752		Invoice	PARK & CEMETERY SEASONAL STAFF SHIR	04/01/2021	72.50	10/21	100-22-42-5210-312	
34752	2	Invoice	PARK & CEMETERY SEASONAL STAFF SHIR	04/01/2021	72.50	10/21	100-23-42-5371-312	
Total 34752:					145.00			
Total P & M A	PPARE	L (734):			614.00			
RAIRIE ENERGY ( 22685 04/08/			•					
		Invoica	AIRPORT ELECTRICITY/FIVE METERS	04/08/2021	856.09	10/21	205-23-45-5372-237	
Total 22685 04	1/08/21				856.09			
Total PRAIRIE	ENER	GY COOPER	RATIVE (768):		856.09			
ASCH CONSTRUC PARTIAL PY			2021 SECOND ST RECONSTRUCTION PYMT	04/09/2021	125,202.21	10/21	536-23-30-5310-299	
Total PARTIA	PYMT	'#1:			125,202.21			
Total RASCH	CONST	RUCTION, II	NC. (6999):		125,202.21			
G PLANNING & I 37788			PROF SVCS/COMP PLAN UPDATE/HOUSING	02/28/2021	3,070.00	10/21	100-24-18-5470-880	
Total 37788:					3,070.00			
Total RDG PL/		3 & DESIGN	(5320)	-	3,070.00			
COH USA, INC. (4	831)			-				
04842415	1	Invoice	COPY MACHINE LEASE/COPY CHARGE	04/05/2021	214.28	10/21	100-21-21-5110-225	
Tota 0484241	5.				214.28			
Total RICOH U	SA, IN	C. (4831):			214.28			
NDRY FIRE SUPF INV-014812			FLOW TEST/RESCUE TOOL SERVICE	03/08/2021	2,250.75	10/21	100-21-22-5140-227	
Total INV-0148	12:				2,250.75			
Total SANDRY	FIRE	SUPPLY (834	):	-	2,250.75			
				-	-			
HOO, GREG (727 1435020013		nvoice (	CUSTOMER DEPOSIT REFUND	03/31/2021	19.07	10/21	601-21011	

CITY OF WEBSTER		_		ister - Webster City 4/6/2021 - 4/19/2021				Page: Apr 14, 2021 02 12F
Invoice	Seq 1	Гуре	Description	Invoice Date	Total Cost	Period	GL Account	_
Total 1435020	013:				19 07			
Total SCHOO	, GREG (72	71):			19.07			
CHWANDT, STEP 101620	HANIE (327 1 Invo		ENERGY EFFICIENCY REBATE	10/16/2020	250.00	10/21	601-23-36-5930-979	
Total 101620:					250.00			
Total SCHWA	NDT, STEP	HANIE	(3272):		250.00			
TATE HYGIENIC L	ABORATO	RY (42	3)					
206667	1 Invo		WASTEWATER TESTING	03/31/2021	944.00	10/21	603-23-70-5923-212	
Total 206667:					944.00			
206668	1 Invo	ice	PUBLIC WATER	03/31/2021	161.50	1 <b>0/21</b>	602-23-61-5651-299	
Total 205668:					161.50			
Total STATE H	IYGIENIC L	ABOR	ATORY (423):		1,105.50			
TUDYUIN, CRAIG ( 040821	7 <b>275)</b> 1 Invoi	се	ELECTRIC REFUND	04/08/2021	97.00	10/21	601-23-80-5903-980	
Total 040821					97.00			
Total STUDYU	IN, CRAIG	(7275):			97.00			
	(1704)				-			
HE TILE PROS, INC 11899	1 Invoi	ce	8" DUAL WALL 45" ELBOW	03/25/2021	25.10	10/21	204-23-30-5330-318	
Total 11899:					25,10			
Total THE TILE	PROS, INC	C (270	1):		25.10			
HE TRASHMAN, LL	C (943)							
040521	1 Invoi	ce	CURB RECYCLING - MARCH 2021	04/05/2021 _	13,017.46	10/21	100-23-30-5340-235	
Total 040521:				_	13,017.46			
689-1585	1 Invoid	ce	EXTRA CARDBOARD RECYCLING	04/01/2021	10.00	10/21	100-22-42-5233-236	
Total 689-1585:				-	10.00			
689-1857	1 Invoid	;e	TRASH SERVICE/FUEL SURCHARGE	04/01/2021	26.95	10/21	100-24-36-5480-236	
689-1857	2 Invoid	æ	TRASH SERVICE/FUEL SURCHARGE	04/01/2021	19.25		601-23-36-5480-236	
689-1857	3 Invoid	æ	TRASH SERVICE/FUEL SURCHARGE	04/01/2021	15.40		602-23-36-5480-236	
689-1857	4 Invoid	9	TRASH SERVICE/FUEL SURCHARGE	04/01/2021	15.40		603-23-36-5480-236	
689-1857	5 Invoid	æ	TRASH SERVICE/FUEL SURCHARGE	04/01/2021	77.00		100-22-42-5280-236	
689-1857	6 Invoid	æ	TRASH SERVICE/FUEL SURCHARGE	04/01/2021	44.00		204-23-30-5310-236	
689-1857	7 Invoid	æ	TRASH SERVICE/FUEL SURCHARGE	04/01/2021	16.50		100-21-22-5140-236	
689-1857	8 Invoid	e	TRASH SERVICE/FUEL SURCHARGE	04/01/2021	77.00		100-22-42-5233-236	
689-1857	9 Invoid	æ	TRASH SERVICE/FUEL SURCHARGE	04/01/2021	44.00		601-23-52-5588-236	
689-1857	10 Invoid	æ	TRASH SERVICE/FUEL SURCHARGE	04/01/2021	44.00		603-23-70-5642-236	
689-1857	11 Invoid	æ	TRASH SERVICE/FUEL SURCHARGE	04/01/2021	44.00		100-22-42-5210-236	
689-1857	12 Invoid	0	TRASH SERVICE/FUEL SURCHARGE	04/01/2021	44.00	10/04	602-23-61-5642-236	

CITY OF WEBSTER				er - Webster City //2021 - 4/19/2021				Page: 1 Apr 14, 2021 02:12PI
Invoice	Seq	Туре	Description	Invoice Date	Total Cost	Period	GL Account	
689-1857	13	Invoice	TRASH SERVICE/FUEL SURCHARGE	04/01/2021	44.00	10/21	205-23-45-5372-236	
Total 689-1853					511.50			
689-1858	1	Invoice	DROP BOX CHARGES/EXTRA SVC	04/01/2021	412.00	10/21	100-23-30-5340-235	
Total 689-1856	E.				412.00			
689-1859	1	Invoice	ROLL-OFF SERVICE AT NAKOMIS	04/01/2021	150.00	10/21	100-22-42-5210-236	
Total 689-1859	i:				150.00			
Total THE TRA	SHM	AN, LLC (94	3):		14,100.96			
HOMASSON COM	ΔΝΥ	(3387)						
42024-00		Invoice	POLES (12=40'; 4=60';25=35')	04/07/2021	14,480.00	10/21	601-23-52-5935-871	
Total 42024-00	:				14 480.00			
Total THOMAS	SON	COMPANY	(3387):		14,480.00			
HUMMA, STEVE (6 033121		Invoice	MILEAGE EXP/CAMP DODGE	03/31/2021	210.45	10/24	100.01.04.5440.004	
Total 033121					210.45	10/21	100-21-21-5110-231	
Total THUMMA	. STE	VE (6628):		÷	210.45			
				-	210.40			
OLLE AUTOMOTIV								
19044	1	Invoice	JUMP START (12/2020)	12/07/2020	40 00	10/21	100-21-21-5110-314	
Total 19044:					40.00			
Total TOLLE AI	NOT	OTIVE, INC	. (3188)	-	40.00			
NITED COOPERAT	VE (9	79)						
07168	1	Invoice	PROPANE FOR AIRPORT	03/11/2021 -	875.18	10/21	205-23-45-5372-234	
Total 07168:					875.18			
Total UNITED (	OOP	ERATIVE (9	79)		875.18			
NITY POINT CLINIC	.000		(6262)					
65249		Invoice	1ST QTR DRUG TESTING 2021	04/01/2021	42.00	10/21	100 02 42 5274 040	
65249		Invoice	1ST QTR DRUG TESTING 2021	04/01/2021	42.00		100-23-42-5371-212 204-23-30-5310-212	
65249		Invoice	1ST QTR DRUG TESTING 2021	04/01/2021			602-23-61-5923-212	
65249	4	Invoice	1ST QTR DRUG TESTING 2021	04/01/2021			603-23-70-5923-212	
Total 65249				4-	210.00			
Total UNITY PO	INT C	LINIC-OCC	MEDICINE (5263)	-	210.00			
				-				
N WERT COMPAN								
228324	1	nvoice	(50) 100W ITRON ERT REMOTES & CABLES	03/25/2021	4.225.88	10/21 (	502-23-62-5935-870	

		_	Invoice Register Input Dates: 4/6/2					Page: Apr 14, 2021 02:12
Invoice	Seq	Туре	Description	Invoice Date	Total Cost	Period	GL Account	
Total VAN WEF	RT CO	MPANY (71	176):		4,225.88			
ERIZON WIRELESS								
21208372-29	1	Invoice	PRESERVATION REPORT OF CELL	04/05/2021	100.00	10/21	100-21-21-5110-318	
Total 21208372	2985	3340:			100.00			
Total VERIZON	WIRI	ELESS - VS	AT (7265):		100.00			
CAD - CHAMBER C 030121		MMERCE (	3486) 2ND HALF FY21 ALLOCATION	03/01/2021	10,000.00	10/21	601-23-36-5930-213	
Total 030121:					10,000.00			
Total WCAD - C	НАМ	BER OF CO	MMERCE (3486):		10,000.00			
EBSTER CITY TRU		11C /34 EEL						
151688		Invoice	MATERIAL FOR MIDDLETON SPORTS COMP	03/23/2021	32.47	10/21	100-22-42-5210-318	
Tolal 151688:					32.47			
151881	1	Invoice	LIGHT BALLAST & BULB	03/31/2021	69.96	10/21	603-23-70-5642-318	
Total 151881:					69.96			
151883	1	Invoice	RETURNED BALLAST	- 03/31/2021	41.98-	10/21	603-23-70-5642-318	
Total 151883:				-	41.98-			
151893	1	Invoice	BUNN COFFEEMAKER	- 04/01/2021	121.99	10/21	100-21-21-5180-318	
Total 151893:				-	121.99			
152014	1	Invoice	MATERIALS = JET FUEL FILTER	- 04/06/2021	36.94	10/21	601-23-51-5566-318	
Total 152014:				-	36.94	10.21	001-20-01-0000-018	
152020	1	nvoice	4" TEST PLUG	-		10101	<b>000</b> 00 01 00 0 0 0	
Total 152020:		110.00	4 TESTFLOG	04/06/2021 _		10/21	602-23-61-5642-318	
10101152020.				-	9.99			
152195		nvoice	BATTERIES	04/13/2021	6.65	10/21	100-24-36-5480-318	
152195		nvoice	BATTERIES	04/13/2021			601-23-36-5480-318	
152195		nvoice	BATTERIES	04/13/2021			602-23-36-5480-318	
152195	4 1	nvoice	BATTERIES	04/13/2021	3.80	10/21	603-23-36-5480-318	
Total 152195:				-	18.99			
Total WEBSTER	CITY	TRUE VAL	UE (2155):	-	248.36			
DOW MAN (3653)								
1666	1	nvoice	WINDOW CLEANING @ SENIOR CENTER	01/21/2021	36.00	10/21	100-22-42-5280-299	
Total 1666;				_	36.00			
		3653):			36.00			

CITY OF WEBSTER CITY			Invoice Register - Webster City Input Dates: 4/6/2021 - 4/19/2021					Page: 2 Apr 14, 2021 02:12PM
Invoice	Seq	Туре	Description	Invoice Date	Total Cost	Period	GL Account	
SOF HAMILTON 040521		ITY (6443) Invoice	FY21 YOUTH & FAMILY CONTRIBUTION	04/05/2021	10,000.00	10/21	100-23-41-5231-213	-
Total 040521:					10,000.00			
Total YSS OF	HAMIL	TON COUN	ITY (6443):		10,000.00			
HNER SAFETY (1	067)							
2281	1	Invoice	FIRE EXTINGUISHER - NEW ST TRUCK #33	04/08/2021	35.50	10/21	204-23-30-5310-312	
Total 2281:					35.50			
Total ZEHNER	SAFE	TY (1067):			35.50			
Total 04/19/202	21:				451,488.57			
Grand Totals:					1,038,474.76			

#### Report GL Period Summary

GL Period	Amount		
10/21	1,038,474.76		
Grand Totals:	1,038,474.76		

Vendor number hash:	415597	
Vendor number hash - split:	639777	
Total number of invoices:	145	
Total number of transactions:	270	
Terms Description	Invoice Amount	Net Invoice Amount
Open Terms	1,038,474.76	1,038,474.76
Grand Totals.	1,038,474.76	1,038,474.76

## FUND LIST TOTALS FOR BILLS APRIL 19, 2021

Account	Fund	Total Amount
100	General	52,921.67
204	Road Use Tax Fund	1,640.12
205	Airport Fund	4,034.11
260	SSMID	7,704.00
500	Capital Impr Reserve	4,334.86
534	Wilson Brewer Park Impr Project	439.52
536	2020 Second St, Reconstruction Project	127,558.19
601	Electric Utility	683,350.48
602	Water Utility	21,481.75
603	Sewer Utility	21,734.79
902	Medical/Flex	113,275.27
	Grand Total	1,038,474.76



## **MEMORANDUM**

TO:	Mayor and City Council
FROM:	Ken Wetzler, Public Works Director
DATE:	April 13, 2021
RE:	2020 Sewer Rehabilitation & Repair Project

**SUMMARY:** The 2021 Sewer Rehabilitation & Repair Project plans and specifications have been completed and the project was sent out for bid. The project will consist of storm sewer outlet repairs on East Dubuque Street and sanitary sewer repairs on Lincoln Drive, Apple Avenue, Cedar Street, and Superior Street.

**PREVIOUS COUNCIL ACTION:** On March 15, 2021, Council set the Public Hearing for April 19<sup>th</sup>, 2021.

**BACKGROUND/DISCUSSION:** The project repairs and rehabilitates one (1) storm sewer and spot repairs on four (4) sanitary sewer problems as follows.

- Intersection of East Dubuque Street and Park Avenue Storm Sewer
- Along Lincoln Drive near the north end of the street Sanitary Sewer
- Along Apple Avenue near the intersection of Willow Street Sanitary Sewer
- Intersection of Union Street and Cedar Street Sanitary Sewer
- Along Superior Street near the intersection of Pleasant Street Sanitary Sewer

The project includes approximately 1,170 LF Pre-Rehabilitation Pipe Cleaning & Inspection; 1,170 LF of Post-Rehabilitation Pipe Inspection; 78 LF of 15" RCP installation; 84 LF of 15" CMP removal; 230 SY of HMA Pavement (3"); 225 SY of HMA Pavement (6"); 80 LF of PCC Gutter 24"; 245 SY Full Depth PCC Patches; 455 SY of Pavement Removal; 50 LF of 21" PVC Spot Repair; 14 LF of 8" PVC Spot Repair.

The scheduled completion date is August 18, 2021

The bid letting was held April 8, 2021 at 3 p.m. in City Hall.

The Engineers opinion of probable cost was \$177,742.50

Snyder & Associates Engineering has recommended that the City award the contract to Nels Pederson Company, Inc., 19 1<sup>st</sup> Avenue SW, Badger, Iowa 50516 in the total amount of \$170,095.00. Note attached engineer letter of recommendation.

Name and City, State of Contractor	Amount of Bid
Nels Pederson Company, Inc. Badger, Iowa	\$170,095.00
On Track Construction LLC., Nevada, Iowa	\$227,600.00
Riley Armstrong Fort Dodge, Iowa	\$408,602.38

FINANCIAL IMPLICATIONS: Funding for the project is from the Sewer funds.

**RECOMMENDATION:** The 2020 Sewer Rehabilitation & Repair Project be completed as described in the plans and specifications and award the contract to Nels Pederson Company, Inc., 19 1<sup>st</sup> Avenue SW, Badger, Iowa in the amount of \$170,095.00.

**ALTERNATIVES:** The Council could choose to delay the project, or reduce the number of locations.

FINANCE DIRECTOR COMMENTS: The Sewer Improvement Reserve will pay for this budgeted project.













IOWA | MISSOURI | NEBRASKA | SOUTH DAKOTA | WISCONSIN

April 12, 2021

Ken Wetzler City of Webster City 400 East Second Street Webster City, Iowa 50595

## RE: REPORT OF BIDS AND RECOMMENDATION OF AWARD 2020 SEWER REHABILITATION & REPAIR PROJECT S&A PROJECT NO. – 120.0592

Dear Mr. Wetzler,

On Thursday, April 8, 2021 at 3:00 PM the City received three (3) bids for the above noted project, which were opened and read aloud publicly at City Hall. Based on the unit prices and calculation of the total bid amounts, the lowest bidder was Nels Pederson Company, Inc. from Badger, Iowa with a Total Construction Bid amount of \$170,095.00. The engineer's estimate of probable construction costs was \$177,742.50. A summary of the bid results are below and the bid tabulation is attached for additional information.

Bidder Name	<b>Total Construction Bid</b>
Nels Pederson Company Inc.	\$ 170,095.00
On Track Construction, LLC	\$ 227,600.00
Riley Armstrong Plumbing & Heating, Inc.	\$ 408,602.38

Our previous experience with Nels Pederson Company, Inc. has shown that they have the proper equipment, materials, workforce, and experience to complete the project as specified. They also have completed many projects for the City of Webster City. Based on this information, Snyder & Associates, Inc. recommends the City to accept the bids and award the construction contract for the Total Bid to the low bidder, Nels Pederson Company, Inc.

The contract documents have been sent to Nels Pederson Company, Inc. and will be forwarded to the City by Nels Pederson Company, Inc. for final execution. The preconstruction meeting will be planned for late April to May 2021 with construction following.

V:\Projects\2020\120.0592.01\Administration\Letter\_2021-04-12\_RecomOfAward\_2020SewerR&R.docx

Mr. Ken Wetzler 2020 Sewer Rehabilitation & Repair Project April 12, 2021 Page 2 of 2

If you have any questions relating to this project, please don't hesitate to call.

Sincerely,

SNYDER & ASSOCIATES, INC.

Tori R Tothert

Toni R. Tabbert, P.E.

Enclosures

CC: Scott Pederson, Nels Pederson Company, Inc.

V:\Projects\2020\120.0592.01\Administration\Letter\_2021-04-12\_RecomOfAward\_2020SewerR&R.docx

TABULATION OF BIDS 2020 Sewer Rehabilitation & Repair Project City of Webster City Project No.: 120.0592.01

47 of 176

5	Froject No.: 120.0592.01									ŀ		ŀ		ſ
C Pie	Bid Date/Time: April 8, 2021 at 3:00 PM		L			NELS PEDERSON CO. INC.	KON CO. INC.	ON TRACK CONSTRUCTION 11C	RTDIICTO		OH EV ADMAY		The sub-second	Ţ
				ENGINEEK	ENGINEER'S ESTIMATE	BADGER, IA	ER, IA	NEVA	NEVADA IA		KILET-AKINSTRONG PLUMBING FORT DODGE IA	DODG	5 PLUMBIN F. IA	5
WEL		UNIT	QUANTITY 1	UNIT PRICE	TOTAL PRICE	UNIT PRICE	TOTAL PRICE	UNIT PR	TOTAL PRICE	PRICE	UNIT PRICE		TOTAL DBICE	ÿ
-	Clearing and Grubbing	S	1	\$ 4,000.00	\$ 4,000.00	\$ 3,000.00	3 3 000 00	Ľ			E 000 00			
~	Subgrade Preparation	S۲	669	\$ 2.50	\$ 1,747.50		\$ 5,592,00		2 	5 502 00			000000	3
	Subbase, Special Backfill, 12	ζ	669	\$ 10.00	\$ 6,990.00	\$ 14.00	\$ 9,786.00	~	2	2.582.00		5	ľ	3
* u	Lompaction Lesting	5	-	4	\$ 4,500.00	\$ 1,500.00	\$ 1,500.00	\$ 2.5	<b>8</b>		6.000.00			3
9		<u>s</u>	12		\$ 480.00	\$ 28.00	\$ 336.00	\$ 62.00	5	-	ſ		28	
0 F		5	282		•	<b>\$</b> 90.00	\$ 7,020.00	\$ 102.00	2	-	ľ		1	BE
-	Internoval of Storm Sewer, CMP, 15-	5	84	1		<b>5</b> 10.00	\$ 840.00	\$ 20.00	l			ľ		3
•	Property Contraction Cuand and Footing	2		2,500.00	\$ 2,500.00	\$ 2,200.00	\$ 2,200.00	\$ 3,110.00		+-	-	"	L	3 S
» ₽	Pret-Dehebilitation Pine Cleaning and Inspection	5			\$ 3,510.00	57	\$ 7,020.00	\$ 3.80		+			Γ	38
2	т	5		ļ	\$ 2,340.00	\$ 1.70	\$ 1,969.00	\$ 1.20	\$	404,00 5	10.00			5
÷	Spot Repairs by Pripe Replacement, PVC, 8" Spot Repairs hu Bina Daviscomment DV/C 34*	5	14		\$ 2,100.00	\$ 1,310.00	\$ 18,340.00	\$ 1,371.00	\$ 19	19, 194.00	\$ 3,571.42	3	49.999.88	8
: :	Т	5	2	ľ	\$ 15,000.00	\$ 160.00	\$ 8,000.00	\$ 327.00	\$ 16.	16,350.00 \$	\$ 120.00		6.000.00	8
2 4	Dummer Journan Service recommender	<b>S</b> i	8	1,200.00		\$ 375.00	\$ 1,125.00	\$ 3,730.00	\$ 11.	11,190.00 \$	\$ 1.000.00	1		8
ŗ	_	ន	4 5	3,500.00	\$ 14,000.00	\$ 4,000.00	\$ 16,000.00	\$ 2,530.00	<b>\$</b>	10,120,00	\$ 2,500.00		ľ	
2 8	Т	5	-		\$ 600.00	\$ 1,260.00	\$ 1,260.00	\$ 850.00	5	850.00	S 1.000.00	ľ		
9 ¢		<b>≦</b> !		3	\$ 3,000.00	\$ 700.00	\$ 700.00	\$ 2,315.00	5 2	2.315.00 \$	\$ 2,000.00			ξE
•	Т	5	80	20.00	\$ 4,000.00	\$ 52.50	\$ 4,200.00	\$ 50.50	5	4 040 00 5	20.00			
<u></u>		λ	230 5	40.00	\$ 9,200.00	<b>5</b> 30.00	\$ 6,900.00	\$ 27.50	9	6.325.00	36.50	ľ	L	3 5
2 8		λ	225 5	50.00	\$ 11,250.00	<b>\$</b> 60.00	\$ 13,500.00	\$ 55.00	\$ 12:	12.375.00 \$	73.50		ſ	3
3 2		<u>ک</u>	10	20.00	100.00	\$ 20.00	\$ 100.00	\$ 54.00	5	270.00 \$	20.00			ŝ
18	Eul Dach Patches Dr.	کر ا			\$ 500.00	\$ 115.00	\$ 575.00	\$ 111.00	5	555.00	250.00		ľ	3
1 %	Т	5	242 2		\$ 29,400.00	~	\$ 17,640.00	\$ 86.00	\$ 21,0	21,070.00 \$	80.00	T	ľ	8
2	Curb and Guther Removal	5	455 5	15.00	<b>5</b> 6,825.00	<b>5</b>		\$ 15.00	\$ 6,1	6,825.00 \$	30.00	1	13,650,00	8
ង	Temporary Traffic Control	5			2,160.00	10.00		\$ 25.00	\$ 4	4,500.00 \$	\$ 20.00	5	3,600.00	8
<b>%</b>		38	0.21			\$ 1,000.00		\$ 20,705.00	\$ 20,	20,705.00 \$	\$ 12,000.00	(5) \$	12,000.00	8
27		2 5	500	300	2,100.00			5 18,685.00	5	3,923.85 \$	5 16,666.67	• 9	3,500.00	8
28	Linear Erosion Control, Removal of Device	5	500		750.00			0.0		1,500.00	3.00	-	1,500.00	8
2		TON	5 05	85.00	5 2 550 00	72.00		0.0	-	250.00	1	•• €	150,000.00	8
ສ		V	042	5 000 00		00.07		3 /8.20	5 2.5	2,346.00 \$	45.00	\$	1,350.00	8
31		2		20000		\$ 2,500.0U	1	5,050.00		2,121.00 \$		(8)	720.00	8
32		5			ſ	* 20,000 00		\$ 4,500.00		4,500.00 \$		(6)	1,000.00	8
				2010010		\$ Z0,000,00	\$ Z0,000.00	<b>\$ 26,136.15</b>	5 26,1	26,136,15 \$	15,500.00 (	(10) \$	15,500.00	8
		101	TAL BID:		\$ 177,742.50		\$ 170,095.00		\$ 227,6	227,600.00	E	(11) \$	408,602.38	8
			BID SECURITY:				10%			10%			-	10%
			•		•									

ᇱ ᆁᆠᇬᅅᇂᇝᅆᆠᄢᅆᅌᆤᆤ

No unit price listed. Only total price listed on bid proposal form. Does not affect bid result.
 Extended bid price was incornectly listed as \$11,883.00. Does not affect bid result.
 No unit price listed. Only total price listed on bid proposal form. Does not affect bid result.
 Hextanded bid price was incornectly listed as \$11,883.00. Does not affect bid result.
 No unit price listed. Only total price listed on bid proposal form. Does not affect bid result.
 No unit price listed. Only total price listed on bid proposal form. Does not affect bid result.
 No unit price listed. Only total price listed on bid proposal form. Does not affect bid result.
 No unit price listed. Only total price listed on bid proposal form. Does not affect bid result.
 No unit price listed. Only total price listed on bid proposal form. Does not affect bid result.
 No unit price listed. Only total price listed on bid proposal form. Does not affect bid result.
 No unit price listed. Only total price listed on bid proposal form. Does not affect bid result.
 No unit price listed. Only total price listed on bid proposal form. Does not affect bid result.
 No unit price listed. Only total price listed on bid proposal form. Does not affect bid result.
 No unit price listed. Only total price listed on bid proposal form. Does not affect bid result.
 No unit price listed. Only total price listed on bid proposal form. Does not affect bid result.

## RESOLUTION NO. 2021 - \_\_\_\_

## FINALLY APPROVING AND CONFIRMING PLANS, SPECIFICATIONS AND FORM OF CONTRACT AND ESTIMATE OF COST FOR THE 2020 SEWER REHABILITATION AND REPAIR PROJECT

WHEREAS, this Council has heretofore approved plans, specifications and form of contract for the proposed construction of the 2020 Sewer Rehabilitation and Repair Project, as described in the resolution providing for a notice of hearing on proposed plans and specifications and proposed form of contract for such 2020 Sewer Rehabilitation and Repair Project and the taking of bids therefor; and

WHEREAS, hearing has been held on objections to the proposed plans, specifications, and form of contract and to the cost of the 2020 Sewer Rehabilitation and Repair Project, and no objections were provided.

**NOW THEREFORE IT IS RESOLVED** by the Council of Webster City, Iowa, as follows:

That the plans, specifications and form of contract, and estimate of cost referred to in the preamble hereof be and the same are hereby finally approved and the prior action of the Council approving them is hereby finally confirmed, and the aforementioned public improvement to be constructed in accordance with the plans, specifications and form of contract is necessary and desirable.

Passed and adopted this 19th day of April, 2021.

John Hawkins, Mayor

ATTEST:

Karyl K. Bonjour, City Clerk

## RESOLUTION NO. 2021 -

## AWARDING CONTRACT FOR THE 2020 SEWER REHABILITATION AND REPAIR PROJECT

WHEREAS, pursuant to notice duly published in the manner and form prescribed by resolution of this Council and as required by law, bids and proposals were received by this Council for the 2020 Sewer Rehabilitation and Repair Project; and,

WHEREAS, all of the said bids and proposals have been carefully considered, and it is necessary and advisable that provision be made for the award of the contract for the project.

**NOW, THEREFORE, IT IS RESOLVED** by the City Council of the City of Webster City, Iowa, as follows:

**SECTION 1**. The bid for the project submitted by the following contractor is fully responsive to the plans and specifications for the project, heretofore approved by the Council, and is the lowest responsible bid received, such bid being as follows:

## NAME AND ADDRESS OF CONTRACTOR

#### **AMOUNT OF BID**

\$170,095.00

Nels Pederson Company, Inc., 19 1<sup>st</sup> Avenue SW, Badger, Iowa

**SECTION 2.** The contract for the Project be and the same is hereby awarded to such contractor at the total estimated cost set out above, the final settlement to be made on the basis of the unit prices therein set out and the actual final quantities of each class of materials furnished, the said contract to be subject to the terms of the aforementioned resolution, the notice of hearing and letting, the plans and specifications and the terms of the bidder's written proposal.

**SECTION 3**. The Mayor and City Clerk are hereby authorized and directed to enter into a written contract with said contractor for the project.

**SECTION 4**. The amount of the contractor's performance and/or payment bonds is hereby fixed and determined to be 100% of the amount of the contract.

**BE IT FURTHER RESOLVED** that said contract is hereby approved upon being executed by both parties.

Passed and adopted this 19th day of April, 2021.

ATTEST:

John Hawkins, Mayor

Karyl K. Bonjour, City Clerk



**MEMORANDUM** 

TO:	Ken Wetzler, Public Works Director Mayor and City Council
FROM :	Matt Alcazar, Project Coordinator
DATE:	March 12, 2021
RE:	Ordinance - Sec. 46-50 - Stop Requirement

**SUMMARY:** At the meeting held on March 9, 2021, the Traffic Committee approved the recommendation to change the City Code of Ordinances to add three stop signs, one at the intersection of Commerce Drive & Closz Drive, and two at the intersection of Fairmeadow Drive & North Terrace Drive.

The proposed ordinance will amend Chapter 46, Article II, Sec. 46-50 of the Code o Ordinances of the City of Webster City, Iowa 2019 by adding subsections (36) and (37) as follows:

## Section 46-50. Stop requirement at certain streets.

Every driver of a vehicle shall stop in accordance with the following:

- (36) Commerce Drive. Vehicles traveling on Commerce Drive shall stop at Closz Drive.
- (37) North Terrace Drive. Vehicles traveling on North Terrace Drive shall stop at Fairmeadow Drive.

**BACKGROUND/DISCUSSION:** Requests from residents brought these issues before the Traffic Committee. Concerns were discussed in regard to increased activity at these intersections in these areas.

**PREVIOUS COUNCIL ACTION:** First Reading of the amendment to the Ordinance was approved at the April 5<sup>th</sup>, 2021 regular City Council Meeting.

**FINANCIAL IMPLICATIONS:** To add the Stop Signs it will cost approximately \$200.00 per sign, with three signs to be installed, for an approximate cost of \$600.00.

**RECOMMENDATION:** The Traffic Committee recommends to change the City Code of Ordinances to include three stop signs, one at the intersection of Commerce Drive & Closz Drive, and two at the intersection north of North Terrace Drive & Fairmeadow Drive.

**ALTERNATIVES:** Council could choose to have the Committee re-address the issue to find other alternatives.

**PUBLIC WORKS DIRECTOR COMMENTS:** Recommend the Council approve the second reading.





## ORDINANCE NO. 2021 - \_\_\_\_\_

## AN ORDINANCE AMENDING THE CODE OF ORDINANCES OF THE CITY OF WEBSTER CITY, IOWA, 2019, BY ADDING SUBSECTIONS (36) AND (37) TO CHAPTER 46, ARTICLE II, SECTION 46-50 – STOP REQUIREMENTS AT CERTAIN STREETS

BE IT ENACTED by the City Council of the City of Webster City, Iowa:

**SECTION 1. SECTION MODIFIED.** The Code of Ordinances of the City of Webster City, lowa, 2019, Chapter 46, Article II, Section 46-50 – Stop Requirements at Certain Streets is amended by adding Subsections (36), and (37) as follows:

## Section 46-50. Stop requirement at certain streets.

Every driver of a vehicle shall stop in accordance with the following:

- (36) Commerce Drive. Vehicles traveling on Commerce Drive shall stop at Closz Drive.
- (37) North Terrace Drive. Vehicles traveling on North Terrace Drive shall stop at Fairmeadow Drive.

**SECTION 2. SEVERABILITY CLAUSE.** If any section, provision or part of this ordinance shall be adjudged invalid or unconstitutional, such adjudication shall not affect the validity of the ordinance as a whole or any section, provision or part thereof not adjudged invalid or unconstitutional.

**SECTION 3.** WHEN EFFECTIVE. This ordinance shall be in effect after its final passage, approval and publication as provided by law.

Passed and adopted this \_\_\_\_\_ day of \_\_\_\_\_, 2021.

John Hawkins, Mayor

ATTEST:\_

Karyl Bonjour, City Clerk

#### TRAFFIC COMMITTEE Webster City, Iowa

Minutes of Meeting of March 9, 2021 - 5:15 P.M. Municipal Building

Roll Call: Present: Harlan Balsley, Kyle Heffernan, Shiloh Mork, Zach Williams Absent: None

Also present was Project Coordinator, Matt Alcazar

It was moved by Heffernan and seconded by Balsley to approve the minutes of the October 13, 2020 meeting.

Roll Call: Aye: Balsley, Heffernan, Mork, Williams Nay: None MOTION CARRIED.

The discussion about the previous motion on No Parking on Parkview Drive. It was moved by Mork and seconded by Williams to rescind the previous motion to install No Parking on the even house number side of Parkview Drive.

Roll Call:	Aye:	Balsley, Heffernan, Mork, Williams
	Nay:	None
		MOTION CARRIED.

Removal of the One-ways on First, Division, and Bank streets remains tabled until October 2021 for further discussion after Second Street Project is completed.

The request to address the Installation of 10 minute parking signs along Second Street was removed from further discussion. The request to the Traffic Committee has been withdrawn.

Installation of a crosswalk on Beach Street remains tabled to get cost of installing a crosswalk between Grand Street and Nancy Lane crossing Beach Street.

Installation of No Parking on the east or west side of Fair Avenue has been tabled for 1 year until the Second Street Project has been completed.

A request from Shawn Kerrick about implementing a Jake Brake Ordinance within the corporate limits of Webster City. It was moved by Williams and seconded by Balsley that no action be taken at this time for a Jake Brake ordinance.

Roll Call:	Aye:	Balsley, Heffernan, Mork, Williams
	Nay:	None
		MOTION CARRIED.

A request by Nick Rexroat about installing a Stop Sign at the intersection of Commerce Drive and Closz Drive. It was moved by Williams and seconded by Mork to install a stop sign on Commerce Drive at the intersection of Commerce Drive and Closz Drive.

Roll Call:	Aye: Nay:	Balsley, Heffernan, Mork, Williams None
		MOTION CARRIED.

A request by Michelle Cassidy about installing Stop Signs at the intersection of Faimeadow Drive and North Terrace Drive. It was moved by Heffernan and seconded by Williams to install stop signs on North Terrace Drive. stopping traffic going North and South through Fairmeadow Drive.

Roll Call: Aye: Balsley, Heffernan, Mork, Williams Nay: None MOTION CARRIED.

It was moved by Balsley and seconded by Heffernan to adjourn the meeting.

The meeting was adjourned at 6:05 p.m.

Matt Alcazar Traffic Committee Secretary



#### **MEMORANDUM**

TO:	Ken Wetzler, Public Works Director Mayor and City Council
FROM :	Brandon Bahrenfuss, Street Department Supervisor
DATE:	March 16, 2021
<u>RE:</u>	Concrete Crushing

**SUMMARY:** We would like authorization to award the concrete crushing bid to Mobile Crushing & Recycling Inc., Otho, Iowa for \$102,500.00 (\$6.25/Ton).

**PREVIOUS COUNCIL ACTION:** Council approved concrete crushing for phase one of the Second Street Reconstruction Project.

**BACKGROUND/DISCUSSION:** We need 13,000 ton of sub-base material for the base bid and bid alternatives. Last year the contractor used more sub-base material than anticipated so we are adding another 3,000 ton of sub-base to make up for used material. That is a total of 16,000 ton. We have a concrete pile located at the Street Department which contains approximately 10,000 tons of concrete. The concrete that will be removed from the Second Street project will provide us with an additional 6,397 tons. It is our intent to have the concrete pile crushed/recycled into  $1\frac{1}{2}$  diameter rocks. That product will be used as sub grade rock material for the Second Street project as well as bid alternatives. The cost of  $1\frac{1}{2}$  roadstone at Martin Marietta is \$14.40 per ton. Recycling concrete is a far cheaper option than purchasing the rock from a quarry and hauling it in.

Request for bids were sent to four vendors of which only two returned bids.

#### **Concrete Crushing Bid Sheet**

Mobile Crushing & Recycling Inc., Otho, Iowa \$6.25 Ton \$2,500.00 Mobilization \$102,500.00 Crush 16,000 ton and Mobilization Redding's Gravel & Excavation Co., Algona, Iowa \$6.95 Ton \$5,700.00 Mobilization \$116,900.00 Crush 16,000 ton and Mobilization

FINANCIAL IMPLICATIONS: This will be absorbed through the Second Street Reconstruction Project budget.

**RECOMMENDATION:** Staff recommends we accept the bid from Mobile Crushing & Recycling Inc. for \$102,500.00.

**PUBLIC WORKS DIRECTOR & FINANCE DIRECTOR COMMENTS:** We'll use these crushings on the second phase of the Second Street project, therefore we need to proceed. This expense is in addition to the construction contract however, the engineering cost is lower than originally anticipated and can offset the difference.

## RESOLUTION NO. 2021 -\_\_\_\_

# AWARDING CONTRACT FOR THE CONCRETE CRUSHING PROJECT

WHEREAS, request for bids were solicited from four (4) vendors and two (2) bids were received by City Staff for the Concrete Crushing Project: and,

WHEREAS, the said bids have been carefully considered, and it is necessary and advisable that provision be made for the award of the contract for the project.

NOW, THEREFORE, IT IS RESOLVED by the City Council of the City of Webster City, Iowa, as follows:

**SECTION 1**. The bid for the project submitted by the following contractor is fully responsive to the plans and specifications for the project, heretofore approved by the Council, and is the lowest responsible bid received, such bid being as follows:

## NAME AND ADDRESS OF CONTRACTOR

Mobile Crushing & Recycling Inc, 2663 Osceola Ave, Otho, IA

**SECTION 2**. The contract for the Project be and the same is hereby awarded to such contractor at the total estimated cost set out above, the final settlement to be made on the basis of the unit prices therein set out and the actual final quantities of each class of materials furnished, the said contract to be subject to the terms of the aforementioned contract, and the terms of the bidder's written bid.

**SECTION 3**. The Mayor and City Clerk are hereby authorized and directed to enter into a written contract with said contractor for the project.

**BE IT FURTHER RESOLVED** that said contract is hereby approved upon being executed by both parties.

Passed and adopted this 19th day of April 2021.

John Hawkins, Mayor

ATTEST:

Karyl K. Bonjour, City Clerk

AMOUNT OF BID

## \$102,500.00



#### **MEMORANDUM**

TO:	Mayor and City Council
FROM :	Ken Wetzler, Public Works Director
DATE:	April 9, 2021
RE:	Final Acceptance of 2020 Street Department Maintenance Building Project

**SUMMARY:** The 2020 Street Department Maintenance Building Project is complete. Project acceptance and final payment authorization needs to be considered by the City Council.

**PREVIOUS COUNCIL ACTION:** Council awarded the contract to Jensen Builders, Ltd., Fort Dodge, Iowa for the 2020 Street Department Maintenance Building Project on March 2<sup>nd</sup> 2020.

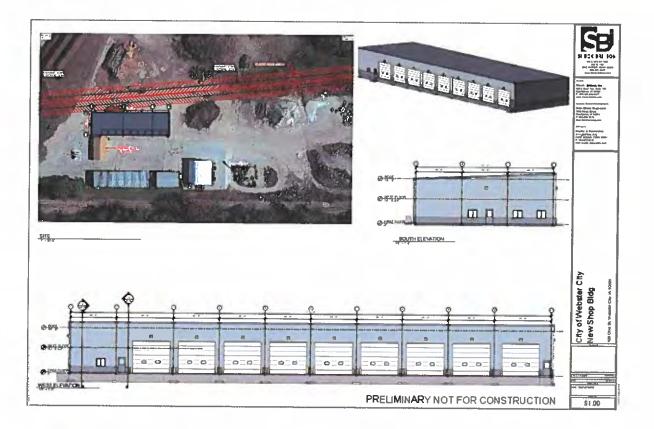
**BACKGROUND/DISCUSSION:** The original contract with Jensen Builders was to construct a Street Department Maintenance Building.

Original contract with Jensen Builders, Ltd. Ft Dodge, Iowa	\$ 1,296,000.00
Plus, Alternate No. 1 (PCC/subgrade approach into building)	\$ 26,300.00
Additional work requested Change Order # 1 (Steel Wall Covering)	\$ 9,965.00
Omitting work requested Change Order #2 (12" cross to 12" tee)	\$ -1,050.00
Additional work requested Change Order #3(Sewer repair)	\$ 11,125.00
Omitting work requested Change Order #4(Landscaping)	\$ -2,000.00
Omitting work requested Change Order # 5(wall heater)	\$ -410.00
Total contract price	\$ 1,339,930.00
Less previous requests	\$ -1,272,933.50
Less 5% retainage (in thirty days)	\$ - \$66,996.50
Net Payment This Estimate	\$0.00

FINANCIAL IMPLICATIONS: Funding for the project is by Road Use Tax, Water & Sewer.

**RECOMMENDATION:** The Project Engineer and City Staff recommend the project be accepted, and authorization of the final pay estimate in the amount of \$0.00, and release the retainage in the amount of \$66,996.50 in thirty days to Jensen Builders, Ltd., Fort Dodge, Iowa be approved by resolution.

#### ALTERNATIVES: N/A.



#### **RESOLUTION NO. 2021 -**

#### ACCEPTING WORK, AUTHORIZING PAYMENT OF FINAL ESTIMATE WITH THE FINAL RETAINAGE IN THE AMOUNT OF \$66,996.50 IN 30 DAYS TO JENSEN BUILDERS, LTD., FORT DODGE, IOWA FOR THE COMPLETION OF THE 2020 STREET DEPARTMENT MAINTENANCE BUILDING PROJECT

WHEREAS, on March 2, 2020, the City Council of the City of Webster City, Iowa, did enter into a contract with Jensen Builders, Ltd., Fort Dodge, Iowa, for completion of the 2020 Street Department Maintenance Building Project.

NOW THEREFORE BE IT RESOLVED by the City Council of the City of Webster City, Iowa, as follows:

1. That the work be accepted as recommended by the Public Works Director and Project Engineer.

2. That the final pay estimate in the amount of \$0.00 be paid now and retainage in the amount of \$66,996.50 is authorized to be paid to Jensen Builders, Ltd., Fort Dodge, Iowa, thirty days from the date of this resolution

Passed and adopted this 19th day of April, 2021.

ATTEST:

John Hawkins, Mayor

Karyl K. Bonjour, City Clerk



IOWA | MISSOURI | NEBRASKA | SOUTH DAKOTA | WISCONSIN

March 31, 2021

Ken Wetzler City of Webster City 400 East Second Street Webster City, Iowa 50595

#### RE: 2020 STREET DEPARTMENT MAINTENANCE BUILDING PROJECT PAY APPLICATION NO. 10 (FINAL), PROJECT APPROVAL, AND RELEASE OF RETAINAGE

Dear Ken:

Payment Application No. 10 is the final pay application for the project. All punch list items have been completed, and we are recommending acceptance of the project. Upon City Council's acceptance of the project, the withheld retainage in the amount of \$66,996.50 should be released after 30 days.

Once approved, please send one copy to the contractor and send one copy to my attention at Snyder and Associates. If you have any questions or comments on this pay application please feel free to contact me at your convenience. Thank you.

Sincerely,

SNYDER & ASSOCIATES, INC.

Jyla Von Weike

Tyler R. VonWeihe, P.E. Project Engineer

cc: Matt Alcazar Brandon Bahrenfuss Paul Jacobson, P.E. John Haldeman, P.E.



IOWA | MISSOURI | NEBRASKA | SOUTH DAKOTA | WISCONSIN

#### **APPLICATION FOR PAYMENT - NO. 10 (FINAL)**

PROJECT: 2020 Street Department Maintenance Building Project

S&A PROJECT NO.: 119.0338.03

OWNER: City of Webster City PRIME CONTRACTOR: Jensen Builders, LTD 1175 South 32<sup>nd</sup> Street Fort Dodge, IA 50501 DATE: April 5, 2021

## PAYMENT PERIOD 10/30/20 to 12/31/2020

#### 1. CONTRACT SUMMARY:

	Original Contract Amount: Net Change by Change Order:	\$ 1,322,300.00 \$ 17,630.00		CONTRACT PERIOD: COMPLETION DATE Original Contract Date Original Contract Completion Date:	March 20, 2020	
•	Contract Amount to Date:	\$ 1,339,930.00		Actual Contract Completion Date		February 25, 2021
2.	WORK SUMMARY: Total Work Performed to Date:	£ 4 330 030 00	1002	Added by Change Order:		0
	Total Stockpiled Materials	<u>\$ 1,339,930.00</u> \$ -	100%	Contract Time to Date (Days):	342	120%
	Total Retainage 5%:	\$ 66,996.50		Days past contract completion date		54
	plied Liquidated Damages			Liquadated Damages per calander day		\$500
	Total Earned Less Retainage & LDs.	\$ 1,272,933.50		Total Available Liquidated Damages		\$27,000
	Less Previous Applications for Payment.	\$ 1,272,933,50				
	AMOUNT DUE THIS APPLICATION:	\$0				

#### 3. CONTRACTOR'S CERTIFICATION:

The undersigned CONTRACTOR certifies that:

(1) all previous progress payments received from OWNER on account of Work done under the contract referred to above have been applied to discharge in full all obligations of CONTRACTOR incurred in connection with the Work covered by prior Applications for Payment; and

(2) title to all materials and equipment incorporated in said Work or otherwise listed in or covered by the application for Payment are free and clear of all liens, claims, security interests, and encumbrances

Jensen Builders, LTD CONTRACTOR DATE: 3/31/2021 u HUSURA 8

4. ENGINEER'S APPROVAL: Release of Retainage is recommended:

> Snyder & Associates, Inc. ENGINEER By Joh Con Worke

DATE: 3-31-2021

#### 5. OWNER'S APPROVAL

City of Webster City OWNER

Ву

\_\_\_\_ DATE:\_\_

Pleas	se remit to: Jensen Bu	REQUEST FOR PAYMENT ilders Ltd 1175 South 32nd Street	REQUEST FOR PAYMENT # )0 Please remit to: Jensen Builders Ltd 1175 South 32nd Street Fort Dodge, Iowa 50501			
JEAN Jensen Buitders LTD 1175 South 32nd Street BUILLINS Fort Dodge, IA 50501 Contract For:	.o	City of Webster City 400 2nd St Webster City, IA 50595	Period		613029 20051-00010 2/12/2021 2/28/2021	
Request for payment: Original contract amount Approved changes Revised contract amount	\$1,322,300.00 \$17,630.00	\$1,339,930.00	Project: 20-051 2020 St De	20-051 2020 St Dept Maint - Webster	Webster	
Contract completed to date Add-ons to date Taxes to date	\$0.00 \$0.02	\$1,339,930.00	Contract date: 3/20/2020			
Less retainage Total completed less retainage	\$0.00	\$1,339,930.00	Architect: Shuck-Britson, Inc. Scope:	son, Inc.		
Less previous requests Current request for payment Current billing Current additional charges	\$1,272,933.50 \$0.00	\$66,996.50 \$0.00				
Current tax Less current retainage Current amount due Remaining contract to bill	\$0.00 -\$66,996.50 \$0.00	\$66,996.50	CHANGE ORDER SUMMARY Changes approved in previous months by Owner Total approved this Month TOTALS		22,399.00	DEDUCTIONS -4,769.00
I hereby certify that the work performed and the materials supplied to date , as shown on the above represent the actual value of the accomplicent (and all authorized changes thereof ) between the undersigned and the City of Webster City relating to the above referenced project paid all amounts previously billed and paid by the owner.	e materials supplied to d between the undersigne the owner	late ,as shown on the ed and the City of Webs	NET CHANGES by Change Order 17,630.00 , as shown on the above represent the actual value of the accomplishment under the terms of the nd the City of Webster City relating to the above referenced project . I also certify that the contract		17,630.00 under the ten certify that th	17,630.00 shment under the terms of the I also certify that the contractor has
CONTRACTOR: Jensen Builders LTD By: 14 Add Automore Date: 2/12/21	ρ	State Of Iowa Subscribed and sworn to Notary Public United My commission expiteds:	county in to before the 127 thes: 3-19-23	day of Teda	- AN	<b>March 19, 2023 1</b> March 19, 2023

Description         Total         Previously Mont,         Work         Presentity Stored         Completed Amount         Total Work         Presentity Endod         Completed Stored         Completed Amount         Completed Work         Completed Stores         Completed Stores         Completed Amount         Completed Work         Completed Stores         Completed Stores         Completed Stores         Completed Amount         Completed Work         Completed Stores         Completed Area Stores         Completed Area Stores         Completed Area Stores         Completed Stores         Completed Area Stores         Completed Area Stores         Completed Area Stores         Completed Area Stores         Completed Stores         Completed Area Stores         Completed Area Stores <thcompleted Area Stores         <thcompleted Area Stores<th>Description         Total Contract Amount         Previously Work         Work         Presently This Period         Completed Stored         And Completed Amount         Completed Work         Presently This Period         Completed Stored           General Conditions         66,178.00         66,178.00         66,178.00         67,178.00         67,178.00         67,178.00         67,178.00         70,020         29,000.00         70,020         &lt;</th><th>Project: 20-</th><th>20-051 / 2020 St Dept Maint - Webster</th><th></th><th>Invoice: 613029</th><th>Da</th><th>Draw: 20051-00010</th><th>Period Ending Date: 2/28/2021</th><th>ig Date: 2</th><th></th><th>Detail Page 2 of 3 Pages</th></thcompleted </thcompleted 	Description         Total Contract Amount         Previously Work         Work         Presently This Period         Completed Stored         And Completed Amount         Completed Work         Presently This Period         Completed Stored           General Conditions         66,178.00         66,178.00         66,178.00         67,178.00         67,178.00         67,178.00         67,178.00         70,020         29,000.00         70,020         <	Project: 20-	20-051 / 2020 St Dept Maint - Webster		Invoice: 613029	Da	Draw: 20051-00010	Period Ending Date: 2/28/2021	ig Date: 2		Detail Page 2 of 3 Pages
Bentis Conditions         66,178,00         67,176,00         4,750,00         67,176,00         67,176,00         67,176,00         67,176,00         67,176,00         67,176,00         67,165,00         67,250,00         62,250,00         62,250,00         62,250,00         62,250,00         62,250,00         62,250,00         62,250,00         62,250,00         63,174,00         81,145,00	General Conditions         66,178,00         66,178,00         66,178,00         66,178,00         66,178,00         66,178,00         66,178,00         66,178,00         66,178,00         66,178,00         66,178,00         66,178,00         66,178,00         66,178,00         65,260,00         5,260,00         65,260,00	Item ID	Description	Total Contract Amount	Previously Completed Work	Work Completed This Period	Presently Stored Materials	Completed And Stored To Date	Comp	Balance To Finish	Retainage Balance
Bonds & Permitring         Serio 2.0         26,102.00         26,250.00         26,250.00         26,250.00         26,250.00         26,250.00         26,250.00         26,250.00         26,250.00         26,250.00         26,300.00	Bonds & Parmiting         Enriting         26,102.00         26,102.00         26,102.00         26,102.00         26,102.00         26,102.00         26,102.00         26,102.00         26,102.00         26,102.00         26,102.00         26,102.00         26,102.00         26,102.00         26,102.00         26,102.00         26,102.00         26,102.00         26,102.00         26,260.00		General Conditions	66,178.00	66,178.00			66 178 ND	100 001		
Mobilization         5,250.00	Mobilization         5,250.00         5,260.00		Bonds & Permitting	26,102.00	26,102.00			26.102.00			
Sitt Fencing & Seeding         4,750.00         5,560.00         5,760.0	Sit Fencing & Seeding 4,750.00 4,750.00 62,560.00 62,560.00 62,560.00 62,560.00 62,560.00 62,560.00 62,560.00 62,560.00 53,903		Mobilization	5,250.00	5 250.00			E 0E0 00			
Grading         Grading         E2,560.00         E2,550.00         E2,550.00         E2,550.00         E2,551.00         E2,551.00         E2,551.00         E2,551.00         E2,551.00         E2,551.00         E2,551.00 <the2,551.80< th=""> <the2,551.80< th=""> <the2,55< td=""><td>Grading         Carating         Carating</td><td></td><td>Sitt Fencing &amp; Seeding</td><td>4,750.00</td><td>4.750.00</td><td></td><td></td><td>0,250.00</td><td></td><td></td><td></td></the2,55<></the2,551.80<></the2,551.80<>	Grading         Carating		Sitt Fencing & Seeding	4,750.00	4.750.00			0,250.00			
Rammed Aggregate Piers         99,688.00         99,688.00         99,688.00         99,688.00         99,688.00         99,688.00         99,688.00         99,688.00         99,688.00         99,688.00         99,688.00         99,688.00         99,688.00         99,688.00         99,688.00         99,688.00         99,688.00         97,145.00         87,145.00         87,145.00         87,145.00         87,145.00         87,145.00         87,145.00         87,145.00         87,145.00         87,145.00         96,880.00         76,930.00 <td>Rammed Aggregate Plens         99,698,00         89,698,00         91,445,00         87,171,00         87,171,00         87,171,00         87,171,00         87,171,00<td></td><td>Grading</td><td>62,560.00</td><td>62.560.00</td><td></td><td></td><td>4,730.00 62 660.00</td><td></td><td></td><td></td></td>	Rammed Aggregate Plens         99,698,00         89,698,00         91,445,00         87,171,00         87,171,00         87,171,00         87,171,00         87,171,00 <td></td> <td>Grading</td> <td>62,560.00</td> <td>62.560.00</td> <td></td> <td></td> <td>4,730.00 62 660.00</td> <td></td> <td></td> <td></td>		Grading	62,560.00	62.560.00			4,730.00 62 660.00			
Site PCC Paving         State PCC Paving         26,300.00         26,300.00         26,300.00         26,300.00         27,45.00         87,47.00         87,47.00         87,47.00         87,47.00         87,47.00         87,47.00         87,47.00         87,47.00         87,47.00         87,47.00         87,47.00         87	Site PCC Paving         Se,300.00         26,300.00         27,600.00         27,600.00         27,600.00         26,300.00		Rammed Aggregate Piers	99,698.00	00.698.00			00,000,000			
Reinforcing Steel         37,932.00         37,932.00         37,932.00         37,932.00         37,932.00         37,932.00         37,932.00         37,932.00         37,932.00         83,154.00         84,250         84,250         84,250         84,250         84,250         84,250         84,250         84,250         84,250         84,250         84,250         84,250         84,250         84,250         84,270         82,24,00         10,378.00         12,54,078         10,378.00         12,54,078	Reinforcing Steel         37,832.00         37,832.00         37,832.00         37,832.00         37,832.00         37,832.00         37,832.00         37,832.00         37,832.00         37,832.00         37,832.00         37,832.00         37,832.00         37,832.00         37,832.00         37,832.00         37,832.00         37,832.00         37,832.00         83,154.00         84,100		Site PCC Paving	26,300.00	26,300.00			00.000.85			
Building Foundations         B3, 154,00         B7, 145,00         B7,145,00         B7,145,00         B7,145,00         B7,145,00         B7,145,00         B7,145,00         B7,145,00         B7,145,00         B7,126,00         B7,126,00 <thb7,120,00< th="">         B7,126,00         <t< td=""><td>Building Foundations         83,154,00         83,154,00         87,145,00         87,175,00         87,170         87</td><td></td><td>Reinforcing Steel</td><td>37,932.00</td><td>37,932.00</td><td></td><td></td><td>37 032 00</td><td></td><td></td><td></td></t<></thb7,120,00<>	Building Foundations         83,154,00         83,154,00         87,145,00         87,175,00         87,170         87		Reinforcing Steel	37,932.00	37,932.00			37 032 00			
Building Stato On Grade         87,145,00         87,11,00         3,411,00 </td <td>Building Stab On Grade         87,145.00         87,120         7,803.00         7,803.00         2,847.00         1,754.00         1,754.00         1,754.00         1,754.00         1,754.00         1,754.00         1,754.00         1,754.00         1,754.00         1,754.00         1,754.00         1,754.00         1,754.00         1,754.00         1,754.00         1,754.00         1,754.00         1,775.00         1,754.00         1,775.00         1,754.00         1,070.00         1,754.00         1,070.00</td> <td></td> <td>Building Foundations</td> <td>83,154.00</td> <td>83,154.00</td> <td></td> <td></td> <td>83 154 00</td> <td></td> <td></td> <td></td>	Building Stab On Grade         87,145.00         87,120         7,803.00         7,803.00         2,847.00         1,754.00         1,754.00         1,754.00         1,754.00         1,754.00         1,754.00         1,754.00         1,754.00         1,754.00         1,754.00         1,754.00         1,754.00         1,754.00         1,754.00         1,754.00         1,754.00         1,754.00         1,775.00         1,754.00         1,775.00         1,754.00         1,070.00         1,754.00         1,070.00		Building Foundations	83,154.00	83,154.00			83 154 00			
Pipe Bollards         6,250.00         5,250.00         5,250.00         5,250.00           Wood Sheathings         19,643.00         19,643.00         19,643.00         19,643.00           Wood Sheathings         19,643.00         19,643.00         7,603.00         7,603.00           Steel Starts & Railings         7,603.00         7,603.00         7,603.00         7,603.00           Other Insulation         1,754.00         1,754.00         1,754.00         1,754.00           Dons Frames, Hardware         16,731.00         3,411.00         3,411.00         3,411.00           Windows         3,411.00         3,411.00         3,411.00         3,411.00         3,411.00           Windows         3,411.00         3,411.00         3,411.00         3,411.00         3,411.00         5,790.00         5,790.00         5,790.00         5,790.00         5,700.00 </td <td>Pipe Bollards         6,250.00         5,647.00         7,603.00         7,000         17,74.00         17,74.00         17,74.00         17,74.00         10,878.00         10,878.00         4,070.00         4,070.00         4,070.00         10,878.00         2,643.00         10,77.00         2,643.00         2,643.00         2,643.00         2,643.00         2,643.00         2,643.00</td> <td></td> <td>Building Slab On Grade</td> <td>87,145.00</td> <td>87,145.00</td> <td></td> <td></td> <td>87,145,00</td> <td>100.001</td> <td></td> <td></td>	Pipe Bollards         6,250.00         5,647.00         7,603.00         7,000         17,74.00         17,74.00         17,74.00         17,74.00         10,878.00         10,878.00         4,070.00         4,070.00         4,070.00         10,878.00         2,643.00         10,77.00         2,643.00         2,643.00         2,643.00         2,643.00         2,643.00         2,643.00		Building Slab On Grade	87,145.00	87,145.00			87,145,00	100.001		
Steel Stairs & Railings         19,643.00         3,643.00         7,603.00         7,764.00         1,754.00         1,754.00         1,754.00         1,754.00         1,754.00         1,754.00         1,754.00         1,754.00         1,754.00         1,754.00         1,754.00         1,776.00         1,776.00         1,776.00         1,776.00         1,776.00         1,776.00         1,000         2,647.00         1,000         2,647.00         1,776.00         1,000         2,647.00         1,000         2,647.00         1,000         2,647.00         2,647.00         2,647.00         2,647.00         2,647.00         2,647.00         2,647.00         2,770.00         2,647.00	Steel Stairs & Railings         19,643.00         7,603.00         2,647.00         1,754.00         1,757.00         2,647		Pipe Bollards	6,250.00	6,250.00			6.250.00	100.00		
Wood Sheathing & Blocking         7,603.00         7,754.00         1,754.00         1,754.00         1,754.00         1,754.00         1,754.00         1,754.00         1,754.00         1,754.00         1,754.00         3,411.00         3,410.00         4,070.00         4,07	Wood Sheathing & Blocking         7,603.00         7,60		Steel Stairs & Railings	19,643.00	19,643.00			19.643.00	100.00		
Casework         2,647.00         2,647.00         2,647.00         1,754.00         1,057.00         2,600.00         2,600.00         2,6108.00         2,6108.00         2,6108.00         2,6108.00         2,6108.00         2,6108.00         2,6108.00         2,6108.00         2,6108.00         2,6108.00         2,6108.00         2,6108.00         2,6108.00         2,6108.00         2,6108.00         2,6108.00         2,6108.00         2,6108.00         2,6108.00         2,	Casework         2,647.00         2,647.00         2,647.00         1,754.00         1,755.18.00         1,056.00         1,755.18.00         1,056.00         1,255.18.00         2,908.00         5,709.00         1,056.00         2,947.00         2,947.00         2,947.00         2,947.00         2,947.00         2,947.00         2,947.00         2,947.00         2,947.00         2,947.00         2,947.00         2,940.00 <td></td> <td>Wood Sheathing &amp; Blocking</td> <td>7,603.00</td> <td>7,603.00</td> <td></td> <td></td> <td>7 603 00</td> <td></td> <td></td> <td></td>		Wood Sheathing & Blocking	7,603.00	7,603.00			7 603 00			
Interfor	Interfor Insulation         1,754.00         1,774.00         2,411.00         3,411.00         4,070.00         4,070.00         4,070.00         4,070.00         4,070.00         4,070.00         4,070.00         4,070.00         4,070.00         4,075.01         1,055.01 </td <td></td> <td>Casework</td> <td>2,647.00</td> <td>2,647.00</td> <td></td> <td></td> <td>2,647,00</td> <td></td> <td></td> <td></td>		Casework	2,647.00	2,647.00			2,647,00			
Doors, Frames, Hardware         16,731.00         16,731.00         16,731.00         16,731.00         16,731.00         16,731.00         16,731.00         16,731.00         16,731.00         16,731.00         3,410.00         4,070.00         4,070.00	Doors, Frames, Hardware         16,731.00         16,731.00         16,731.00         16,731.00         16,731.00         16,731.00         16,731.00         16,731.00         16,731.00         16,731.00         16,731.00         16,731.00         3,411.00		nterior Insulation	1,754.00	1,754.00			1.754.00	100.00		
Windows         3,411.00         5,708.00         45,068.00         45,068.00         45,068.00         45,068.00         45,068.00         45,068.00         45,068.00         45,068.00         45,068.00         46,070.00         4,070.00         1,10,03.00         1,10,03.00	Windows         3,411.00         5,068.00         45,068.00         45,068.00         45,068.00         45,068.00         45,068.00         5,088.00         5,089.00         4,070.00         4,070.00         4,070.00         4,070.00         4,070.00         4,070.00         4,070.00         4,070.00         4,070.00         4,070.00         4,070.00         4,070.00         4,070.00         4,070.00         5,709.00         5,709.00         5,709.00         4,070.00         2,020.00         1,021.00		<b>Doors, Frames, Hardware</b>	16,731.00	16,731.00			16.731.00	100.00		
Cverthaad Doors         45,068.00         45,068.00         45,068.00         45,068.00         5,068.00         45,068.00         5,068.00         5,068.00         10,876.00         4,070.00         4,070.00         4,070.00         4,070.00         4,070.00         4,070.00         4,070.00         4,070.00         4,070.00         4,070.00         4,070.00         8,927.00         74,070.00         4,070.00         5,709.00         5,709.00         5,709.00         5,709.00         5,709.00         5,709.00         5,709.00         5,770.00         124,078.00         124,078.00         124,078.00         124,078.00         124,078.00         124,078.00         124,078.00         122,070.00         283,877.00         283,877.00         283,877.00         283,877.00         283,877.00         283,877.00         283,877.00         283,877.00         283,877.00         283,877.00         283,877.00         283,877.00         283,877.00         283,024.00	Overthead Doors         45,068.00         45,068.00         45,068.00         45,068.00         45,068.00         45,068.00         45,068.00         45,068.00         45,068.00         45,068.00         45,068.00         45,068.00         45,068.00         45,068.00         45,068.00         45,068.00         45,068.00         45,068.00         45,068.00         4,070.00         8,927.00         8,927.00         8,927.00         8,927.00         8,927.00         8,927.00         8,927.00         8,927.00         8,927.00         8,927.00         4,070.00         4,070.00         4,070.00         4,070.00         4,070.00         4,070.00         8,927.00		Nindows	3,411.00	3,411.00			3.411.00	100.00		
Steel Stud & Joist Framing         10,878.00         4,070.00         4,070.00         4,070.00         4,070.00         4,070.00         4,070.00         4,070.00         4,070.00         4,070.00         4,070.00         4,070.00         4,070.00         4,070.00         5,709.00         5,709.00         7,090.00         4,070.00         11,	Steel Stud & Joist Framing         10,878.00         10,878.00         10,878.00           Drywall         8,927.00         8,927.00         8,927.00         8,927.00           Drywall         8,927.00         8,927.00         8,927.00         8,927.00           Acoustical Cellings         4,070.00         4,070.00         4,070.00         4,070.00           Painting         8,055.00         4,075.00         8,927.00         8,927.00           Resinous Flooring         5,709.00         5,709.00         5,709.00         5,709.00           Resinous Flooring         5,709.00         5,709.00         5,709.00         1,24,078.00           PEMB Materials         155,518.00         124,078.00         124,078.00         1,24,078.00           PEMB Materials         155,518.00         124,078.00         283,877.00         283,877.00           PEMB Erection         124,078.00         124,078.00         283,877.00         283,877.00           Fine Suppression         29,988.00         283,877.00         283,877.00         283,877.00           Fine Suppression         29,988.00         283,877.00         283,877.00         283,877.00           Fine Suppression         29,988.00         283,877.00         284,078.00         283,877.00     <		Overhead Doors	45,068.00	45,068.00			45.068.00	100.00		
Drywall         8,927.00         7,700         125,518.00         125,518.00         125,518.00         125,518.00         124,078.00         125,518.00         124,078.00         124,078.00         124,078.00         124,078.00         124,078.00         124,078.00         125,518.00         125,518.00         125,518.00         125,518.00         125,518.00         125,518.00         125,518.00         125,518.00         124,078.00         124,078.00         124,078.00         124,078.00         124,078.00         124,078.00         124,078.00         124,078.00	Drywall         8,927.00         8,927.00         8,927.00         8,927.00           Acoustical Cellings         4,070.00         5,709.00         5,709.00         5,709.00         5,709.00         5,709.00         5,709.00         5,709.00         5,709.00         5,709.00         5,709.00         5,709.00         5,709.00         5,709.00         5,709.00         5,709.00         5,709.00         5,709.00         5,709.00         125,518.00         5,709.00         5,709.00         5,709.00         5,709.00         5,709.00         5,709.00         5,709.00         125,5518.00         5,709.00         125,5518.00         125,5518.00         5,709.00         124,078.00         5,709.00         124,078.00         124,078.00         124,078.00         124,078.00         124,078.00         124,078.00		Steel Stud & Joist Framing	10,878.00	10,878.00			10.878.00	100.00		
Acoustical Cellings         4,070.00         283,877.00         124,078.00         124,078.00         124,078.00         124,078.00         124,078.00         124,078.00         124,078.00         124,078.00         124,078.00         124,078.00         124,078.00         124,078.00 </td <td>Acoustical Cellings         4,070.00         4,070.00         4,070.00         4,070.00         4,070.00         4,070.00         4,070.00         4,070.00         4,070.00         4,070.00         4,070.00         4,070.00         4,070.00         4,070.00         4,070.00         4,070.00         4,070.00         4,070.00         5,709.00         125,518.00         125,518.00         125,518.00         125,518.00         125,518.00         125,518.00         125,518.00         125,518.00         125,518.00         1224,078.00         125,518.00</td> <td></td> <td>Jrywall</td> <td>8,927.00</td> <td>8,927.00</td> <td></td> <td></td> <td>R 927 00</td> <td>100.00</td> <td></td> <td></td>	Acoustical Cellings         4,070.00         4,070.00         4,070.00         4,070.00         4,070.00         4,070.00         4,070.00         4,070.00         4,070.00         4,070.00         4,070.00         4,070.00         4,070.00         4,070.00         4,070.00         4,070.00         4,070.00         4,070.00         5,709.00         125,518.00         125,518.00         125,518.00         125,518.00         125,518.00         125,518.00         125,518.00         125,518.00         125,518.00         1224,078.00         125,518.00		Jrywall	8,927.00	8,927.00			R 927 00	100.00		
Painting         4,055.00         4,055.00         4,055.00         5,709.00         5,700.00         5,709.00         5,709.00         5,709.00         5,709.00         5,709.00         5,709.00         5,709.00         5,700.00         5,700.00         5,000.00         5,000.00	Painting         4,055.00         4,055.00         4,055.00         5,709.00         283,877.00         283,224.00         283,024.00         280		Acoustical Cellings	4,070.00	4,070.00			4.070.00	100.001		
Resinous Flooring         5,709.00         5,709.00         5,709.00         5,709.00         5,709.00         5,709.00         5,709.00         5,709.00         5,709.00         5,709.00         5,709.00         5,709.00         5,709.00         5,709.00         5,709.00         5,709.00         5,709.00         155,518.00         155,518.00         155,518.00         155,518.00         155,518.00         155,518.00         124,078.00         124,00         124,00         124,00         124,00         124,00         124,00         124,00         124,00         124,00         124,00         124,00	Resinous Flooring         5,709.00         155,518.00         155,518.00         155,518.00         124,078.00         124,050.00         124,050.00         124,050.00         124,050.00         124,050.00         124,050.00         124,050.00         124,050.00         12,050.00		alinting	4,055.00	4,055.00			4.055.00	100.00		
PEMB Materials         155,518.00         155,518.00         155,518.00         155,518.00         155,518.00         155,518.00         155,518.00         155,518.00         155,518.00         155,518.00         155,518.00         155,518.00         155,518.00         155,518.00         155,518.00         155,518.00         155,518.00         155,518.00         155,518.00         124,078.00         124,026.00         124,026.00         124,026.00         124,026.00         124,026.00         124,026.00         124,026.00         124,026.00         124,026.00         124,026.00         124,026.00         124,026.00         126	PEMB Materials         155,518.00         124,078.00         124,026.00         124,026.00         124,026.00         124,026.00         124,026.00         11,125.00         11,125.00         11,125.00         11,125.00         11,125.00         11,125.00         11,125.00         11,125.00         11,125.00         12,000.00         2,000.00         2,000.00         2,000.00         2,000.00		Resinous Flooring	5,709.00	5,709.00			5 709 00	100.001		
PEMB Erection         124,078.00         124,050.00         11,125.00 <th10.00< th="">         11,125.00         11,1</th10.00<>	PEMB Erection         124,078.00         124,050.00         11,125.00         11,125.00         11,125.00         11,125.00         11,125.00         11,125.00         11,125.00         2,000.00         2,000.00         2,000.00         2,000.00         2,000.00         2,000.00         2,000.00         2,000.00         2,000.00         2,000.00         2,000.00         2,000.00         2,000.00         2,000.00         2,000.00         2,000.00         2,000.00         2,000.00		PEMB Materials	156,518,00	155,518.00			155.518.00	100.00		
Machanical         283,877.00         29,988.00         29,988.00         29,988.00         29,388.00         29,388.00         29,387.00         29,388.00         29,302.4.00         93,025.00         10,050.00         11,125.00         11,125.00         11,125.00         11,125.00	Machanical         283,877.00         29,988.00         29,988.00         29,988.00         29,988.00         29,988.00         29,302.4.00         93,024.00		EMB Erection	124,078.00	124,078.00			00.010,001			
Fire Suppression         29,988.00         29,988.00         29,988.00         29,988.00         29,988.00         29,988.00         29,988.00         29,988.00         29,988.00         33,024.00         93,024.00         00,020.00	Fire Suppression         29,988.00         29,988.00         29,988.00         29,988.00         29,988.00         29,988.00         29,988.00         29,988.00         29,988.00         29,988.00         29,988.00         29,988.00         29,988.00         29,988.00         29,988.00         29,988.00         29,988.00         29,988.00         33,024.00         93,024.00		Aechanical	283,877.00	283,877.00			283.877.00			
Electrical         93,024.00         04,050.00         11,125.00         <	Electrical         93,024.00         <		ire Suppression	29,988,00	29,988,00				100,001		
CO#1-Added Wall Liner Panel         9,965.00         0,00.00         1,1,125.00         2	CO#1-Added Wall Liner Panel         9,965.00         9,96.00         9,9		Slectrical	93,024.00	93.024.00			03 001 00	0.00		
CO#2-Water Main Revision         -1,050.00         -2,000.00<	CO#2-Water Main Revision         -1,050.00         -2,000.00<		C#1-Added Wall Liner Panel	9,965.00	9,965.00			0.065.00			
CO#3-Edgewood Dr 11,125.00 11,125.00 11,125.00 11,125.00 11,125.00 CO#4-Landscaping Credit -2,000.00 -2,000.00 CO#6-Unit Heater Credit -410.00 440.00 10 10 10 10 10 10 10 10 10 10 10 10 1	CO#3-Edgewood Dr 11,125.00 11,125.00 11,125.00 11,125.00 11,125.00 11,125.00 CO#4-Landscaping Credit -2,000.00 -2,000.00 -2,000.00 -2,000.00 -410.00 -410.00 10 10 10 10 10 10 10 10 10 10 10 10 1		C#2-Water Main Revision	-1,050.00	-1,050.00			-1 050 00			
CO#4-Landscaping Credit -2,000.00	C0#4-Landscaping Credit -2,000.00		0#3-Edgewood Dr	11,125.00	11,125.00			11 125 00			
CO#5-Unit Heater Credit -410.00 -410.00 -410.00	CO#5-Unit Heater Credit -410.00 -410.00 -410.00 -410.00		:0#4-Landscaping Credit	-2,000.00	-2.000.00			00000			
	-410.00		CO#5-Unit Heater Credit	410.00	410.00			00.000,24			

**REQUEST FOR PAYMENT DETAIL** 

Detail Page 3 of 3 Pages	Retainage Batance	040				68 17	
	Balance To Finish	ं					~
ng Date: 2	Comp						100.00
Period Ending Date: 2/28/2021	Completed And Stored To Date				5		1 329 930 00
Draw: 20051-00010	Presently Stored Materials						
Dra	Work Completed This Period				÷		
Invoice: 613029	Previously Completed Work						1.339.930.00
	Total Contract Amount						1,339,930.00
20-051 / 2020 St Dept Maint - Webster	Description						- <u>-</u>
Project: 20-05	Item ID						Totals

65 of 176



#### **MEMORANDUM**

TO: Ken Wetzler, Public Works Director Mayor and City Council

FROM :	Matt Alcazar, Project Coordinator
--------	-----------------------------------

DATE: April 12, 2021

RE: Amendment No. 10A to extend the On-Call Street Paving Specialist Agreement with Snyder & Associates

**SUMMARY:** February 6, 2017 Council approved an On-Call Street Paving Specialist Agreement with Snyder & Associates to perform On-Call Street Paving Engineering Services. Amendment No. 10A to said agreement is attached. Amendment No. 10A is to adjust Amendment No. 10 Agreement with Snyder & Associates for both phases of the Second Street Project as well as approved alternate work to be completed in 2022.

**PREVIOUS COUNCIL ACTION:** The Council approved an Agreement with the engineer to provide these On-Call Street Paving Specialist services on February 6, 2017. The Council also previously approved Amendments No. 1 thru No. 15 for ongoing construction projects.

**BACKGROUND/DISCUSSION:** Amendment No. 10A sets out to provide the design services and construction services for current and future City projects.

In December 2019, it was determined by the City to separate the Second Street Reconstruction Project into two phases, which required the design to be separated into two plan sets and bid in two separate lettings. The duration of each construction phase of the project is 1.5 construction seasons. In short, the construction timeline of the project was extended from 2 construction seasons to nearly 3 construction seasons. The bid alternate plans for reconstructing additional blocks of side streets and utilities are also contributing to the larger construction services scope.

In Amendment No. 10A, Snyder & Associates is requesting an adjustment to the original agreement for additional services. A summary of these additional services is as follows:

- a. Construction administration and observation for a third construction season.
- **b.** Bid phase services for a second bid letting.
- c. Design, plans, and permitting for the White Fox Road shoulder and slope improvements. The permitting includes a 404 permit and floodplain development permit.
- d. Permission to reallocate funds not used under the current contract for final design of Second Street and Railroad Coordination. These funds are and will be used for Right of Way Acquisition Services and Plats, and preparing the Engineering Report and Facility Plans for CDBG and SRF funding applications.

A summary of the requested adjustment in engineering and construction services is as follows:

- a. An increase of \$11,500 to current Amendment No. 10
- b. Approval of this Amendment No. 10A for \$98,800 for a third year of construction services.
- c. A total increase of \$110,300.

**FINANCIAL IMPLICATIONS:** This is part of the Second Street Reconstruction Project the City recently bonded for. All future increases will be subject to amendment approval by Council for anything additional.

**RECOMMENDATION:** The Council approve Amendment No. 10A to compensate Snyder & Associates for tasks already completed and for the 2021 Second Street Reconstruction Project this year and alternate work scheduled for 2022.

**ALTERNATIVES:** No alternatives are recommended as the work has already been completed or approved by council with the 2021 Second Street Reconstruction Project.

**PUBLIC WORKS DIRECTOR COMMENTS:** This officially provides authorization for responsibilities associated with the construction of the 2021 Second Street Reconstruction Project.

**FINANCE OFFICER COMMENTS:** The \$110,300 increase in engineering was accounted for in the current GO Bond.

#### RESOLUTION NO. 2021-

#### AUTHORIZING ENTERING INTO AMENDMENT NO. 10A TO THE ON-CALL STREET PAVING SPECIALIST AGREEMENT OF FEBRUARY 6, 2017 WITH SNYDER AND ASSOCIATES, INC., ANKENY, IOWA

WHEREAS, the City of Webster City entered into an On-Call Street Paving Specialist Agreement with Snyder and Associates, Inc., Ankeny, Iowa on February 6, 2017; and

WHEREAS, the City of Webster City now desires to enter into Amendment No.10A to said agreement to complete the 2021 Second Street Reconstruction Project with included Alternates; and

WHEREAS, the City Council and City Staff have reviewed said form of Amendment No. 10A.

NOW THEREFORE BE IT RESOLVED by the City Council of the City of Webster City, Iowa to enter into Amendment No. 10A to the On-Call Street Paving Specialist Agreement with Snyder and Associates, Inc., Ankeny, Iowa, to provide engineering services for the 2021 Second Street Reconstruction Project with included Alternates.

BE IT FURTHER RESOLVED that said Amendment No. 10A is hereby approved upon being executed by both parties.

Passed and adopted this 19th day of April, 2021.

John Hawkins, Mayor

ATTEST:

Karyl K. Bonjour, City Clerk

# WEBSTER CITY, IOWA

## AMENDMENT No. 10A TO THE AGREEMENT FOR PROFESSIONAL SERVICES FOR THE ON-CALL STREET PAVING SPECIALIST

This Amendment is to Amendment No. 10 to the Agreement for Engineering Services is made and entered into on the date hereinafter stated under City's signature, between the City of Webster City ("City"), Iowa, and Snyder & Associates, Inc. ("Professional").

For work on the On-Call Street Paving Specialist, the parties agree as follows:

- 1. **Engagement.** The City hereby engages the Professional to perform work necessary to provide all services as described in the Scope of Work in connection with this Amendment to the Contract.
- 2. Scope of Work. The Professional shall perform in a competent and professional manner, the Scope of Work as set forth in Exhibit "A" attached hereto and by reference incorporated herein.
- 3. Completion. The Professional shall commence work immediately upon receipt of a written notice from the City and complete the Scope of Work in an expeditious and professional manner as set forth in Exhibit "B" attached hereto and by reference incorporated herein.
- 4. Payment. The prices for work performed by the Professional on this Amendment shall not exceed those prices as set forth in Exhibit "C" attached hereto and by reference incorporated herein.

IN WITNESS WHEREOF, the parties hereto have executed, or caused to be executed by their duly authorized officials, this Amendment to the Agreement. All provisions of the Agreement shall remain in full force and effect.

CITY OF WEBSTER CITY, IOWA

John Hawkins, Mayor

Dated: March 1, 2021

SNYDER & ASSOCIATES. IN

Page 1 of 10

## EXHIBIT "A" SCOPE OF WORK

To accomplish the City's mission of providing quality street, alley, electric, water, wastewater, and storm water services for its customers, it owns and maintains streets and alleys with appurtenant structures, electric facilities with appurtenant structures, water treatment and distribution systems, wastewater collection and treatment systems and storm water collection systems within public rights-of-way.

The following revisions shall be made to Amendment No. 10:

#### I. GENERAL

#### Delete the following paragraph:

One plan set will be prepared for the Project. It is anticipated the bid letting for the Project will be in the fall 2019 and construction will occur in 2020 and 2021. It is anticipated the 2020 construction will comprise reconstructing Second Street between Beach Street and Prospect Street, and the 2021 construction will comprise reconstructing Second Street between the CNRR Bridge and Beach Street.

#### Replace with the following paragraph:

Two plan sets will be prepared for the Project. The bid letting for the first project phase was held on January 23, 2020, and the project is being constructed from April 2020 to approximately May 2021. The bid letting for the second project phase was held on January 21, 2021, and the project will be constructed from approximately April 2021 to July 2022. The first project phase included reconstructing Second Street between Beach Street and Prospect Street, and the second project phase includes reconstructing Second Street between the CNRR Bridge and Beach Street.

#### Delete the following paragraph:

If necessary, exhibits will be prepared for the City to acquire temporary construction easements. Right-of-way services for permanent acquisitions and obtaining railroad permits are not included within the Scope of Work, but if necessary, may be added by amendment.

#### Replace with the following paragraph:

Exhibits will be prepared for the City to acquire temporary construction easements. Right-of-way services are included for permanent easement acquisitions at the four corners of the Beach Street / Second Street intersection, and from the Hamilton County Secondary Roads facilities at the west end of the corridor. Right-of-way services include preparing acquisition plats, compensation amounts, and negotiations.

#### **II. BASIC SERVICES**

#### **Delete Section F:**

#### F. CANADIAN NATIONAL RAILWAY COMPANY COORDINATION

If necessary, the Professional will coordinate with the Canadian National Railway Company (CN) to access their property to coordinate topographic survey, and potential grading inside their property associated with placing fill or flattening the foreslopes on the south approach to the railroad overpass bridge. If necessary, the Professional will complete the CN permitting process for work on their property.

#### Add Section L:

#### L. BID PHASE SERVICES

Upon receipt of City authorization under the Final Design phase as described herein, the Professional shall perform the following services for the <u>two</u> Project bid lettings, as needed:

Construction Contract Documents - The Project will be let by the City and the Professional shall coordinate the letting and supply the necessary documents for this process. The Professional will utilize the QuestCDN electronic plan room to distribute the plans and contract documents.

Advertising - The Professional shall answer questions from potential contractors, subcontractors and suppliers, and coordinate with City staff during this phase of services.

Bidding - The Professional shall conduct a public bid letting at City Hall, and prepare the bid tabulation. The Professional shall attend the City Council meeting and make recommendations to the City regarding the awarding of the construction contract to the lowest qualified bidder. A contract and bonds with bid information will be prepared by the Professional for execution by the City and the contractor.

#### Add Section M:

#### M. RIGHT-OF-WAY ACQUISITION AND PLATS

The Professional will prepare five (5) acquisition plats, and one hundred and thirty-one (131) temporary easement exhibits with descriptions. If the City concurs additional acquisition plats are necessary then the Professional shall prepare these at a prorated cost.

The Professional will perform Acquisition Services on an anticipated five (5) parcels.

The Professional will provide State of Iowa licensed real estate agents who will negotiate and endeavor to acquire for the City all of the necessary easements and/or real property parcels as needed for the Project. Mary Ann Carnock is an employee of the Professional, and is a State of Iowa licensed real estate sales person with SNYDER & ASSOCIATES RIGHT-OF-WAY SERVICES, LLC, Ankeny, Iowa, a State of Iowa licensed real estate broker and a wholly owned subsidiary of Professional. Mary Ann Carnock will be designated as "Appointed Agent" and will represent the City in a "Buyer Exclusive Agency" capacity in all matters pertaining to the negotiation and acquisition of easements and/or real property for said Project. City does hereby request Appointed Agent to select, prepare, and complete form documents for use incident as to a residential real estate transaction of four units or less. Such documents shall be limited to: (1) purchase offers or purchase agreements, provided the parties are given written notice that these are binding legal documents and competent legal advice should be sought before signing; (2) groundwater hazard statements; and (3) declaration of value forms.

City and Professional acknowledge and agree that the Appointed Agent is required to adhere to Federal and State of Iowa statutes; the rules of the Supreme Court of Iowa as they may pertain to real estate agents; the rules and regulations promulgated by the Iowa Real Estate Commission; and, the Iowa Administrative Rules and Regulations in regards to real estate agents' conduct, responsibilities, and duties. Said statutes, rules, and regulations will supersede and be paramount to any provision contained herein, anything to the contrary notwithstanding.

IN REGARDS TO Acquisitions, the Professional will:

- a. Attend initial project meetings with the representatives of City to establish lines of communication regarding elements of the scope and schedule and to set property acquisition parameters for the Project.
- b. Complete a parcel file for each property involved with the Project in accordance with the needs of City and/or the Project requirements.
- c. Prepare legal descriptions and acquisition plats for each easement and/or fee title acquisition, if requested by City.
- d. Use acquisition forms and documents provided by City or prepare acquisition documents under the direction, review, and approval of the City's legal department. Acquisition documents may include, but not be limited to: (1) Offer to Purchase, (2) 10-day waiver, (3) real estate purchase agreement, (4) Easements, (5) Warranty Deed, (6) title clearing documents as directed by City's attorney, and (7) release of tenant interest and leasehold claims.
- e. Make (through the Appointed Agent) personal and private contacts with each property owner and tenant (the Parties) or their representative to explain the effect of the acquisition, answer questions, present a written offer, and consider counter offers and to make approved offers for administrative settlements. Non-resident property owners will be contacted by certified or registered mail or by U.P.S.
- f. Make a good faith effort to acquire the necessary property within 90 days after a written offer has been submitted to the owner and tenant. Negotiations will be considered complete upon occurrence of one of the following: (1) the parties accept the offer, (2) the parties accept an administrative settlement, (3) the parties fail or refuse to accept the offer or administrative settlement, and/or (4) in the judgment of the Professional, negotiations have reached an impasse.

Notify the City of every parcel on which negotiations have reached an impasse or which cannot be acquired by negotiated Agreement at the completion of the negotiations phase of the work. If the City is to condemn, the Professional will deliver as much of the file to the City as is necessary for the City's condemnation attorneys to begin preparation for the condemnation of the parcel. The City will provide written notice to the parties that the parcel is being prepared for condemnation. The Professional, when notified in writing by the City, will continue in an attempt to negotiate an Agreement after notice has been sent that condemnation is being prepared, but before notice of condemnation has been served. Once notice of condemnation has been served, negotiations will cease unless requested by City to continue as additional services.

CITY'S RESPONSIBILITIES. City will be responsible for and will provide the following, in a timely manner:

- a. Provide all licenses, permits, and government or agency approvals that may be necessary to complete acquisitions for the Project.
- b. Provide all necessary forms and/or documents to complete each acquisition and/or provide the services City's attorney to supervise, review, and approve any and all legal documents prepared by the Professional.
- c. Make interim and final decisions utilizing information supplied by the Professional.
- d. Process Council Roll Calls/Requisitions.
- e. Perform the following task for closings: Provide title opinions; prepare and distribute proceed checks to owners and tenants; prepare closing statements; prepare 1099 tax forms; update abstracts; record all pertinent documents.

#### Add Section N:

#### N. PRELIMINARY ENGINEERING REPORT AND FACILITY PLAN

The City is interested in making improvements to their public water and sewer systems. The City is also interested in applying for a Community Development Block Grant (CDBG) and a Drinking Water State Revolving Fund (DWSRF) or a Clean Water State Revolving Fund (CWSRF) to fund their improvements. Part of this process involves preparing a Preliminary Engineering Report and a Facility Plan. To prepare these reports, the Professional will work with the City and its operator to assess the water and sewer systems to determine system needs, assist the City with selecting potential projects, determine project priority, and provide cost estimates for each of the selected projects. The Professional will then compile the information into a Preliminary Engineering Report and a Facility Plan.

#### Add Section O:

#### O. WHITE FOX ROAD SHOULDER AND SLOPE IMPROVEMENTS

The City is interested in making safety improvements along the east side of White Fox Road from Jane Young Road north approximately 750-ft. These safety improvements include widening the shoulder to 6-ft, improving the foreslope grade to meet clearzone requirements based on the road classification and traffic volumes, and removing obstacles within the clearzone. The design will include a grading plan, typical section, tree clearing limits, ROW acquisition exhibit, cross sections, and surface restoration plan. A floodplain permit and wetland delineation report are also required and will be completed as part of this work.

Wetland Delineation - The Professional will provide Wetland Delineation for the White Fox Road improvements for the southern area. The Wetland Delineation will determine the upper boundaries of wetland areas at the site. One on-site visit will be performed during the growing season to gather data pertaining to wetland vegetation, wetland hydrology, and hydric soils. The upper boundary of each wetland will be surveyed. Field work will be conducted in accordance with procedures outlined in the 1987 U.S. Army Corps of Engineers Wetland Delineation Manual and Midwest Supplement. The Professional will provide copies of the wetland delineation report.

Section 404 Permit - The Professional will prepare a joint application for City signature. The Professional will act as the authorized agent and correspond directly with the U.S. Army Corps of Engineers to obtain a nationwide permit for the project.

Floodplain Development Permit – The Professional will prepare and submit a Floodplain Development permit application to the Iowa DNR and a local permitting community (Webster City). Permit application is for fill work within the floodway fringe and does not include hydraulic modeling.

# EXHIBIT "A"

# Add the following information to Exhibit "B" for the 2021 Second Street Reconstruction Project:

The parties anticipate that all design work pursuant to this agreement shall be completed to facilitate a winter 2021 bid letting. The contractor will commence work between April and May 2021, and construction is anticipated to be completed in the summer of 2022.

The anticipated schedule for the 2021 Second Street Reconstruction Project is as follows:

<u>Task</u>	<b>Completion Date</b>
PMT Meeting #6	October 15, 2020
Submit Check Plans (90%)	December 9, 2020
PMT Mtg #7 to review Check Plans	December 9, 2020
Complete Final Plans and Contract Docs	December 21, 2020
City Council set Letting and Hearing Dates	December 21, 2020
Bid Letting	January 21, 2021
Memo – Engineer Letter of Recommendation	January 25, 2021
City Council Review Bids Received / Contract Award	February 1, 2021
Preconstruction Meeting	April 2021

Preconstruction Meeting	April 2021
Start Construction	April 2021
End Construction	July 2022

#### Replace Exhibit "C" with this updated Exhibit "C":

### EXHIBIT "C" PAYMENT

#### **COMPENSATION**

Below is a table summarizing the Professional's fees for the Scope of Services outlined in this Exhibit "A". Fees will be invoiced and paid on an hourly rate plus expenses basis not to exceed amount and rates will be accrued in accordance with the Professional's 2020-2021 Standard Fee Schedule contained in Exhibit "D" of this Amendment No. 10A to the Agreement for Professional Services.

BASIC SERVICES	Original mendment No. 10	nendment No. 10A
Project Administration	\$ 49,500	\$ 49,500
Preliminary Survey	\$ 49,900	\$ 49,900
Traffic Study	\$ 12,400	\$ 12,400
Phase I Environmental Site Assessment	\$ 3,200	\$ 3,200
Geotechnical Engineering Services	\$ 14,900	\$ 14,900
Utility Potholing, 1-day of service	\$ 3,600	\$ -
Public Engagement	\$ 15,600	\$ 15,600
CN Railway Company Coordination	\$ 4,800	\$ -
Preliminary Design and Plans	\$ 192,700	\$ 192,700
Final Design and Plans	\$ 232,900	\$ 190,900
Bid Letting Services (One Bid Letting)	\$ 4,800	\$ 4,800
Bid Letting Services (Second Bid Letting)	\$ -	\$ 4,800
ROW Acquisition and Plats	\$ -	\$ 12,000
Facility Plan	\$ -	\$ 15,000
Preliminary Engineering Report	\$ -	\$ 15,000
White Fox Road Shoulder and Slope Improvements	\$ -	\$ 9,400
Wetland Delineation and Report	\$ -	\$ 2,800
Section 404 Permit	\$ -	\$ 1,400
Floodplain Development Permit	\$ -	\$ 1,500
Subtotal =	\$ 584,300	\$ 595,800
Subtotal for Amendment No. 10A =	\$ 11,500	

CONSTRUCTION SERVICES	A	Original mendment No. 10		nendment No. 10A
Construction Administration (2020-2021)	\$	76,100	\$	56,800
Construction Observation (2020-2021)	\$	337,600	\$	205,000
Construction Staking (2020-2021)	\$	112,000	\$	56,000
Record Drawings	\$	8,000	S	4,000
Monument Preservation Survey	\$	6,100	\$	3,050
Subtotal (2020-2021) =	\$	539,800	\$	324,850
<b>Construction Administration (2021-2022)</b>	\$	· .	\$	55,100
Construction Observation (2021-2022)	\$	-	Š	200,600
Construction Staking (2021-2022)	\$	-	Ŝ	51,000
Record Drawings (2021-2022)	\$	-	Ŝ	4,000
Monument Preservation Survey (2021-2022)	\$		\$	3,050
Subtotal (2021 – 2022) =	\$	-	\$	313,750
Total =	\$	539,800	\$	638,600
Subtotal for Amendment No. 10A =	\$	- 98,800 -		
Total for Amendment No. 10A =	\$	110,300		

Page 9 of 10

2

# EXHIBIT "D"

# SNYDER & ASSOCIATES, INC. 2021-22 STANDARD FEE SCHEDULE

Billing Classification/Level	Billin	ng Rate
Prof	essional	
Engineer, Landscape Architect, Land	l Surveyor, GIS, Environi	mental Scientist
Project Manager, Planner, Rig		
Principal II	\$220.00	/hour
Principal I	\$209.00	/hour
Senior	\$190.00	/hour
VIII	\$174.00	/hour
VII	\$165.00	/hour
VI	\$157.00	/hour
V	\$146.00	/hour
IV	\$136.00	/hour
III	\$124.00	/hour
II	\$112.00	/hour
I	\$99.00	/hour
Тес	hnical	
CADD, Survey, Co.	nstruction Observation	
Lead	\$133.00	/hour
Senior	\$127.00	/hour
VIII	\$118.00	/hour
VII	\$109.00	/hour
VI	\$98.00	/hour
V	\$88.00	/hour
IV	\$80.00	/hour
III	\$72.00	/hour
п	\$66.00	/hour
I	\$58.00	/hour
Admir	nistrative	
11	\$68.00	/hour
I	\$56.00	/hour
Reimb	ursables	
Mileage	current IRS	standard rate
Outside Services	As In	voiced



IOWA | MISSOURI | NEBRASKA | SOUTH DAKOTA | WISCONSIN

February 25, 2021

Ken Wetzler Public Works Director 400 Second Street P.O. Box 217 Webster City, Iowa 50595

RE: AMENDMENT NO. 10A (DRAFT) – ADDITIONAL SERVICES FOR 2021 SECOND STREET RECONSTRUCTION PROJECT

Dear Ken:

For your review please find the attached draft of Amendment No. 10A to Amendment No. 10 for the Second Street Reconstruction Project. Amendment No. 10 was approved on May 6, 2019, and included design and construction services for the Second Street Reconstruction Project. The original scope in Amendment No. 10 included preparing one plan set for one bid letting for one project to be constructed within two construction seasons.

However, in December 2019 it was determined by the City to separate the project into two phases, which required the design to be separated into two plan sets and bid in two separate lettings. The duration of each construction phase of the project is 1.5 construction seasons. In short, the construction timeline of the project was extended from 2 construction seasons to nearly 3 construction seasons. The bid alternate plans for reconstructing additional blocks of side streets and utilities are also contributing to the larger construction services scope.

In Amendment No. 10A, we are requesting an adjustment to the original contract for additional services. A summary of these additional services are as follows:

- a. Construction administration and observation for a third construction season.
- b. Bid phase services for a second bid letting.
- c. Design, plans, and permitting for the White Fox Road shoulder and slope improvements. The permitting includes a 404 permit and floodplain development permit.
- d. Permission to reallocate funds not used under the current contract for final design of Second Street and Railroad Coordination. These funds are and will be used for Right of Way Acquisition Services and Plats, and preparing the Engineering Report and Facility Plans for CDBG and SRF funding applications.

2727 SW SNYDER BOULEVARD | P.O. BOX 1159 | ANKENY, IA 50023-0974 P: 515-964-2020 | F: 515-964-7938 | SNYDER-ASSOCIATES.COM Ken Wetzler Public Works Director February 25, 2021 Page 2 of 2

A summary of the requested adjustment in engineering and construction services are as follows:

- a. An increase of \$11,500 to current Amendment No. 10.
- b. Approval of this Amendment No. 10A for \$98,800 for a third year of construction services.
- c. A total increase of \$110,300.

Please feel free to contact me to discuss any of this information and if you have any questions.

Sincerely,

**SNYDER & ASSOCIATES, INC.** 

John W. Haldeman, P.E. Project Manager

Enclosure

cc: Matt Alcazar, Project Coordinator, City of Webster City Paul Jacobson, P.E., Snyder & Associates, Inc.



**MEMORANDUM** 

- TO: Ken Wetzler, Public Works Director Mayor and City Council
- FROM : Matt Alcazar, Project Coordinator

DATE: April 13, 2021

RE: Amendment No. 16 for the 2021 HMA Street Improvement Project

**SUMMARY:** February 6, 2017 Council approved an On-Call Street Paving Specialist Agreement with Snyder & Associates to perform On-Call Paving Engineering. Amendment No. 16 to said agreement is attached. Amendment No. 16 is for the 2021 HMA Street Improvement Project.

**PREVIOUS COUNCIL ACTION:** The Council approved an Agreement with the engineer to provide these On-Call Street Paving Specialist services on February 6, 2017. The Council also previously approved Amendments No.1 thru No. 15 for ongoing construction projects.

BACKGROUND/DISCUSSION: Amendment No. 16 sets out to provide for the following:

2021 HMA STREET IMPROVEMENTS PROJECT

This Scope of Services is for the preliminary and final design, topographic survey, limited utility coordination, plan preparation, contract documents, bid assistance services, and construction services for HMA Street and Parking Lot Improvements within the City of Webster City at the following locations:

- 1. Betsy Lane from Beach Street to Sunset Drive;
- 2. Seneca Street from Pleasant Street to Bank Street;
- 3. Betsy Lane Water Main Replacement; and,

4. Parking Lot Reconstruction at the 400 block of First Street, also known as the "City Hall Parking Lot".

FINANCIAL IMPLICATIONS: This amendment does increase current spending obligations by a not to exceed amount of \$162,800.00. This is needed to complete the 2021 HMA Street Improvement Project.

**RECOMMENDATION:** It is recommended that Council approve Amendment No. 16 to extend the current Agreement with Snyder & Associates for the 2021 HMA Street Improvement Project.

**ALTERNATIVES:** Council could choose to remove individual repair locations (1 thru 4) or delay the project or cancel this project.

**PUBLIC WORKS DIRECTOR COMMENTS:** This is the first step in proceeding with the 2021 HMA Street Improvement Project.

## FINANCE DIRECTOR COMMENTS:

The engineer estimate including engineering costs for each are:

- 1. Betsy Lane from Beach to Sunset \$207,835.55 LOSST
- 2. Seneca Street from Pleasant to Bank \$534,240 LOSST
- 3. Betsy Lane from Beach to Sunset Watermain Portion \$231,002.45 Water Fund
- 4. Parking Lot at 400 First Street \$132,300 General Fund/Bond Proceeds from 2021A GO Bond

The available balance to spend from the 2021A GO Bond after deducting the police radio and the parking lot at 500 1<sup>st</sup> St is \$1,371,998.47.

# RESOLUTION NO. 2021 - \_\_\_\_

# APPROVING AMENDMENT NO. 16 TO THE ON-CALL STREET PAVING SPECIALIST AGREEMENT FOR PROFESSIONAL SERVICES WITH SNYDER & ASSOCIATES, INC., ANKENY, IOWA

WHEREAS, on February 6, 2017, the City of Webster City did enter into an On-Call Street Paving Specialist Agreement with Snyder & Associates, Inc., Ankeny, Iowa; and,

WHEREAS, the City of Webster City now desires to extend these professional services with Snyder & Associates, Inc., Ankeny, Iowa; and,

WHEREAS, Amendment No. 16 has been prepared to provide for the professional services to complete the 2021 HMA Street Improvement Project; and,

WHEREAS, the City Council of the City of Webster City, and City Staff have reviewed said Amendment No. 16.

**NOW THEREFORE BE IT RESOLVED**, by the City Council of the City of Webster City, Iowa that Amendment No. 16 to the On-Call Street Paving Specialist Agreement with Snyder & Associates, Inc., Ankeny, Iowa, as described above and attached hereto is hereby approved.

**BE IT FURTHER RESOLVED** that said Amendment No. 16 is hereby approved upon being executed by both parties.

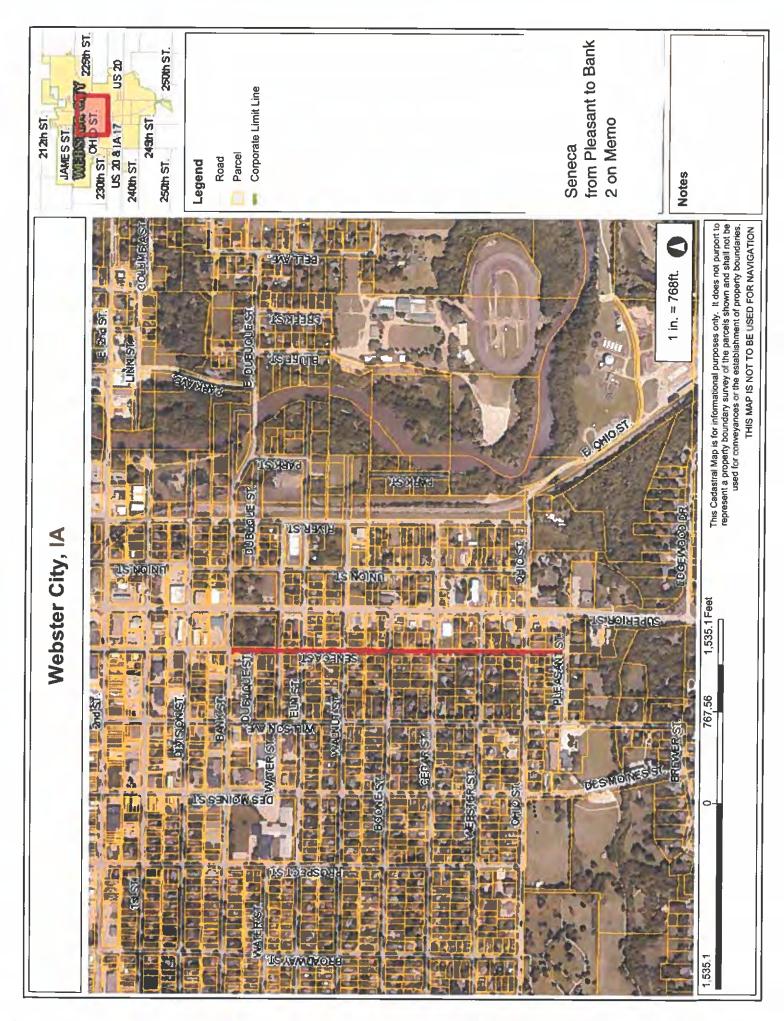
Passed and adopted this 19th day of April, 2021.

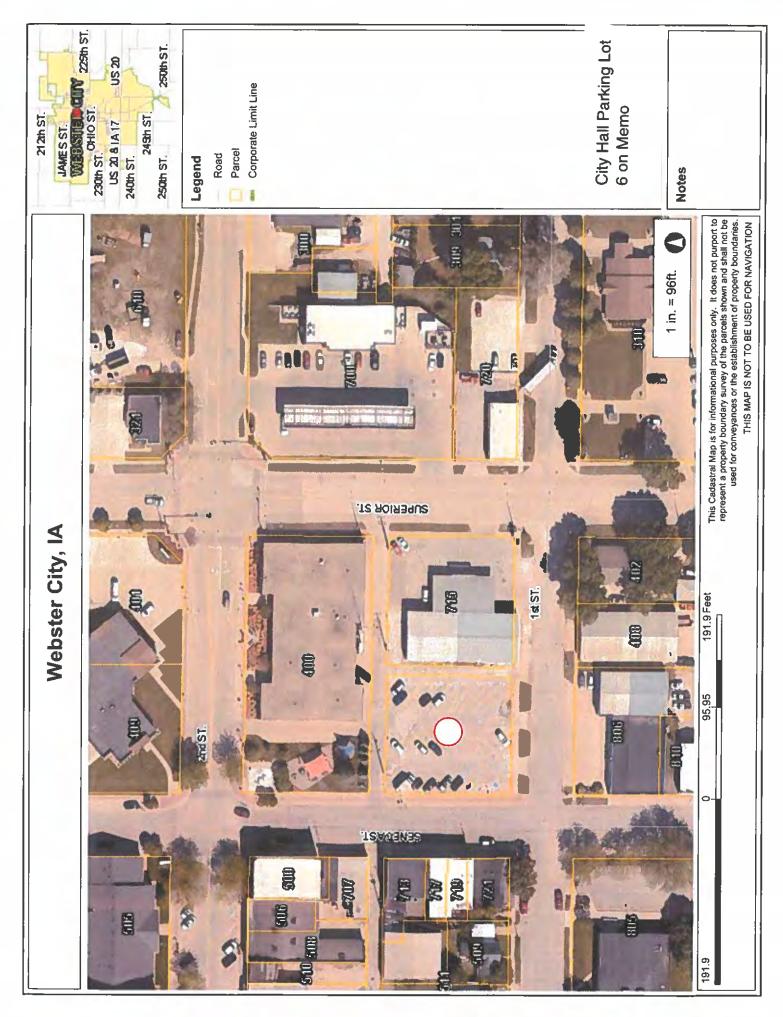
John Hawkins, Mayor

ATTEST:

Karyl K. Bonjour, City Clerk







# WEBSTER CITY, IOWA AMENDMENT NO. 16 TO THE AGREEMENT FOR PROFESSIONAL SERVICES FOR THE ON-CALL STREET PAVING SPECIALIST

This Amendment to the Agreement for Engineering Services is made and entered into on the date hereinafter stated under City's signature, between the City of Webster City ("City"), Iowa, and Snyder & Associates, Inc. ("Professional").

For work on the On-Call Street Paving Specialist, the parties agree as follows:

- 1. **Engagement.** The City hereby engages the Professional to perform work necessary to provide all services as described in the Scope of Work in connection with this Amendment to the Contract.
- 2. Scope of Work. The Professional shall perform in a competent and professional manner, the Scope of Work as set forth in Exhibit "A" attached hereto and by reference incorporated herein.
- 3. **Completion.** The Professional shall commence work immediately upon receipt of a written notice from the City and complete the Scope of Work in an expeditious and professional manner as set forth in **Exhibit "B**" attached hereto and by reference incorporated herein.
- 4. **Payment.** The prices for work performed by the Professional on this Amendment shall not exceed those prices as set forth in **Exhibit** "C" attached hereto and by reference incorporated herein.
- 5. Fee Schedule. Billing rates for work performed under this Agreement shall be in accordance with Exhibit "D".
- 6. **Project Location Maps.** Project location maps depicting the limits and Scope of Work are included in this Agreement as **Exhibit "E"**.

IN WITNESS WHEREOF, the parties hereto have executed, or caused to be executed by their duly authorized officials, this Amendment to the Agreement. All provisions of the Agreement shall remain in full force and effect.

#### CITY OF WEBSTER CITY, IOWA

John Hawkins, Mayor

Dated: April 19, 2021

SNYDER & ASSOCIATES, INC.

#### EXHIBIT "A"

#### **SCOPE OF WORK**

To accomplish the City's mission of providing quality street, alley, electric, water, wastewater, and storm water services for its customers, it owns and maintains streets and alleys with appurtenant structures, electric facilities with appurtenant structures, water treatment and distribution systems, wastewater collection and treatment systems and storm water collection systems within public rights-of-way.

#### I. GENERAL

#### 2021 HMA STREET IMPROVEMENTS PROJECT

This Scope of Services is for the preliminary and final design, topographic survey, limited utility coordination, plan preparation, contract documents, bid assistance services, and construction services for HMA Street and Parking Lot Improvements within the City of Webster City at six locations:

- 1. Betsy Lane from Beach Street to Sunset Drive;
- 2. Seneca Street from Pleasant Street to Bank Street;
- 3. Parking Lot Reconstruction at 718 First Street, also known as the "Freeman Journal Parking Lot";
- 4. Parking Lot Improvements at the City Maintenance Shop area located at 100 E. Ohio Street;
- 5. Betsy Lane Water Main Replacement; and,
- 6. Parking Lot Reconstruction at the 400 block of 1<sup>st</sup>, also known as the "City Hall Parking Lot".

The project includes full-depth patching, curb and gutter replacement, ADA ramp compliance improvements at locations required by Federal regulation, surface drainage improvements, traffic control and staging plans, and utility fixture adjustments. Pavement marking plan is anticipated for Locations 3 and 6.

The project limits for the Betsy Lane Water Main Replacement are from Beach Street to Sunset Drive. Replacement includes new valves, hydrants, and connection of existing residential services. The project includes sidewalk, driveway and ADA ramp restoration, along with surface restoration, for areas impacted by the project improvements. The project does not include water service replacement.

The staging plan will maintain access to residences and businesses during construction. It is anticipated detour routing will not be required.

The Professional will prepare staging provisions to maintain the water service to all homes during the construction, and disinfection period. It is the concept to provide a temporary water system to limit pavement replacement.

The scope of the project will be adjusted to meet the City's available budget. Locations 3 and 6 will be bid as alternates.

Refer to Exhibit E for locations, limits, and scope details.

One plan set will be prepared for the project. It is anticipated the bid letting for the project will be in the summer of 2021 and construction will occur in 2021 and 2022.

The project scope does not include the acquisition of temporary or permanent easement plats, exhibits, or acquisitions.

#### II. BASIC SERVICES

The following basic services will be provided where applicable.

#### A. PROJECT DEVELOPMENT

An initial project meeting will be held with the representatives of the City to establish lines of communication regarding elements of the scope and schedule, set design parameters for the project, and review replacement locations. One additional meeting will be held for the purpose of reviewing design, and reviewing budget considerations as the project progresses.

#### **B. PROJECT ADMINISTRATION**

For the duration of the project, the Professional will confer with the City for the purpose of accomplishing the following:

- 1. Necessary project coordination efforts by the Professional to assure proper integration of participation levels from the Professional's staff, and the City.
- 2. The Professional shall work with the City to develop a schedule for the project. Anticipated preliminary schedules are outlined in Exhibit "B".
- 3. The Professional will provide to the City a monthly project status report. This written report will be submitted in such a way that is suitable for the use as a City Council information item. Accompanying this report at monthly intervals, the Professional will submit a certified invoice for allowable cost incurred for the performance of the project agreement. Invoice statements will be based on actual cost incurred by the Professional per invoice period. All invoices will be documented, detailing the work performed by the Professional during the invoice period.

#### C. PRELIMINARY SURVEY

For the 2021 HMA Street Improvements Project, the Professional will complete a limited topographic survey of the project corridor to gather necessary information for design and plan preparation. The topographic survey will be limited to information needed to design ADA ramps, possible Cedar Street intersection reconstruction, and to design the parking lots and maintenance yard to lines and grades that provide adequate drainage. The survey will be reduced to prepare a base map and digital terrain model. Typical information gathered will include existing roadway centerlines and profiles, location of existing features, spot elevations, and utility locations, including elevations as required. Topographic survey will include primarily the specific features listed above. Boundary retracement surveys will not be performed.

For the Location 5. Betsy Lane Water Main Replacement, the Professional will complete a detailed topographic survey of the project corridor, south side of the road only from curb to rightof-way line, and impacted features, to gather necessary information for design and plan preparation. The survey will be reduced to prepare a base map and digital terrain model. Typical information gathered will include location of existing features, spot elevations, and utility locations, including elevations as required. Topographic survey will include the project limits. Boundary retracement surveys will not be performed to establish property corner locations. The utility portion of the survey shall be created using the field survey and information provided to the Professional from the utility owners by either existing record and or physical field locates. The Professional shall make a diligent attempt to make an accurate representation of underground utilities, vaults and related items but no guarantee can be made as to the condition or location horizontally or vertically between each structure. This portion of the topographic survey would constitute a level "C" utility survey as outlined by the Subsurface Utility Engineering profession. Additional work may be required to upgrade to level "B" or better during advanced states of design and that work would be considered extra services as outlined in Section IV - Additional Services.

#### D. DESIGN, PLANS, AND CONTRACT DOCUMENTS

The Professional will design and prepare plan documents for review, comment, and coordination. The plans will address significant project features such as project limits, patch locations and limits, milling limits, utility fixture adjustment locations, parking lot grading, parking lot pavement marking layouts, pavement, water main alignment and grade, traffic control, and other design issues that would affect the limits of construction.

Pavement coring services have been included to establish existing pavement depths on Betsy Lane and Seneca Street only. Geotechnical Services are not included in the design scope.

Water main design will be based on SUDAS 2019 Design Standards. Pavement design will be based on client direction, with pavement life estimated by ESALs.

The Professional will prepare plans for bidding in accordance with the City's process. Plan sets will include construction details, layout information, tabulations, and quantities. Production will include submittal of final plans, and contract documents for review and approval. All plans will be created on bond paper, with an 11" x 17" size. Final Plans will be certified by a Licensed Professional Engineer, licensed in the State of Iowa.

This project will be let by the City and the Professional shall supply the necessary documents for this process. The Professional shall prepare the final special provisions to be included in the contract documents. Also included in the special provisions will be working day and liquidated damage requirements and project related information for the NPDES permit requirements, when applicable.

The Professional will obtain all required permits from the Iowa Department of Natural Resources. Permit fees will be reimbursed by the City to the Professional.

The Professional will prepare final cost opinion based on the final plans. Opinions of probable construction cost prepared by the Professional represent the best judgment of a design professional familiar with the construction industry. It is recognized, however that the Professional has no control over the cost of labor, materials or equipment over the contractor's methods of determining bid prices, or over the competitive bidding or market conditions. Accordingly, the Professional does not guarantee that any actual cost will not vary from any cost opinion prepared by the Professional.

One PMT meeting is included and anticipated to combine the review of all six locations.

# E. ACQUISITION PLATS, EASEMENT PLATS, AND TEMPORARY CONSTRUCTION EASEMENT EXHIBITS

These services are not anticipated. Required services will be considered as additional services.

#### F. PUBLIC PARTICIPATION

Public participation meetings are not included in this Scope of Services. The Professional will prepare Public Information Letters for the residents and businesses impacted by the projects to be mailed after the first PMT meeting and prior to construction start of the project.

A summary of the anticipated Engineering Services for the project designs are as follows:

- 1. 2021 HMA Street Improvements Project (includes Betsy Lane Water Main Replacement)
  - a. HMA street and parking lot layouts.
  - b. Water main and appurtenances layout.
  - c. Traffic Control Plan.
  - d. Pavement cores.
  - e. Pavement Design Life Estimates.
  - f. Project quantities for bidding.
  - g. Generation for Check Plans for review by the City.
  - h. Generation of Final Construction Plans based on City input.
  - i. Generate Project Contract Documents.
  - j. Iowa DNR Water Main Permit.
  - k. Iowa DNR NPDES General Permit No. 2, if required.
  - I. Cost Estimate.

#### III. CONSTRUCTION SERVICES

#### A. CONSTRUCTION ADMINISTRATION

Upon award of the initial construction contracts, the Professional shall perform the following administrative services during construction of each project:

- 1. During the construction phases, the Professional shall specify the testing of materials and administrative procedures as per the City's requirements and as directed by the Professional.
- 2. Preconstruction Conferences The Professional shall arrange and conduct a preconstruction conference with the contractor and City, to review the contract requirements, details of construction, utility conflicts, and work schedule prior to construction.
- 3. Site Observation The Professional shall visit the construction site, at such times and with such frequency deemed necessary to (a) observe the progress and (b) determine if the results of the construction work substantially conforms to the drawings and specifications in the Construction Documents.
- 4. Contractor Payment Requests The Professional shall review the requests of the contractor for progress payments and shall approve a request, based on site observations, which authorizes payments and is a declaration that the contractor's work has progressed to the point indicated.

- 5. Notification of Nonconformance The Professional shall notify the City of any known work which does not conform to the construction contract, make recommendations to the City for the correction of nonconforming work and, at the request of the City, see that these recommendations are implemented by the contractor.
- 6. Shop Drawings The Professional shall review shop drawings and other submissions of the contractor for general compliance with the construction contract.
- 7. Change Orders The Professional shall prepare change orders for approval of the City.
- 8. Substantially Complete and Final Site Observation The Professional shall perform a site observation to determine if the project is substantially complete according to the plans and specifications and make recommendation on final payment for each construction phase.
- 9. During the Construction Services Phase, the Project Manager shall confer with the City to report project status. A written progress report shall be submitted and written in such a way that it is suitable for use as a City Council information item.
- 10. If the contractor exceeds the estimated working days in completing construction of the project for any of the project lettings, or if change orders or project additions require additional working days, the Professional will be compensated for administration and observation services based on established hourly rates and fixed expenses, as agreed and amended by the parties to this Agreement.
- 11. Final Acceptance It is understood that the City will accept any portion of the projects only after recommendation by the Professional. Final acceptance of the projects by the City shall not be deemed to release the contractor from responsibility for insuring that the work is done in a good and workmanlike manner, free of defects in materials and workmanship nor the Professional for liability of design.

#### **B. CONSTRUCTION OBSERVATION**

The Professional will provide one or more Resident Engineer or Resident Construction Observer for the projects as required during the construction phases. If the contractor requests a waiver of any provisions of the plans and specifications, the Professional will make a recommendation on the request to the City for their determination. No waiver shall be granted if such waiver would serve to reduce the quality of the final product. The City shall never be deemed to have authorized the Professional to consent to the use of defective workmanship or materials. The Construction Observer will give guidance to the project during the construction periods, including the following:

- 1. Setting and/or checking of lines and grades required during construction.
- 2. Observation of the work for general compliance with plans and specifications.
- 3. Keep a record or log of contractor's activities throughout construction, including notation on the nature and cost of any extra work or changes ordered during construction.

- 4. Resident Services provide the City with representation at the job site during the construction phases of the project, which results in increasing the probability that the project will be constructed in substantial compliance with the plans and specifications, and Contract Documents. However, such Resident Services do not guarantee the contractor's performance. Resident services do not include responsibility for construction means, controls, techniques, sequences, procedures, or safety.
- 5. The Resident Engineer or Construction Observer shall coordinate the acceptance testing and monitoring according to City requirements. Concrete field air and slump tests required will be completed by the Resident Engineer or Construction Observer. Moisture and density control tests will be required by the contractor. Assurance sampling, testing and source inspection required is not expected to be provided by the Professional. All material testing and inspection shall be provided either by the Professional or by the contractor with review for acceptance or denial by the Professional.

#### C. CONSTRUCTION SURVEY

The Professional shall perform the following Construction Survey for the 2021 HMA Street Improvements (includes the Betsy Lane Water Main Replacement) as specified in 2021 Iowa SUDAS Standard Specifications Division 11 Section 11,010 excluding monument preservation survey. Monument preservation survey, if required, will be by amendment.

#### D. RECORD DRAWINGS

Record Documents – The Professional shall furnish reproducible record documents for the Betsy Lane Water Main Replacement Project. Such as-builts may contain a waiver of liability phrase in regard to unknown changes made by the contractor without City/Professional approval. All material testing and inspection shall be provided either by the Professional or the construction contractor with review for acceptance or denial by Professional.

#### **IV. ADDITIONAL SERVICES**

The following items shall be considered additional services and are not included within the Scope of Work. These items are listed to further assist with clarity of project scope as well as provide a listing of services, which the Professional could perform upon request.

- 1. Assessment Plats and Schedules other than specified.
- 2. Easement Plats and/or Acquisition Plats other than specified.
- 3. Right-of-way Services other than specified.
- 4. Submittal fees and/or permit fees to any and all regulatory agencies.
- 5. Subsurface utility investigation.
- 6. Franchise utility services, such as electrical, telephone, fiber optic, and gas services.
- 7. Client requested major revisions.
- 8. Environmental Services not detailed herein.
- 9. Deleterious Materials Testing.
- 10. As-built documents other than specified.
- 11. Monument Preservation Survey.

All work is on an "as needed" basis and work on each project shall be as directed by the City. Costs for each project assigned shall be negotiated as 'lump sum,' 'not to exceed,' or performed on a 'time and materials' basis, as mutually agreed and detailed in Exhibit "C".

Responsible persons assigned to this project shall be:

City – Ken Wetzler Professional – John Haldeman, Paul Jacobson

#### EXHIBIT "B"

#### COMPLETION

Professional shall commence work immediately upon receipt of a written Notice to Proceed from the City, and shall complete all phases of the Scope of Work as expeditiously as is consistent with professional skill and care and the orderly progress of the Work in a timely manner.

#### A. 2021 HMA STREET IMPROVEMENTS PROJECT

The parties anticipate that all design work pursuant to this Agreement shall be completed to facilitate a late summer/early fall 2021 bid letting. The contractor will be permitted a flexible schedule to commence work on sites between August 2021 and complete work in August of 2022. Once a site has been commenced the site improvements must be completed expeditiously.

The anticipated schedule for the projects are as follows:

Task	Completion Date
City Council Approve Contract	April 19, 2021
Complete Topographic Survey	April 26, 2021
Submit Preliminary Plans (50%)	May 18, 2021
PMT Meeting	May 18, 2021
Submit Check Plans (90%)	June 1, 2021
IDNR Permit*	June 11, 2021
Complete Final Plans and Contract Documents	June 11, 2021
City Council set Letting and Hearing Dates	June 21, 2021
Bid Letting	July 12, 2021
Memo – Engineer Letter of Recommendation	July 14, 2021
City Council Review Bids Received / Contract Award	July 19, 2021
Preconstruction Meeting	August 2021
Early Start Construction	August 2021 – April 2022
End Construction	August 2022

\* It is anticipated the IDNR Water Permit can take 4-6 weeks to acquire.

NOTE: In order to receive the best possible competitive bid on this project, a completion date for the overall project is anticipated to be August of 2022. This will allow flexibility for the contractor to complete this project that best fits their schedule for the upcoming construction season. It is anticipated that the project will be suspended over winter 2021/2022.

#### EXHIBIT "C"

#### PAYMENT

#### COMPENSATION

Below is a table summarizing the Professional's fees for the scope of services outlined in this Exhibit "A". Fees will be invoiced and paid on an hourly rate plus expenses basis not to exceed amount and rates will be accrued in accordance with the Professional's 2021-2022 Standard Fee Schedule contained in Exhibit "D" of this Amendment No. 16 to the Agreement for Professional Services.

### A. 2021 HMA STREET IMPROVEMENTS PROJECT

#### **Basic Services**

Project Administration	\$7,425
Preliminary Survey	\$9,525
HMA Design and Plans	\$43,800
Water Main Design and Plans	13,900
Pavement Cores and Permit Fees	\$1,350
Bid Letting Services (One Bid Letting)	\$2,800
Subtotal	\$78,800

**Construction Services** 

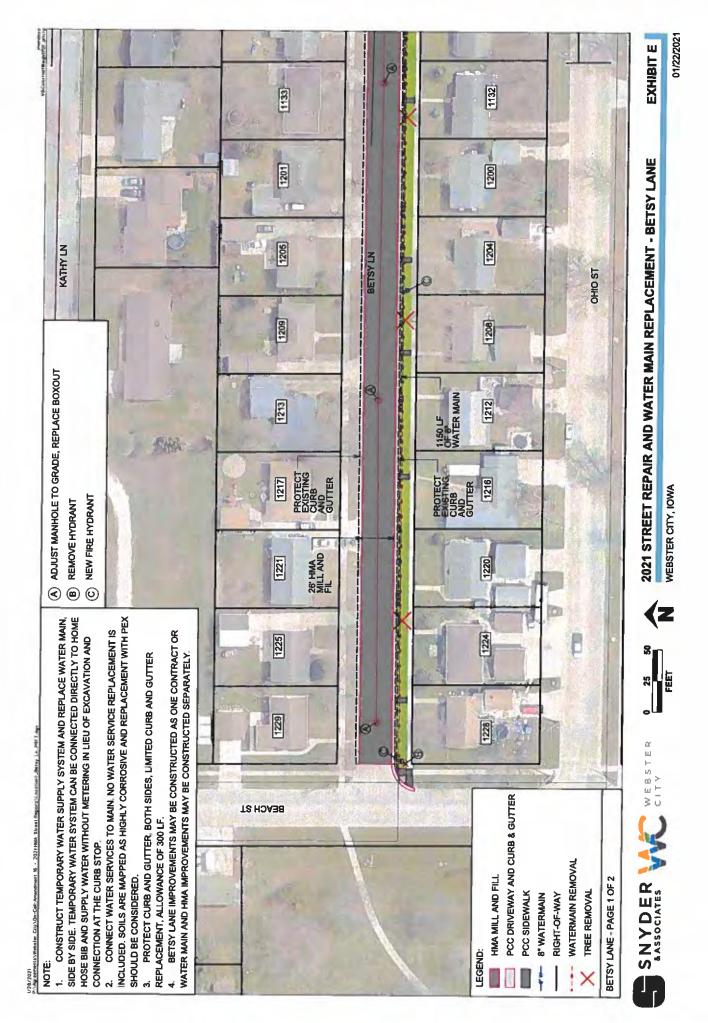
Construction Administration	\$17,300
Construction Observation	\$55,100
Construction Survey	\$11,100
Record Drawing	\$500
Subtotal	\$84,000

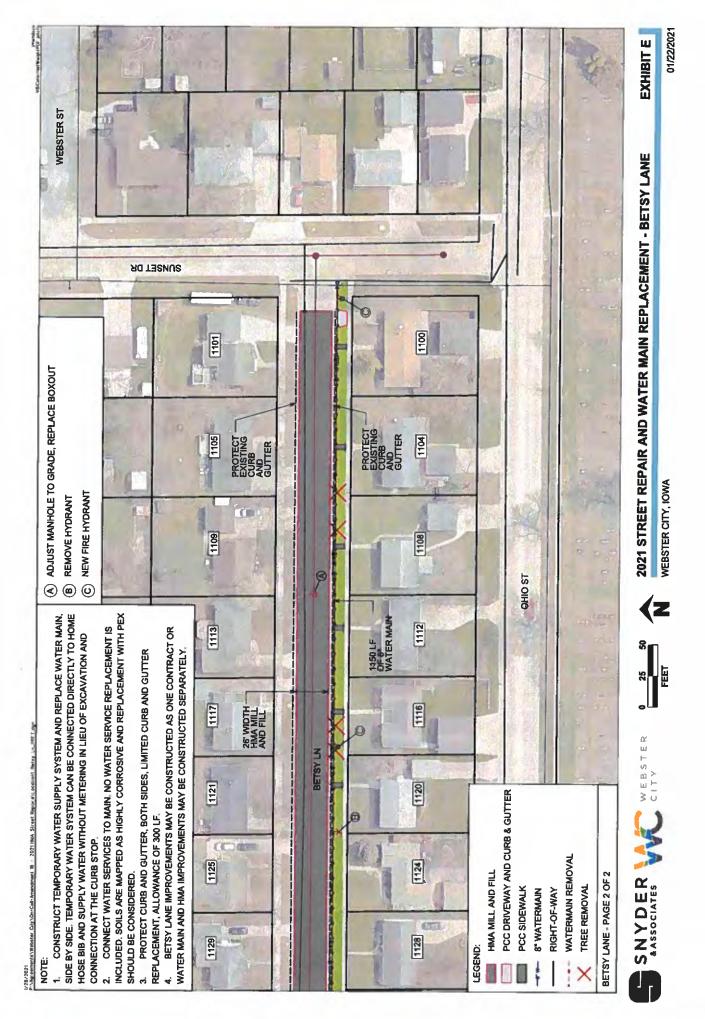
#### Amendment #16 Total \$162,800

# EXHIBIT "D"

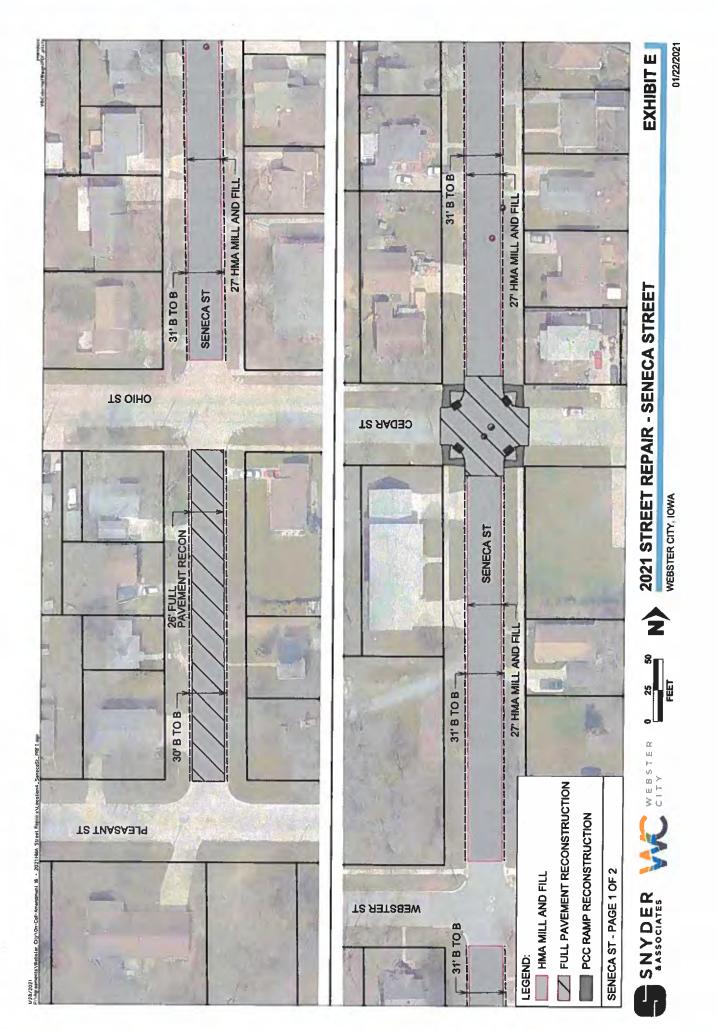
# SNYDER & ASSOCIATES, INC. 2021-22 STANDARD FEE SCHEDULE

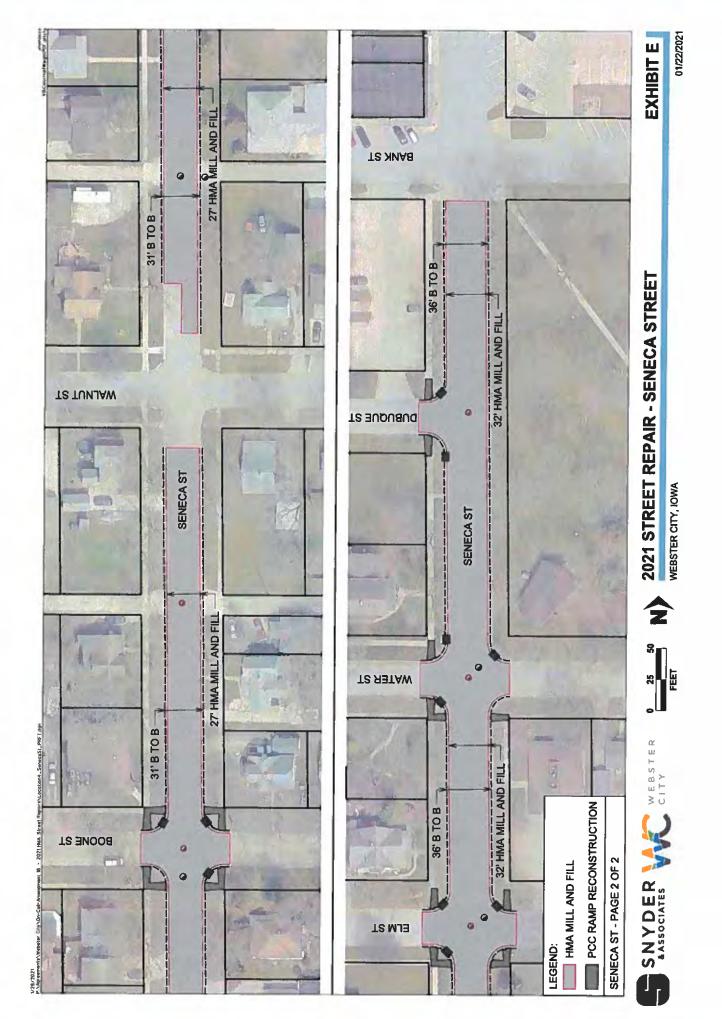
Billing Classification/Le	vel	Billing Rate	
	ssional		
Engineer, Landscape Architect, Land Surv	eyor, GIS, Envir	onmental Scient	ist
Project Manager, Planner, Right-of-Way A	gent, Graphic D	esigner	
Principal II		\$220.00	/hour
Principal I		\$209.00	/hour
Senior		\$190.00	/hour
		\$174.00	/hour
		\$165.00	/hour
		\$157.00	/hour
V		\$146.00	/hour
IV		\$136.00	/hour
<u> </u>		\$124.00	/hour
П		\$112.00	/hour
I		\$99.00	/hour
	nnical		
CADD, Survey, Construction Observation			
Lead		\$133.00	/hour
Senior		\$127.00	/hour
		\$118.00	/hour
VII		\$109.00	/hour
VI		\$98.00	/hour
V		\$88.00	/hour
<u>IV</u>		\$80.00	/hour
Ш		\$72.00	/hour
П		\$66.00	/hour
<u> </u>		\$58.00	/hour
Adminis	strative		
П		\$68.00	/hour
I		\$56.00	/hour
Reimbu	rsables		
Mileage		current IRS stand	lard rate
Outside Services		As Invoiced	



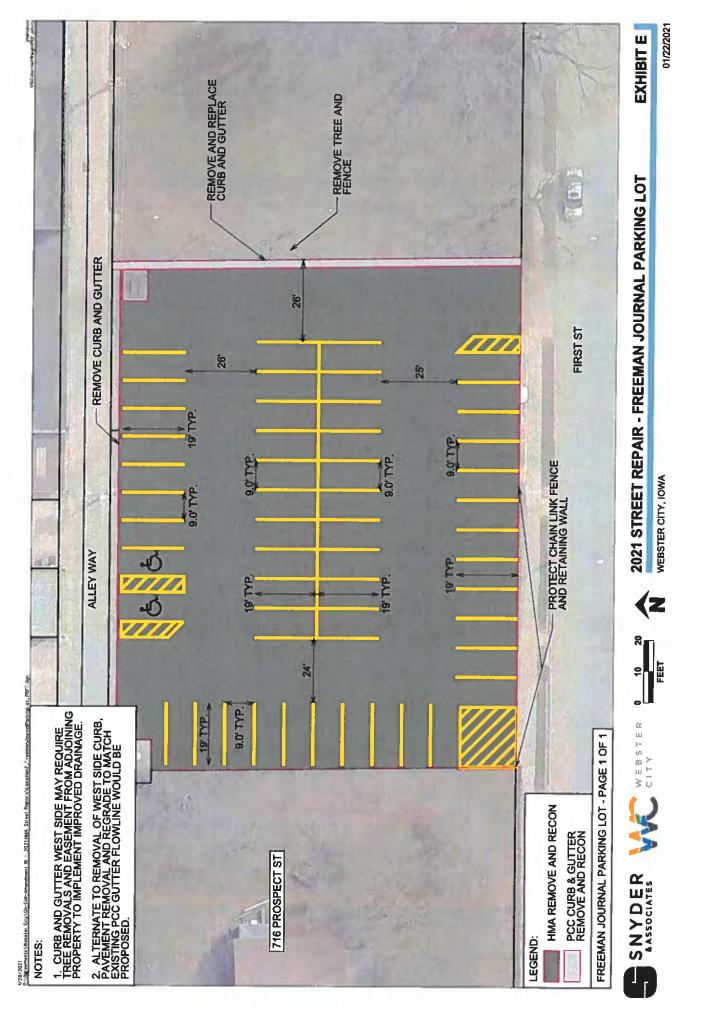


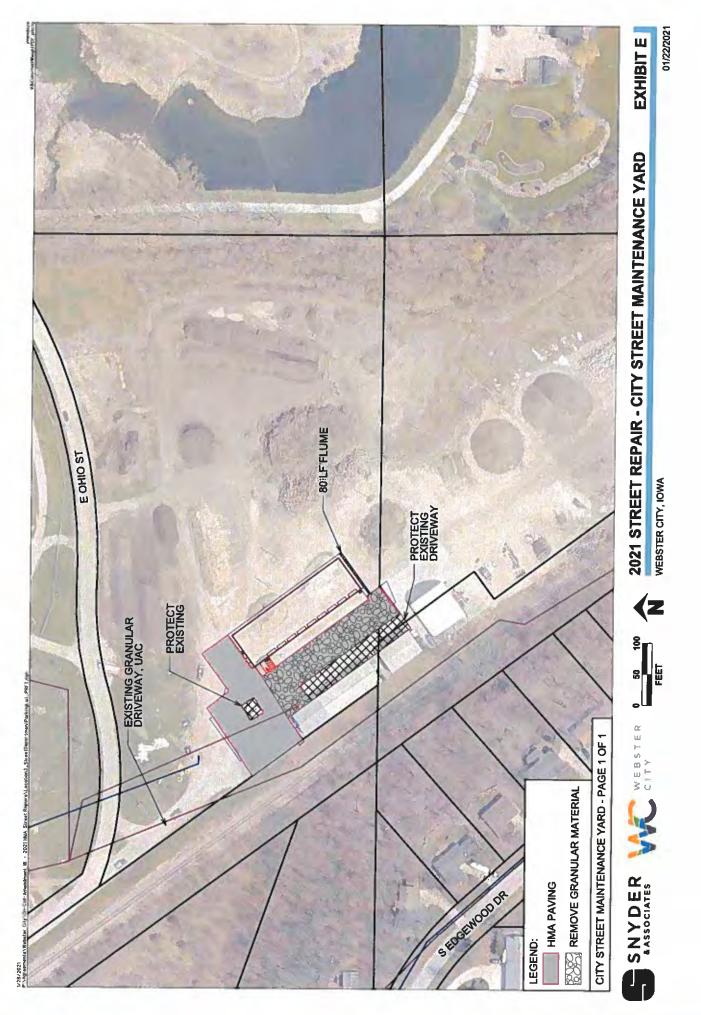
\_\_\_\_






101 of 176







# **RESOLUTION NO. 2021 -**

# RESOLUTION REPEALING RESOLUTION NO, 2021-092 ADOPTED APRIL 5, 2021 APPROVING CHANGE ORDER NO. 1 to the 2020 HMA STREET IMPROVEMENTS PROJECT WITH FORT DODGE ASPHALT, INC., FORT DODGE, IOWA, INCREASE OF \$27,498.74, BY CONFIRMING THE ORIGINAL CONTRACT AMOUNT.

WHEREAS, on July 20, 2020, the City Council of the City of Webster City, Iowa, did enter into a contract with Fort Dodge Asphalt Company., Fort Dodge, Iowa, for completion of the 2020 HMA Street Improvements Project, and

WHEREAS, contract Change Order No. 1 has been prepared and the following items are hereby added to the contract as previously approved by City Council:

Install 3" of asphalt paving in a section of Graceland Cemetery

Installation of a 75' x 50' x 3" Asphalt Pad at Wehrheim Park, for a basketball court

Price includes all equipment, materials, and labor to complete the changes and no additional completion time will be added to the contract.

By virtue of such changes in the Contract, the following revisions shall be made in the Contract price:

Original Contract Price	\$653,816.10
Contract Price Increase by (Cemetery)	\$ 19,882.74
Contract Price Increase by (Basketball)	<u>\$_7,616.00</u>
Revised Contract Price	\$681,314.84

**NOW THEREFORE BE IT RESOLVED** by the City Council of the City of Webster City, Iowa, that Change Order No. 1 to the 2020 HMA Street Improvements Project contract with Fort Dodge Asphalt Company, Fort Dodge, Iowa, as described above and attached hereto is hereby approved.

WHEREAS all Resolutions or parts of resolutions in conflict with this Resolution are hereby repealed.

Passed and adopted this 19th day of April, 2021.

ATTEST:

John Hawkins, Mayor

# **CHANGE ORDER 1**

Contractor	2020 HMA Street Improvement Project		
Fort Dodge Asphalt Company.	Owner	City of Webster City	
2516 7th Ave. S.	City Project Number	50028	
Fort Dodge, Iowa 50501	contract Number		
515-573-3124(Phone)	Orig. Contract Amount & Date	\$653,816.10 09/08/2020	
	Change Order Effective Date	April 5, 2021	

The Contract is changed as Follows:

This change order consists of installing 3" of asphalt paving an area of the Graceland Cemetery, and a 75' x 50' x 3" Asphalt pad at Wehrheim Park.

Reason for the Change Order is follows.

- 1. Is to add new paving in Graceland Cemetery.
- 2. Install asphalt Pad for a Basketball court.

Price includes all equipment, materials, and labor to complete the changes. No additional time to the contract.

Note attached change order Number 1		
Work requested amounts - increase (Cemetery)	\$	19,882.74
Work requested amounts - increase (Basketball)	¢.	7.616.00
		7.010.00

CHANGE ORDER SUMMARY	
The Original Contract Sum was	\$653,816,10
Net Change by previously authorized Change Orders	
Change order #1The Contract Sum prior to This	\$0.00
Change Order was	\$0.00
The Contract Sum will be INCREASED by this Change Order In the amount of The new Contract Sum Including this Change Order will be	\$0.00 \$27,498.74
The Contract Time completion date for Change Order #1	\$681,314.84
The date of Final Completion as of the date of this Change Order therefore Is	September 30, 2021

NOT VALID UNTIL SIGNED BY THE CONRACTOR, OWNER'S REPRESENTATIVE (If applicable) AND OWNER

Contractor: Fort Dodge Asphalt Company

Signature:

Printed Name: Bruce Marsh

Date:

4/8/21

Owner: City of Webster City

Representative Signature: fin h

Title: Public Works Director

Date: 81

Reason for change or extra work:

This change order has been approved to expedite the completion of the 2020 HMA Street Improvement Contract.

Settlement for cost(s) of work to be made as follows:

Contractor may request payment at completion of the work included in the change order. The remaining payment payments will be as established in the original agreement for the 2020 HMA Street Improvement Project Documents.

#### Contract Time Change:

This change order changes does not change the final completion date for the 2020 HMA Street Improvement Project.



### **MEMORANDUM**

RE:	Setting Public Hearing on Application of Voluntary Annexation
DATE:	April 12, 2021
FROM:	Planning Director
TO:	Mayor and City Council

**SUMMARY:** An Application for Voluntary Annexation has been submitted by Reveiz Farms, Inc. A Public Hearing needs to be set for the City Council to review said application.

# PREVIOUS COUNCIL ACTION: N/A

**BACKGROUND/DISCUSSION:** Annexation is the process of bringing property into the City limits. It is one of the primary means by which cities grow. Most cities consider annexing land before any development has taken place in order to control growth. If a City waits to annex after a development has taken place, it assumes responsibility for any necessary major repairs or improvements. This application contains 176.27 acres of tillable and non-tillable land with Brewer Creek running through it. It also includes two parcels with existing dwellings. Property owned by the State of Iowa is included as well as 2 other small parcels. Per State Code territory comprising not more than 20% of the land area may be included in the application without the consent of the owner to avoid creating an island or to create more uniform boundaries. We have included 12% more land to do just that. Note attached application with maps.

I received this Application the end of February. There are several steps that must be followed prior to getting to this point. The Iowa State Code, Chapter 368, dictates what a City must do for voluntary annexations, e.g., notify the Board of Supervisors and the Township Trustees for a consultation, notify all nonconsenting property owners, notify all affected utilities, and notify adjacent property owners when a public hearing is set.

The Hamilton County Board of Supervisors approved a resolution of support passed on March 30, 2021. See attached.

### FINANCIAL IMPLICATIONS: N/A

**RECOMMENDATION:** Set the Public Hearing for May 17, 2021 at 6:05 p.m. to discuss and approve annexation.

ALTERNATIVES: Council could choose another date for the hearing.

**PUBLIC WORKS DIRECTOR COMMENTS**: I recommend we set the public hearing for May 17<sup>th</sup>, 2021.

# RESOLUTION NO. 2021 - \_\_\_\_

# SETTING TIME AND PLACE FOR A PUBLIC HEARING ON AN APPLICATION FOR VOLUNTARY ANNEXATION LOCATED WEST OF THE CORPORATE LIMITS OF WEBSTER CITY, IOWA.

WHEREAS, the City of Webster City, Iowa, has received an Application for Voluntary Annexation from Reveiz Farms, Inc., to annex certain property described as follows:

# WEST ANNEXATION (PART OF THE NW1/4 OF SECTION 11-88-26) A PARCEL OF LAND LOCATED IN THE NW1/4 OF SECTION 11, TOWNSHIP 88 NORTH, RANGE 26 WEST OF THE 5TH P.M., HAMILTON COUNTY, IOWA DESCRIBED AS FOLLOWS:

BEGINNING AT THE W1/4 CORNER OF SAID SECTION 11; THENCE NORTH 89°32'39" EAST 2533.20 FEET ON THE SOUTH LINE OF THE NW1/4 OF SAID SECTION 11; THENCE NORTH 44°34'09" EAST 147.04 FEET TO A POINT ON THE EAST LINE OFF THE NW1/4 OF SAID SECTION 11; THENCE NORTH 00°23'30" WEST 2495.95 FEET ON SAID EAST LINE TO A POINT ON THE SOUTH RIGHT-OF-WAY LINE OF COUNTY ROAD 230TH STREET; THENCE SOUTH 89°45'03" WEST 2624.48 FEET ON SAID SOUTH LINE TO A POINT ON THE WEST LINE OF THE NW1/4 OF SAID SECTION 11; THENCE SOUTH 00°06'53" EAST 2609.38 FEET TO THE POINT OF BEGINNING, CONTAINING 157.18 ACRES.

And,

EAST ANNEXATION (PART OF THE NE1/4 OF SECTION 11-88-26) A PARCEL OF LAND LOCATED IN THE NE1/4 OF SECTION 11, TOWNSHIP 88 NORTH, RANGE 26 WEST OF THE 5TH P.M., HAMILTON COUNTY, IOWA DESCRIBED AS FOLLOWS:

BEGINNING AT THE E1/4 CORNER OF SAID SECTION 11; THENCE NORTH 00°35'09" WEST 1650.86 FEET ON THE EAST LINE OF SAID NE1/4; THENCE SOUTH 89°24'55" WEST 383.00 FEET; THENCE SOUTH 00°35'05" EAST 484.36 FEET; THENCE SOUTH 89°22'51" WEST 945.32 FEET TO A POINT ON THE WEST LINE OF THE SE1/4-NE1/4 OF SAID SECTION 11; THENCE SOUTH 00°29'07" EAST 1162.50 FEET ON SAID WEST LINE TO A POINT ON THE SOUTH LINE OF THE NE1/4 OF SAID SECTION 11; THENCE NORTH 89°33'47" EAST 1330.34 FEET ON SAID SOUTH LINE TO THE POINT OF BEGINNING, CONTAINING 39.80 ACRES.

WHEREAS, before annexing said property, the City Council must set a Public Hearing in compliance with Chapter 368 of the Code of Iowa, and publish notice of said public hearing, in compliance with Section 364.7 of the Code of Iowa; and,

WHEREAS, it is proposed by the City Council to approve the submitted Application for Voluntary Annexation.

**NOW THEREFORE BE IT RESOLVED** by the City Council of the City of Webster City, Iowa, that a Public Hearing for approving the Application for Voluntary Annexation for said property described above will be held at City Hall, and, also electronically via Zoom, on the 17<sup>th</sup> day of May, 2021, at 6:05 P.M., and that the City Clerk is directed to publish notice as required by law.

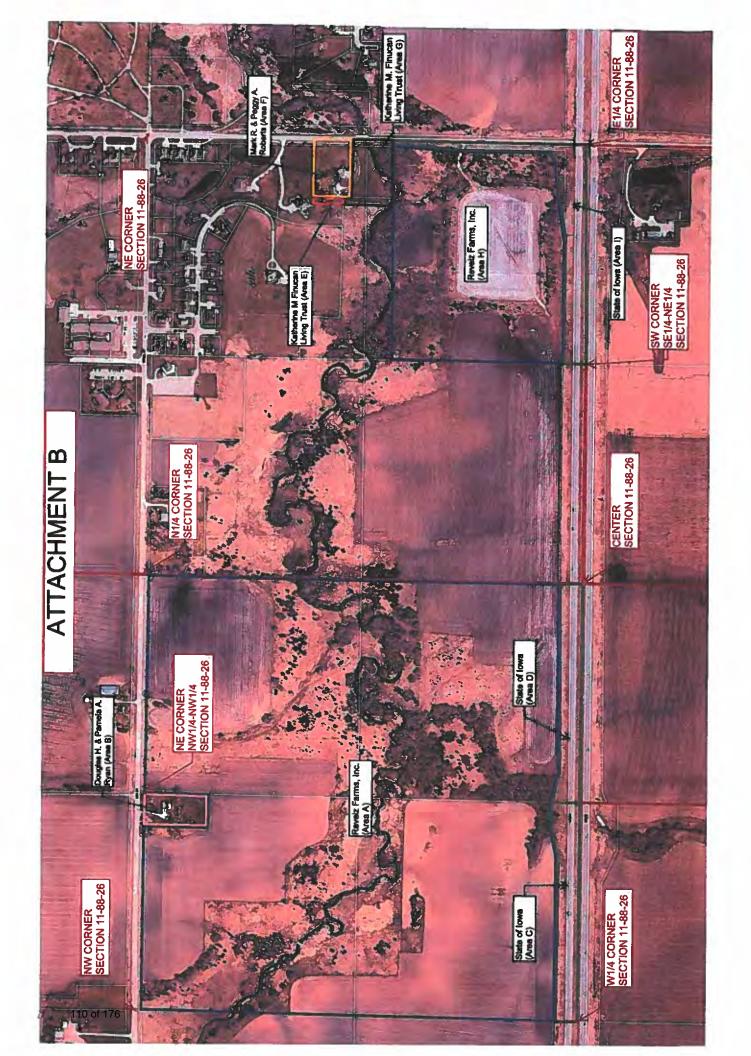
Passed and adopted this 19th day of April, 2021.

#### **CITY OF WEBSTER CITY, IOWA**

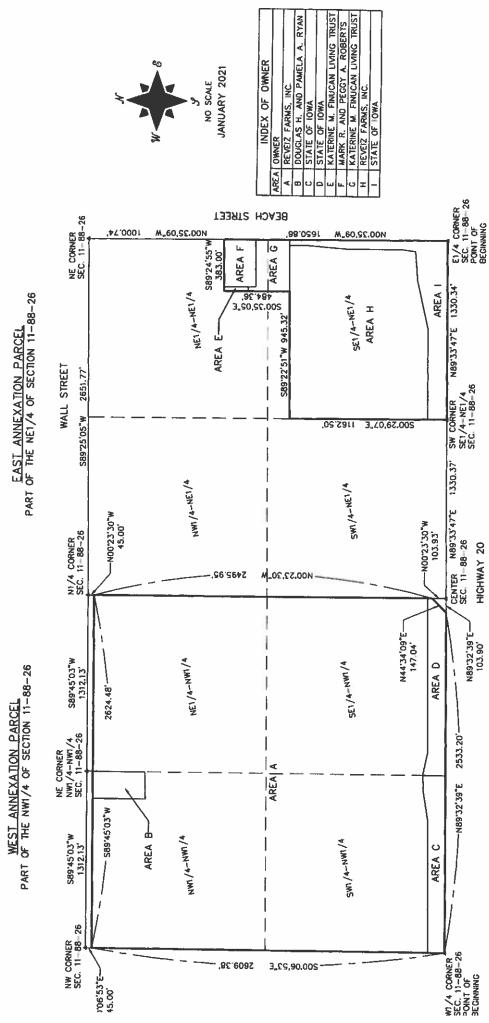
John Hawkins, Mayor

ATTEST:

Karyl K. Bonjour, City Clerk







International STREET Po BOK 250 WEBSTEIN CITY, ONM TELETHOME: STREET

SCHLOTFELDT ENGNEERING INC.

111 of 176

¢

Preparer: City of Webster City, P.O. Box 217, Webster City, Iowa 50595; 515-832-9151

## APPLICATION FOR VOLUNTARY ANNEXATION TO THE CITY OF WEBSTER CITY, IOWA

#### To: City Council of Webster City, Iowa

· · · ·

. ×

The undersigned Pursuant to Iowa Code Chapter 368, herein applies to the City Council of the City of Webster City to have their real estate and adjoining real estate be annexed into the City of Webster City, Iowa as follows:

1. Reveiz Farms, Inc. is owner of the following described real estate located in Hamilton County, Iowa, which adjoins the boundary of the City of Webster City, Iowa:

#### **REVEIZ FARMS, INC. (AREA A)**

A PARCEL OF LAND LOCATED IN THE NW1/4 OF SECTION 11, TOWNSHIP 88 NORTH, RANGE 26 WEST OF THE 5TH P.M., HAMILTON COUNTY, IOWA DESCRIBED AS FOLLOWS:

COMMENCING AT THE NW CORNER OF SAID SECTION 11; THENCE SOUTH 00°06'53" EAST 45.00 FEET ON THE WEST LINE OF NW1/4 OF SAID SECTION 11 TO A POINT ON THE SOUTH RIGHT-OF-WAY LINE OF COUNTY ROAD 230TH STREET, ALSO BEING THE POINT OF BEGINNING; THENCE CONTINUING SOUTH 00°06'53" EAST 2483.35 FEET ON SAID EAST LINE TO A POINT ON THE NORTH RIGHT-OF-WAY LINE OF HIGHWAY 20; THENCE NORTH 89°18'39" EAST 985.19 FEET ON SAID NORTH LINE; THENCE NORTH 80°28'09" EAST 227.70 FEET ON SAID NORTH LINE; THENCE NORTH 89°18'39" EAST 121.30 FEET ON SAID NORTH LINE; THENCE SOUTH 77°51'51" EAST 157.70 FEET ON SAID NORTH LINE; THENCE NORTH 89°18'39" EAST 1151.27 FEET ON SAID NORTH LINE TO A POINT ON THE EAST LINE OF THE NW1/4 OF SAID SECTION 11; THENCE NORTH 00°23'30" WEST 2463.11 FEET ON SAID EAST LINE TO A POINT ON THE AFORESAID SOUTH RIGHT-OF-WAY LINE OF COUNTY ROAD 230TH STREET ; THENCE SOUTH 89°45'03" WEST 1312.24 FEET ON SAID SOUTH LINE TO A POINT ON THE EAST LINE OF LOT 1 OF REVEIZ SUBDIVISON RECORDED IN PLAT CABINET A, SLIDE 33, PAGE 1 OF THE HAMILTON COUNTY

RECORER'S OFFICE; THENCE SOUTH 00°15'11" EAST 384.97 FEET ON SAID EAST LINE TO THE SOUTHEAST CORNER OF SAID LOT 1; THENCE SOUTH 88°17'47" WEST 201.49 FEET ON THE SOUTH LINE TO THE SOUTHWEST CORNER OF SAID LOT 1; THENCE NORTH 00°15'13" WEST 390.09 FEET ON THE WEST LINE OF SAID LOT 1 TO THE AFORESAID SOUTH RIGHT-OF-WAY LINE OF COUNTY ROAD 230TH STREET; THENCE SOUTH 89°45'03" WEST 1110.81 FEET ON SAID SOUTH LINE TO THE POINT OF BEGINNING, CONTAINING 147.31 ACRES.

#### AND

1.1

#### **REVEIZ FARMS, INC. (AREA H)**

A PARCEL OF LAND IN THE SE<sup>1</sup>/<sub>4</sub> OF THE NE<sup>1</sup>/<sub>4</sub> OF SECTION 11, TOWNSHIP 88 NORTH, RANGE 26 WEST OF THE FIFTH P.M., HAMILTON COUNTY, IOWA IDENTIFIED AS PARCEL "D", MORE PARTICULARLY DESCRIBED AS FOLLOWS:

COMMENCING AT THE SW CORNER OF SAID SE<sup>1</sup>/<sub>4</sub> OF THE NE<sup>1</sup>/<sub>4</sub>; THENCE N 00°04'32" W 142.10 FEET ALONG THE WEST LINE OF SAID SE<sup>1</sup>/<sub>4</sub> OF THE NE<sup>1</sup>/<sub>4</sub> TO THE POINT OF BEGINNING; THENCE CONTINUING N 00°04'32" W 1020.40 FEET ALONG SAID WEST LINE TO THE SOUTH LINE OF THE NORTH 90 RODS OF THE E<sup>1</sup>/<sub>4</sub> OF THE SE<sup>1</sup>/<sub>4</sub>; THENCE N 89°47'26" E 1287.07 FEET ON SAID SOUTH LINE; THENCE S 00°10'35" E 131.21 FEET; THENCE S 04°49'06" W 300.31 FEET; THENCE S 00°00'56" W 400.01 FEET; THENCE S 08°33'55" W 101.20 FEET; THENCE S 86°05'11" W 206.78 FEET; THENCE S 77°58'58" W 381.98 FEET; THENCE S 89°55'16" W 665.81 FEET TO THE POINT OF BEGINNING, CONTAINING 28.96 ACRES.

2. Pursuant to Iowa Code 368.7(1)(a), the following described real estate comprises not more than twenty percent of the land area and shall be included in the Application for Voluntary Annexation without the consent of the owners to avoid creating an island and/or to create more uniform boundaries:

# DOUGLAS H. RYAN AND PAMELA A. RYAN (AREA B)

LOT 1 EXCEPT THE NORTH 45.00 FEET OF REVEIZ SUBDIVISON IN SECTION 11, T88N, R26W OF THE 5TH P.M., HAMILTON COUNTY, IOWA.

AND

#### STATE OF IOWA (AREA C)

A PARCEL OF LAND IN THE W1/2 NW1/2 IN SECTION 11, T88N, R26W OF THE 5TH P.M., HAMILTON COUNTY, IOWA, DESCRIBED AS FOLLOWS:

BEGINNING AT THE W¼ CORNER OF SAID SECTION 11; THENCE N 00° 18½'E, 126.1 FEET ON THE WEST LINE OF SAID NW¼ TO A POINT 130 FEET NORMALLY DISTANT NORTHERLY FROM THE CENTERLINE OF PRIMARY ROAD NO. 520; THENCE N 89° 43½'E, 985.2 FEET PARALLEL TO SAID CENTERLINE TO A POINT NORMAL TO STATION 217+50 (PRIM. RD. NO. 520); THENCE N 80° 53' E, 227.7 FEET TO A POINT 165 FEET NORMALLY DISTANT NORTHERLY FROM STATION 219+75 (PRIM. RD. NO. 520); THENCE N 89° 43<sup>1</sup>/<sub>2</sub>' E, 108.6 FEET PARALLEL TO SAID CENTERLINE TO THE EAST LINE OF SAID W<sup>1</sup>/<sub>2</sub> NW<sup>1</sup>/<sub>2</sub>; THENCE S 00° 09<sup>1</sup>/<sub>2</sub>' W, 166.4 FEET ON SAID EAST LINE TO THE SOUTH LINE OF SAID NW<sup>1</sup>/<sub>4</sub>; THENCE S 89° 57<sup>1</sup>/<sub>2</sub>' W, 1318.8 FEET ON SAID SOUTH LINE TO THE POINT OF BEGINNING; CONTAINING 4.08 ACRES, MORE OR LESS.

AND

1.00

#### STATE OF IOWA (AREA D)

A PARCEL OF LAND IN THE E½ NW¼ IN SECTION 11, T88N, R26W OF THE 5TH P.M., HAMILTON COUNTY, IOWA, DESCRIBED AS FOLLOWS:

COMMENCING AT THE CENTER OF SAID SECTION 11; THENCE S 89° 57½' W, 104.35 FEET ON THE SOUTH LINE OF SAID NW¼ TO THE POINT OF BEGINNING; THENCE CONTINUING S 89° 57½' W, 1214.4 FEET ON THE SOUTH LINE OF SAID NW¼ TO THE WEST LINE OF SAID E½ NW¼; THENCE N 00° 09½' E, 166.4 FEET ON SAID WEST LINE TO A POINT 165 FEET NORMALLY DISTANT NORTHERLY FROM THE CENTERLINE OF PRIMARY ROAD NO. 520; THENCE N 89° 43½' E, 12.7 FEET PARALLEL TO SAID CENTERLINE TO A POINT NORMAL TO STATION 220+96.3 (PRIM. RD. NO. 520); THENCE S 77° 27' E, 157.7 FEET TO A POINT 130 FEET NORMALLY DISTANT NORTHERLY FROM STATION 222+50 (PRIM. RD NO. 520); THENCE N 89° 43½' E, 1151.7 FEET PARALLEL TO SAID CENTERLINE TO THE EAST LINE OF SAID NW¼; THENCE S 00° 00½' W, 32.4 FEET ON SAID EAST LINE TO A POINT 104.35 FEET NORTHERLY FROM THE CENTER OF SAID SECTION 11; THENCE S 44° 59' W, 147.6 FEET TO THE POINT OF BEGINNING; CONTAINING 4.01 ACRES, MORE OR LESS.

AND

# KATHERINE M. FINUCAN LIVING TRUST (AREA E)

A PARCEL OF LAND LOCATED IN LOT 1, SUNRISE ADDITION TO WEBSTER CITY, IOWA, DESCRIBED AS: COMMENCING AT THE NORTHEAST CORNER OF SECTION 11, TOWNSHIP 88 NORTH, RANGE 26 WEST OF THE 5TH P.M., THENCE SOUTH 00°00'00" WEST 1000.87 FEET ON THE EAST LINE OF THE NE1/4 OF SAID SECTION 11 TO A POINT THAT IS COMMON WITH SAID LOT 1; THENCE SOUTH 90°00'00" WEST 350.00 FEET ON A LINE THAT IS COMMON WITH SAID LOT 1 TO THE POINT OF BEGINNING; THENCE SOUTH 00°00'00" WEST 180.00 FEET ON A LINE THAT IS COMMON WITH SAID LOT 1; THENCE NORTH 33.00 FEET ON A LINE THAT IS COMMON WITH SAID LOT 1; THENCE NORTH 00°00'00" EAST 180.00 FEET; THENCE NORTH 90°00'00" EAST 33.00' TO THE POINT OF BEGINNING, CONTAINING 0.14 ACRES.

AND

## MARK R. ROBERTS AND PEGGY A. ROBERTS (AREA F)

A TRACT OF LAND DESCRIBED AS BEGINNING AT A POINT 1000.87 FEET SOUTH OF THE NORTHEAST CORNER OF SECTION 11, TOWNSHIP 88 NORTH, RANGE 26 WEST OF THE 5TH P.M., AND ON THE EAST LINE OF SAID SECTION 11, THENCE WEST 350 FEET, THENCE SOUTH 235 FEET, THENCE EAST 350 FEET, THENCE NORTH ALONG THE EAST LINE OF SAID SECTION 11 A DISTANCE OF 235 FEET TO THE POINT OF BEGINNING; ALL OF SAID TRACT BEING IN THE NE<sup>1</sup>/4 OF SECTION 11, TOWNSHIP 88 NORTH, RANGE 26 WEST OF THE 5TH P.M., HAMILTON COUNTY, IOWA.

AND

. ..

## KATHERINE M. FINUCAN LIVING TRUST (AREA G)

A PARCEL OF LAND LOCATED IN THE NORTH 90 RODS OF THE E½-NE½ OF SECTION 11, TOWNSHIP 88 NORTH, RANGE 26 WEST OF THE 5<sup>TH</sup> P.M., HAMILTON COUNTY, IOWA DESCRIBED AS: COMMENCING AT THE NORTHEAST CORNER OF SECTION 11, TOWNSHIP 88 NORTH, RANGE 26 WEST OF THE 5TH P.M., THENCE SOUTH 00°00'00" WEST 1235.87 FEET ON THE EAST LINE OF THE NE1/4 OF SAID SECTION 11 TO THE POINT OF BEGINNG; THENCE CONTINUING ON SAID EAST LINE SOUTH 00°00'00" WEST 249.13 FEET; THENCE NORTH 89°59'35" WEST 383.00 FEET ON THE SOUTH LINE OF THE SAID NORTH 90 RODS; NORTH 00°00'00" EAST 304.08 FEET; THENCE NORTH 90°00'00" EAST 33.00 FEET; THENCE SOUTH 00°00'00" EAST 55.00 FEET; THENCE NORTH 90°00'00" EAST 350.00' TO THE POINT OF BEGINNING, CONTAINING 2.23 ACRES.

AND

## STATE OF IOWA (AREA I)

A PARCEL OF LAND LOCATED IN THE SE1/4-NE1/4 OF SECTION 11, TOWNSHIP 88 NORTH, RANGE 26 WEST OF THE 5TH P.M., HAMILTON COUNTY, IOWA DESCRIBED AS FOLLOWS:

BEGINNING AT THE SW CORNER OF THE SE1/4-NE1/4 OF SAID SECTION 11; THENCE NORTH 00°04'35" WEST 142.10 FEET ON THE WEST LINE OF THE SE1/4-NE1/4 OF SAID SECTION 11; THENCE NORTH 89°55'16" EAST 665.81 FEET; THENCE NORTH 77°58'58" EAST 381.98 FEET; THENCE NORTH 86°05'11" EAST 206.78 FEET; THENCE NORTH 08°33'55" EAST 101.20 FEET; THENCE NORTH 00°00'56" EAST 400.01 FEET; THENCE NORTH 04°49'06" EAST 300.31 FEET; THENCE NORTH 00°10'35" WEST 131.21 FEET; THENCE NORTH 89°47'26" EAST 41.25 FEET TO A POINT ON THE EAST LINE OF THE SE1/4-NE1/4 OF SAID SECTION 11; THENCE SOUTH 00°10'30" EAST 1166.73 FEET ON SAID EAST LINE TO THE E1/4 CORNER OF SAID SECTION 11; THENCE SOUTH 89°58'22" WEST 1330.34 FEET ON THE SOUTH LINE OF THE SE1/4-NE1/4 OF SAID SECTION 11 TO THE POINT OF BEGINNING, CONTAINING 6.58 ACRES. 3. The following real estate description outlines all of the requested property to be annexed as part of this Application for Voluntary Annexation into the City of Webster City, Iowa, including both consenting and nonconsenting owners:

A PARCEL OF LAND LOCATED IN THE NW1/4 OF SECTION 11, TOWNSHIP 88 NORTH, RANGE 26 WEST OF THE 5TH P.M., HAMILTON COUNTY, IOWA DESCRIBED AS FOLLOWS:

BEGINNING AT THE W1/4 CORNER OF SAID SECTION 11; THENCE NORTH 89°32'39" EAST 2533.20 FEET ON THE SOUTH LINE OF THE NW1/4 OF SAID SECTION 11; THENCE NORTH 44°34'09" EAST 147.04 FEET TO A POINT ON THE EAST LINE OFF THE NW1/4 OF SAID SECTION 11; THENCE NORTH 00°23'30" WEST 2495.95 FEET ON SAID EAST LINE TO A POINT ON THE SOUTH RIGHT-OF-WAY LINE OF COUNTY ROAD 230TH STREET; THENCE SOUTH 89°45'03" WEST 2624.48 FEET ON SAID SOUTH LINE TO A POINT ON THE WEST LINE OF THE NW1/4 OF SAID SECTION 11; THENCE SOUTH 00°06'53" EAST 2609.38 FEET TO THE POINT OF BEGINNING, CONTAINING 157.18 ACRES.

#### AND

· \*

. .\*

A PARCEL OF LAND LOCATED IN THE NE1/4 OF SECTION 11, TOWNSHIP 88 NORTH, RANGE 26 WEST OF THE 5TH P.M., HAMILTON COUNTY, IOWA DESCRIBED AS FOLLOWS:

BEGINNING AT THE E1/4 CORNER OF SAID SECTION 11; THENCE NORTH 00°35'09" WEST 1650.86 FEET ON THE EAST LINE OF SAID NE1/4; THENCE SOUTH 89°24'55" WEST 383.00 FEET; THENCE SOUTH 00°35'05" EAST 484.36 FEET; THENCE SOUTH 89°22'51" WEST 945.32 FEET TO A POINT ON THE WEST LINE OF THE SE1/4-NE1/4 OF SAID SECTION 11; THENCE SOUTH 00°29'07" EAST 1162.50 FEET ON SAID WEST LINE TO A POINT ON THE SOUTH LINE OF THE NE1/4 OF SAID SECTION 11; THENCE NORTH 89°33'47" EAST 1330.34 FEET ON SAID SOUTH LINE TO THE POINT OF BEGINNING, CONTAINING 39.80 ACRES.

- 4. Attached hereto as "Attachment A" and "Attachment B" are maps of the area showing the location of the properties described above to the City limits of Webster City and the relationship of the described properties to the City of Webster City.
- 5. The undersigned respectfully requests and consent to the annexation of the above-described real estate into the City of Webster City, Iowa pursuant to Iowa Code Chapter 368.

**Pursuant to this request, the undersigned request the above-described real estate be** annexed into the City of Webster City, Iowa.

REVEIZ FARMS, INC.

110

Bv:

Eduardo Reveiz, M.D., President

By:

Paulette Reveiz, Secretary

STATE OF IOWA, COUNTY OF POIK : 55

On this 22nd day of February 2021, before me, the undersigned a Notary Public in and for the said State, personally appeared Eduardo Reveiz, M.D. and Paulette Reveiz, both to me personally known, who being by me duly sworn, did say that they are the President and Secretary of Reveiz Farms, Inc; that (a) no seal has been procured by said Corporation, and that the said instrument was signed on behalf of said Corporation by authority of its Board of Directors; and that the said Eduardo Reveiz, M.D. and Paulette Reveiz, as such President and Secretary, acknowledged the execution of said instrument to be the voluntary act and deed of said Corporation, by it and by them voluntarily executed.



Notary Public in and for the State of Iowa.

## **RESOLUTION NO. 2021-16**

WHEREAS, the City of Webster City, Iowa ("City") has presented Hamilton County ("County") with an Application for Voluntary Annexation to the City of Webster City, Iowa, from Reveiz Farms, Inc., an Iowa Corporation, pursuant to Iowa Code Chapter 368; and,

WHEREAS, as outlined in the Application for Voluntary Annexation to the City of Webster City, Iowa, Reveiz Farms, Inc., an Iowa Corporation, wishes to have the following legally described real estate, which encompasses their real estate and adjoining real estate, be annexed into the City of Webster City, Iowa:

A PARCEL OF LAND LOCATED IN THE NW1/4 OF SECTION 11, TOWNSHIP 88 NORTH, RANGE 26 WEST OF THE 5TH P.M., HAMILTON COUNTY, IOWA DESCRIBED AS FOLLOWS:

BEGINNING AT THE W1/4 CORNER OF SAID SECTION 11; THENCE NORTH 89°32'39" EAST 2533.20 FEET ON THE SOUTH LINE OF THE NW1/4 OF SAID SECTION 11; THENCE NORTH 44°34'09" EAST 147.04 FEET TO A POINT ON THE EAST LINE OFF THE NW1/4 OF SAID SECTION 11; THENCE NORTH 00°23'30" WEST 2495.95 FEET ON SAID EAST LINE TO A POINT ON THE SOUTH RIGHT-OF-WAY LINE OF COUNTY ROAD 230TH STREET; THENCE SOUTH 89°45'03" WEST 2624.48 FEET ON SAID SOUTH LINE TO A POINT ON THE WEST LINE OF THE NW1/4 OF SAID SECTION 11; THENCE SOUTH 00°06'53" EAST 2609.38 FEET TO THE POINT OF BEGINNING, CONTAINING 157.18 ACRES.

#### AND

A PARCEL OF LAND LOCATED IN THE NE1/4 OF SECTION 11, TOWNSHIP 88 NORTH, RANGE 26 WEST OF THE 5TH P.M., HAMILTON COUNTY, IOWA DESCRIBED AS FOLLOWS: BEGINNING AT THE E1/4 CORNER OF SAID SECTION 11; THENCE NORTH 00°35'09" WEST 1650.86 FEET ON THE EAST LINE OF SAID NE1/4; THENCE SOUTH 89°24'55" WEST 383.00 FEET; THENCE SOUTH 00°35'05" EAST 484.36 FEET; THENCE SOUTH 89°22'51" WEST 945.32 FEET TO A POINT ON THE WEST LINE OF THE SE1/4-NE1/4 OF SAID SECTION 11; THENCE SOUTH 00°29'07" EAST 1162.50 FEET ON SAID WEST LINE TO A POINT ON THE SOUTH LINE OF THE NE1/4 OF SAID SECTION 11; THENCE NORTH 89°33'47" EAST 1330.34 FEET ON SAID SOUTH LINE TO THE POINT OF BEGINNING, CONTAINING 39.80 ACRES.

WHEREAS, pursuant to Iowa Code Section 368.7(1)(b)(2), the Board of Supervisors for Hamilton County, after reviewing the Application for Voluntary Annexation to the City of Webster City, Iowa, from Reveiz Farms, Inc., an Iowa Corporation, herein provides its support for said Application, by resolution.

NOW THEREFORE BE IT RESOLVED that Hamilton County herein supports, by resolution, the Application for Voluntary Annexation to the City of Webster City, Iowa, from Reveiz Farms, Inc., an Iowa Corporation, which would annex the above-described real estate into the City of Webster City, Iowa.

Passed and adopted this \_\_\_\_\_ day of March, 2021.

Daniel J. Campidilli, Chairperson

**ATTEST:** 

Kim Schaa, Hamilton County Auditor

# STATE OF IOWA, HAMILTON COUNTY, ss:



Notary Public in and for the State of Iowa.

## **PUBLIC NOTICE**

Public Notice is hereby given that the City Council of the City of Webster City, Iowa, will meet in regular session at City Hall in the Council Chambers, and also via Zoom, on the 17th day of May, 2021, at 6:05 P.M., at which meeting the Council will consider an Application for Annexation, said property being located west of Beach Street, north of Highway #20, and south of Wall Street, more particularly described as follows:

## WEST ANNEXATION ( PART OF THE NW1/4 OF SECTION 11-88-26)

A PARCEL OF LAND LOCATED IN THE NW1/4 OF SECTION 11, TOWNSHIP 88 NORTH, RANGE 26 WEST OF THE 5TH P.M., HAMILTON COUNTY, IOWA DESCRIBED AS FOLLOWS:

BEGINNING AT THE W1/4 CORNER OF SAID SECTION 11; THENCE NORTH 89°32'39" EAST 2533.20 FEET ON THE SOUTH LINE OF THE NW1/4 OF SAID SECTION 11; THENCE NORTH 44°34'09" EAST 147.04 FEET TO A POINT ON THE EAST LINE OFF THE NW1/4 OF SAID SECTION 11; THENCE NORTH 00°23'30" WEST 2495.95 FEET ON SAID EAST LINE TO A POINT ON THE SOUTH RIGHT-OF-WAY LINE OF COUNTY ROAD 230TH STREET; THENCE SOUTH 89°45'03" WEST 2624.48 FEET ON SAID SOUTH LINE TO A POINT ON THE WEST LINE OF THE NW1/4 OF SAID SECTION 11; THENCE SOUTH 00°06'53" EAST 2609.38 FEET TO THE POINT OF BEGINNING, CONTAINING 157.18 ACRES.

And,

EAST ANNEXATION (PART OF THE NE1/4 OF SECTION 11-88-26) A PARCEL OF LAND LOCATED IN THE NE1/4 OF SECTION 11, TOWNSHIP 88 NORTH, RANGE 26 WEST OF THE 5TH P.M., HAMILTON COUNTY, IOWA DESCRIBED AS FOLLOWS:

BEGINNING AT THE E1/4 CORNER OF SAID SECTION 11; THENCE NORTH 00°35'09" WEST 1650.86 FEET ON THE EAST LINE OF SAID NE1/4; THENCE SOUTH 89°24'55" WEST 383.00 FEET; THENCE SOUTH 00°35'05" EAST 484.36 FEET; THENCE SOUTH 89°22'51" WEST 945.32 FEET TO A POINT ON THE WEST LINE OF THE SE1/4-NE1/4 OF SAID SECTION 11; THENCE SOUTH 00°29'07" EAST 1162.50 FEET ON SAID WEST LINE TO A POINT ON THE SOUTH LINE OF THE NE1/4 OF SAID SECTION 11; THENCE NORTH 89°33'47" EAST 1330.34 FEET ON SAID SOUTH LINE TO THE POINT OF BEGINNING, CONTAINING 39.80 ACRES.

The Public Hearing on this annexation will be held at the time and place stated above at which time written and oral objections will be heard. Due to public health concerns related to COVID-19, and as authorized by emergency proclamation of the Governor of the State of Iowa, this meeting of the City Council will be conducted electronically, also, pursuant to Iowa Code Section 21.8 as holding the meeting in person is impossible, impractical, or requires a limited capacity in the Council Chambers. Interested persons may attend or participate in the meeting electronically. Log-in/access information will be indicated on the City Council agenda. The agenda may be viewed on the City of Webster City webpage, www.webstercity.com.

#### **CITY OF WEBSTER CITY**

Karyl Bonjour, City Clerk



Fuller Hall Spring Hours April 26 – June 4, 2021 Monday – Thursday 6 a.m. to 9 p.m., Friday 6 a.m. to 10 p.m., Saturday 7 a.m. to 10 p.m., Sunday 1 to 9 p.m.

Lap Swimming Hours Weekdays 6-8 a.m., 11-1 p.m., 5-7 p.m. Saturday 7 – 9 a.m., 11 a.m. - 1 p.m.

Open Swimming Monday 7 – 9 p.m., Wednesday 7 – 9 p.m., Friday 7 – 9 p.m., Saturday 2 – 4 p.m., 7 – 9 p.m. (Limit to 20 swimmers at one time)

- No parties, No Birthday Parties, classes, group meetings at this time.
- Game Room Open to 10 individuals at one time.
- TV Area Open to 10 individuals at one time.
- · Gym Open to 20 individuals at one time for Free Shooting only.
- · Racquetball courts open for Racquetball only. No Wallyball at this time.
- Swimming pool lap swimming/open swimming is limited to 20 swimmers at one time.
- After school children will have the following schedule from 3:30 5:00 p.m.
  - Monday, Wednesday & Friday 7-12 grade students will be allowed in Fuller Hall with a maximum of 40 students at one time.
  - Tuesday & Thursday 2-6 grade students will be allowed in Fuller Hall with a maximum of 40 students at one time.
  - Monday and Saturday evenings as well as all day Saturday will be open to all ages with a 40 person maximum at one time.
- As you enter and leave the building, wear face covering or something better if you have it. Consider wearing a face covering during your workout.
- If you are sick, stay home. If you have a temperature, stay home. If someone in your house is sick, stay home. If you have allergies and can't control sneezing, stay home.
- Please use social distancing upon registering at the front desk and respect any patron's distance/personal space in any of the areas.
- Any meetings with employees must be scheduled ahead of time and must use face masks.
- · Pre-plan your workout routine to avoid lingering/socializing with others.
- · Limit items touched within the workout areas and sanitize with provided supplies when finished.
- No fans allowed in any of the workout areas.
- Cardio Room 6 people:
- 1. Use hand wash stations before and after.
- 2. Please disinfect after usage by wiping down equipment that you used.
  - Weight room 6 people:
- 1. Same as Cardio Room.
  - Exercise bikes have been placed and spread out in the Sampson Room. Patrons using the equipment need to keep a 6-foot distance. Please clean up before and after yourself with the disinfectant placed by the equipment.
  - · Gym, Open for Free Shooting with a limit of 20 individuals. You may exercise in the gym using social distancing.
  - · All drinking fountains have been placed out of service, and patrons are encouraged to bring their own water.
  - Remember social distancing requirements in locker rooms no more than 5 people at a time.
  - · Wipe all handles and knobs before and after touching with provided disinfectant wipes.
  - · Staff will re-evaluate on a Month to Month basis due to the Covid 19 Pandemic.
    - THANK YOU FOR YOUR COOPERATION DURING THESE DIFFICULT TIMES

#### WE ARE WORKING CLOSELY WITH THE LOCAL SCHOOL DISTRICT DURING THIS PANDEMIC

Staff at Fuller Hall

Beginning Endingen         Beginning Reginning (method         Beginning (method         Reginning (method         Inneatment (method         Inneatmethod         Inneatment (method         Inneat	Ending Investments Balance Purchased Adjustm	Cash Durd			
Octower         2,785,051,57         1,060,583,14         1,060,583,14           Gewent Engluin Prinkiement         2,785,051,57         1,060,583,14         1,060,583           Subtrate Gewent Engluin         1,148,523         1,060,583         1,060,583           Subtrate Gewent Engluin         1,148,523         1,060,583         1,060,583           Subtrate Gewent Engluin         1,148,523         5,141,79         1,060,583           OFA- FERS         2,444,25         1,060,583         1,060,583           Subtrate Gementation         1,148,553         1,158,55         1,060,563           Statution Environmentation         1,148,554         1,263,55         1,060,564           Statution Environmentation         1,211,554         1,564,55         2,564,55           Statution Environmentation         1,211,554         1,566,54         2,564,55           Statution Environmentation         1,211,554         1,566,54         2,564,55           Statution Environmentation         1,211,554         2,564,55         2,564,55           Statution Environmentation         2,213,55         2,564,55         2,564,55           Statution Environmentation         2,213,55         2,564,55         2,564,55           Statution Environmentation         2,223,55	· · · · · ·	Cash Proof	Balance Sheet Adjustments	Ending Investment Ending Cash Balance Balance	Treasurer's Ending Batance
Right Anglement         6.439.2.56         7.430         7.430           In Graup Medipment         1.066.00         1.066.00         1.066.00           In Economic Compensation         2.137.7.23         2.669.60         1.066.00           In Economic Compensation         2.137.7.23         2.669.60         1.066.00           Infer Internet         2.016.41.73         2.669.60         1.066.00           Infer Internet         2.669.60         1.066.00         2.669.60           Infer Internet         2.669.60         1.066.00         2.66           Infer Internet         2.669.60         1.066.00         2.66           Infer Internet         2.66.70         2.66         2.66           Internet         2.72.85         1.660.00         2.66           Internet         2.72.85         1.660.00         2.66           Internet         2.72.85         2.66         2.66           Internet         2.72.85         2.66         2.66					
Constraint         Loss of the second bund         Loss of the second bund <thloss bund<="" of="" second="" th="" the=""></thloss>		0.10 4,/01,01,16 1.29	11,143.41	3,571,528,59	3,571,528,59
FEIS         23,41,27         0,013,65 <th< td=""><td></td><td></td><td>•</td><td>1,105,571.28</td><td>1,106,571,28</td></th<>			•	1,105,571.28	1,106,571,28
IFERS         29, 441.23         20, 441.23         50, 13, 55         20, 56, 68, 58         50, 56, 68, 58         50, 56, 68, 58         50, 56, 68, 58         50, 56, 68, 58         50, 56, 68, 58         50, 56, 58         50, 56, 58         50, 56, 58         50, 56, 58         50, 56, 58         50, 56	•	4, /61,571,16	11,143.41	4,761,571.16	4,761,57
231,375,73         2,659,83         2,659,83           1064,524,73         1,568,64         1,568,64           1,064,524,73         3,509,139         2,529,139           24,612,73         2,529,139         2,529,139           26,412,73         2,569,439         2,529,139           26,412,65         2,569,439         2,529,139           26,412,65         2,569,439         2,529,139           26,455,65         2,569,439         2,509,439           5,592,439         2,569,439         2,509,439           2,759,435         2,569,439         2,569,439           2,759,435         2,569,439         2,569,439           2,759,435         2,196         2,569,439           11,715,172,101         107,02         1,956           11,514,1201         1,07,02         1,956           11,514,1201         1,07,02         2,400           11,514,1201         1,07,02         2,400           11,514,1201         1,07,02         2,563           11,514,1201         1,07,02         2,563           11,514,1201         1,07,02         2,564           11,514,1201         1,594         2,594           11,514,1201         1,594         2,544				10 400 11	
24612.73         0.6462.73         0.6462.74         1.0664.254.73         0.5666.66           3284.05.59         -			•	18,538.74	18,53
1.044/2012.05         2.03.06.03         2.03.06 <td>•</td> <td>4.27 68,574.27</td> <td>•</td> <td>60.574.27</td> <td>234.0</td>	•	4.27 68,574.27	•	60.574.27	234.0
(R.84)         (R.84)<	•		•	24,629,34	24.6
3269,405.50         2326.61         2326.61         2322.61         2323.65         2323.66         2323.66         2323.66         2323.66         233.75         1.682.43         1.682.43         1.682.43         1.682.43         1.682.43         1.682.43         1.682.43         1.682.44         1.682.44         1.682.44         1.682.44         1.682.44         1.682.44         1.682.44         1.682.44         1.682.44         1.682.44         1.692.44         1.71.612         1.692.44         1.71.612         1.	•			1,052,754,53	1,052,75
Salatoral         1,082,09         200           5,52341         5,669,43         20           3,522341         2,50         6,699,43         20           3,522341         2,50         4,80         20           6,75343         2,50         4,80         20           6,75343         1,95         4,80         20           2,75943         2,195         1,95         4,46           2,275943         1,107,02         1,95         1,95           2,275943         1,107,02         1,107,02         1,107,02           1,17,175,01         1,17,102         1,107,02         1,107,02           1,17,175,01         1,17,166         1,17,166         1,17,166           1,17,175,01         1,17,166         1,166,0         1,17,166           1,17,175,01         1,17,166         1,166,0         1,166,0           1,17,175,01         1,166,0         1,166,0         1,166,0           1,17,115,01         1,17,166         1,166,0         1,166,0           2,193,00         2,13,0         2,13,0         2,13,0           2,193,00         1,4,91         1,4,91         1,4,91           2,193,00         1,4,91         1,4,91         <	0 - 310,138.11	8.11 310,138,11	DR RIR'	310,138,11	310 138 11
74.26         2.50         4.00 <t< td=""><td>•</td><td></td><td>•</td><td>40,597.40</td><td>40.56</td></t<>	•		•	40,597.40	40.56
74.26         2.50         4.00 <t< td=""><td>•</td><td>f</td><td>•</td><td>44,442.07</td><td>4.4</td></t<>	•	f	•	44,442.07	4.4
3,52,50         5,70         5,90         6,772         13           3,52,13         2,50         2,90         2,90         4,80         4,80         4,80         4,80         4,80         4,80         4,80         4,80         4,80         4,80         4,80         4,80         2,50         4,80         2,50         4,80         2,50         4,80         2,50         4,80         2,50         4,60         2,50         4,60         2,50         4,60         2,51,60         1,73,41         1,71,155         1,71,155,61         1,70,40         2,71,40         2,71,40         2,71,40 <td< td=""><td></td><td></td><td></td><td></td><td></td></td<>					
6.772.13         6.072.13         6.00         9           2.786.88         2.786.88         1.96         9           2.786.88         2.730.41         1.07.02         9           151.10         1.07.02         7.34         9           151.11         1.07.02         7.34         9           151.125.61         1.107.02         1.07.02         9           173.175.61         1.107.02         2.68         1.07.02           173.175.61         1.173.156         1.167.02         1.07.02           173.175.61         1.173.156         1.173.156         1.173.156           173.173.56         1.166.04         1.173.65         1.167.02           173.155.61         1.173.64         1.173.65         2.68           4.453         2.68         3.18         1.07.02           4.453         2.68         3.13.65         1.13.65           4.564         1.13.65         1.13.65         1.13.65           4.653         3.13.65         1.13.65         1.13.65           4.654         1.13.65         1.13.65         1.13.65           4.655         3.13.65         1.13.65         1.14.51           5.655.13         1.4.51			•	74.26	74.26
2,4251,69         1,55         1,95         44,6           2,1766,36         2,1366,36         2,136         44,6           2,17,165,61         10,702         7,94         7,94           11,31,155,61         10,702         7,94         7,94           17,31,45,61         176,40         7,94         7,94           17,31,455,61         176,40         7,94         7,94           3,713,52         177,135,61         176,40         7,94           3,713,52         2,633         2,633         2,633           4,66         7,13,63         7,346         7,346           17,135,51         176,40         7,346         7,346           3,713,52         2,633         3,13,8         7,353           4,563         7,33,13         2,579         7,33,61           1,2652,46         9,18         4,73         7,364           2,575,63         14,51         7,364         7,364           2,575,63         14,51         1,4,51         7,566           2,657,54         14,51         1,4,51         1,566           2,657,54         14,51         1,566         1,566           2,657,54         2,555         3,567	- 3,525.41 - 6 778 ee		•	3,525,41	3,525.41
21_2/26.26         1.35         4.4           21_2/26.36         213.69         1.35         4.4           464.268.36         213.69         1.35         1.4           151.081         1         107.02         1.5         1.4           13.173.01         107.02         7.94         1.5         1.5           17.15.01         17.15.01         107.02         1.5         1.6           17.15.01         17.15.61         176.49         1.7         1.6           17.15.61         176.49         1.75.49         1.6         1.6           2.400.41         17.15.61         176.49         1.6         1.6           2.455         2.63         2.63         2.63         1.6         1.6           2.455         2.13.66         175.66         1.76.49         1.6         1.6         1.6           2.653         2.63         2.63         2.63         2.6         2.6         2.6         2.6           2.655         2.166.14         1.4.91         1.4.91         1.6         1.6         1.6         1.6         1.6         1.6         1.6         1.6         1.6         1.6         1.6         1.6         1.6         1.6<				4 251 60	1.0
494.283.39         470.40         44.283.39           151 (191 1)         107.02         107.02           2,400,41         173.02         107.02           173,172.01         107.02         107.02           173,172.01         107.02         107.02           173,172.01         107.02         107.02           173,172.01         1166.04         1166.04           173,172.01         175.43         1166.04           3,119,30         2.63         1166.04           3,119,30         2.63         1166.04           3,119,30         2.63         113.66           3,119,30         2.63         13.18           4,465.35         13.18         13.66           2,657.31         14.91         1           4,267.31         4.78         14.91           12,962.46         4.78         14.91           5,756.43         54.36         54.36           6,756.43         54.36         54.36           6,756.43         54.36         54.36           76.749.55         54.36         54.36           7.556.53         14.91         1           7.556.53         54.36         54.36	•		•	2,780.78	27
151 (B11)         107.02         107.02           2,406.30         7.34         7.34           3,713.50         176.46         7.34           1,713.172.01         176.04         7.34           1,713.172.01         176.04         7.34           1,713.172.01         176.04         7.34           1,713.172.01         176.04         7.34           2,406.55         3.18         7.34           4,465.55         3.136.5         3.18           2,466.53         3.136.5         7.34.6           4,267.31         2,013.65         7.34.65           4,267.31         4,06         4.08           5,754.48         4.08         7.94           6,754.48         4.08         7.94           6,752.83         3.6,718         9.18           50.512.83         54.36         7.40           50.512.83         54.36         7.40           7.6,743.85         54.36         7.43           7.6,743.85         54.36         7.40           7.6,743.85         54.36         7.40           7.010.10         7.261.43         7.261.43		6.92 182,368.00	14,041.08	182,368.00	182,3
16.90         7.9           2.405.15         173.172.01           173.172.01         196.04           173.172.01         196.04           3.17135.61         176.49           3.17135.61         176.49           3.17135.61         176.49           3.17135.61         176.49           3.17135.61         176.49           3.17135.61         173.05           4.465.52         3.18           6.557.60         713.05           2.655.74         173.05           1.265.24         9.18           9.755.48         4.09           9.755.48         4.09           9.755.48         4.09           9.755.48         4.09           9.755.48         5.761           9.451         2.1055.73           9.451         4.09           9.4751         6.71           9.4751         6.71           9.4551         5.436           9.4551         5.436           9.4531         14.91           1.100.19         1           1.100.19         1           1.100.19         1           1.101.19         1	151.19		1,133.85	495,832.64	495,832.64
173,172.071         1,53,61         1,649         .           173,172.61         1166,49         166,49         .           17,13.65         2,567         2,563         3,113           4,463         3,113,45         2,563         3,113           26,557         3,113,45         2,563         3,113           26,557         3,113         3,13,45         .         1,15,45           26,557         3,113         .         .         .         .           26,557         90         .         .         .         .         .           26,557         9         .         .         .         .         .         .         .         .           26,572         8         . <t< td=""><td></td><td>-</td><td></td><td>196,15</td><td>151,198.13</td></t<>		-		196,15	151,198.13
17.135.61         17.6.46         17.6.46           1.7.135.61         1.7.6.46         2.63           4.451.30         2.63         3.16           2.6.557.90         7.13.65         3.13.65           4.455.30         7.13.65         7.13.65           8.463         -         -           8.463         -         -           8.463         -         -           8.463         -         -           8.463         -         -           8.463         -         -           8.463         -         -           8.463         -         -           8.464         -         -           12.362.46         -         -           6.748         -         -           5.651.28         -         -           5.051.28         -         -           5.051.28         -         -           7.560.50         -         -           7.550.50         -         -           7.550.50         -         -           7.550.50         -         -           7.550.50         -         -           5.4	2,40			2,408.35	2,4(
3,719,30         2,653         2,653         2,653         2,653         2,653         2,653         2,733         2,733         2,733         2,733         2,733         2,733         2,733         2,733         2,733         2,733         2,733         2,733         2,733         2,733         2,723         2,733         2,743	- 1/3/36	01 01 01 01 01 01 01 01 01 01 01 01 01 0	3,000.00	176,368.05	176,368.05
Services         3.18         3.18           265730         713.65         713.65           (20.566.39)         713.65         713.65           8.467.31         7         7           4.267.31         7         8.18           4.267.31         7         8.18           4.267.31         8.18         7           6.755.46         8.18         7           5.755.49         4.78         7           5.755.49         4.78         7           5.752.83         5.709         7           5.753         14.91         7           2.1065.73         54.36         7           5.14.91         5.719         5.719           7.52.86         5.736         5.436           7.53.61         2.14.91         7           7.55.61         2.621.43         7           7.258.51         2.621.43         7	3,72			3.721.93	10°/1
(20.396.39)	•			4,498.73	4
(20.096.39)         .           4.63         .           4.231         .           1.96         .           1.561         .           1.561         .           1.561         .           1.561         .           5.768.14         .           6.752.83         .           5.057.23         .           21.057.24         .           5.768.14         .           6.79         .           5.057.283         .           21.057.283         .           21.057.283         .           21.057.283         .           21.057.283         .           21.057.283         .           21.057.283         .           21.057.283         .           21.057.283         .           21.057.283         .           21.057.291         .           7.296.61         .           2.010.01         .           7.226.61         .           2.010.01         .           2.010.01         .           2.010.01         .           2.010.01         . <td></td> <td></td> <td></td> <td>27,206,25</td> <td>27,20</td>				27,206,25	27,20
4.87.53         5.84.55         6.71	(20,998.39)	3.39) (20.998.39)		(06 300 UC)	00.041
1382         6         9.18         6           1382         6         9.18         9.18           1282.46         9.18         9.18         9.18           5,785.49         6.73         4.09         9.12           5,0512.83         5.37         14.31         9.13           20,512.83         5.4.36         5.4.36         9.13           20,512.83         5.4.36         5.4.36         9.14           21,055.73         14.31         9.17         9.17           21,055.73         5.4.36         5.4.36         9.17           7.5.49.95         5.4.36         5.17         9.17           7.5.40.95         5.4.36         5.17         9.17           7.2.50.00         7.2.50.13         0.17         9.17           7.2.50.01         7.2.50.13         2.621.43         9.17				(zujaso.35)	(SU,998.39)
12.962.46         9.18           6.756.49         -	4,26	7.31 4,267.31		4,267.31	4 267 31
6,756.46         6,778         4,778           50,572.83         4,778         4,09           50,572.83         35,78         14,91           21,055,73         14,91         1           21,055,73         34,36         1           76,743.55         34,36         1           76,743.55         54,36         1           76,743.55         54,36         1           76,743.55         5,71         1           76,743.55         6,77         1           7,256.00)         1         2,621.43           7,256.01         2,621.43         1			Þ.,	1.96	
5,788.14         4,09         -           50,573         -	. 6,76			12,971,64	12,97
Z1.065.73         -	5,772.23	2.23 5,772.23		5,772.23	5.772.23
(2.500.00) 76,743.85 9,47543.85 9,47543.85 (1,070.16) (	50,548.61			S0,548.61	50,548.61
3.4743.85         54.36         5           9.4743.85         6.71         6.71           1.070.16)         6.71         -           1.1500.00)         -         -           1.228.61         2.621.43         -           1.010.333.33)         -         2.621.43	(2.50	ŀ		21,070.64	21,07
(1.070.16) (1.070.16) (1.260.00) (1.260	76,80			78,804.21	76.80
(1,500.00) 7,256.61 (1,533.33) (10,233.33) (10,233.33) (10,233.33)	9,481.84	.84 9,481.84	•	9,481,84	9,481,84
(1,500.00) 7,259.61 (10,533.33) 9.091.024.00 7.00000 7.00000000	(n'i)			(1,070.18)	(1,07
(10,233,33) - 2,521,43 2,621,43	(1,50			(1.500.00)	11 57
3 / 21 / 24 / 24	9,88			9,881.04	99.6
	(10,333.33)	(10,333.33)		(10.333.33)	(10,333.33)
			20,094.83	2,960,657,44	2,360,65
ed Service 471,015.92 4,412.671.06					
Subtotal - Dekt Service Fund 471,015.82 4412.39 4412.3	639,564.62	.62 699,564.62 .62 699,564.62		639,564,62	699,564.62
				- 70%00°620	02/200
	1.85	50 1 648 50		1 220 C	
401 Edgar Trati 402 Edgar Trati 402 Edgar Vicini 5133555 513555 513555 513555 513555 513555 513555 513555 513555 513555 513555 51355 515555 515555 515555 515555 515555 515555 515555 5155555 515555 515555 515555 5155555 5155555 5155555 51555555	1,944.55			1,658.50	1,658.50
	5,112			5,112.28	5,112
	2,96(			2,966.12	2,96
160.00	191			14,532.06	14,53
-	26.37	.51 26,373.51		26,373.51	26.373.51

Model         Model <th< th=""><th>Market         Market         Market&lt;</th><th>Fund         Name         Beg           Fund         Name         Beg           Ameri         Fund         Beg           Model         Parmanent         Fund           Model         Farmanent         Fund           Model         Fund         Subtotal           Model         Farmanent         Fund           Model         Funds         Subtotal           Model         Farmanent         Fund           Model         Fund         Farmanent           Model         Fund         Farmanent           Model         Farmanent         Fund           Model         Farmanent         Farmanent           Model         Farmanet</th><th>1</th><th></th><th></th><th></th><th></th><th></th><th></th><th></th><th></th><th></th><th></th></th<>	Market         Market<	Fund         Name         Beg           Fund         Name         Beg           Ameri         Fund         Beg           Model         Parmanent         Fund           Model         Farmanent         Fund           Model         Fund         Subtotal           Model         Farmanent         Fund           Model         Funds         Subtotal           Model         Farmanent         Fund           Model         Fund         Farmanent           Model         Fund         Farmanent           Model         Farmanent         Fund           Model         Farmanent         Farmanent           Model         Farmanet	1										
Particle (Monthaller)         Control	Manual Annual	Perpetual Care Trust (Non-exp.) Subtortal - Permanent Fund Capital Improvement Reserve Brever Creek Estatas Beond River Trait Sademak Improvement Fund Amual Street Maintenance Amual Street Maintenance Fublic Faller Maintenance Fublic Faller Maintenance Bridge Improvements E Second St Sudewald/Street Improvements		Monthly Revenues						1			easurer's rding Balance
Mathematication         Mathematic	Matrix         Matrix<	tal Improvement Reserve tal Improvement Reserve e River Trail and Singer Reconstruction walk Improvement Fund al Street Maintenance Le Raintenance e Improvements cond St Sidewalk/Street Improvements	446,282.93					446,282.93	446,282.83		446,282.93		446,282.93
Market Service         (12) Mit	Marken filter         (1)         <	502 Brewer Creek Estates 502 Brewer Creek Estates 504 Second Street Reconstruction 506 Sidewalk Improvement Fund 505 Annual Street Mathemanos 505 Annual Street Mathemanos 505 Bridge Improvements 503 Bridge Improvements 503 E Second St Sidewalk/Street Improvements 501 E Second St Sidewalk/Street Improvements	2,574,300.76	214,259.94		106 806 83		2 E00 7E2 07					
Market Marketone         Control	Maximum         District		1,237.64	0.88		1-00,000		1,238.52		• •	2,589,753.87	•	2,589,753.87
Section Sectin Section Sectin Section Section Section Section Section Section S	Mark Internation         Mark Internation<		(573.026.12)	•	•		•	(2,165.00)		,	(2,165.00)	1	(2,165.00
Model         Control         Control <thc< td=""><td>Market Mannen         (1)         &lt;</td><td></td><td>46,041.60</td><td>32.61</td><td></td><td></td><td></td><td>46.074.21</td><td></td><td></td><td>(573,026,12)</td><td></td><td>(573,026.12</td></thc<>	Market Mannen         (1)         <		46,041.60	32.61				46.074.21			(573,026,12)		(573,026.12
Electronic biology         Control         Contro         Control         Control	Registerior         Orbit		(8,191.62)	•	•	67,555.79		(75,747.41)		815.09	(74,932.32)		(74,932.32
Elevel 3         Second 3	Classed         Classed <t< td=""><td></td><td>42,733.86</td><td></td><td></td><td>• •</td><td></td><td>42 773 86</td><td>149.30</td><td></td><td>149.30</td><td>•</td><td>149.30</td></t<>		42,733.86			• •		42 773 86	149.30		149.30	•	149.30
Microbiolity Statistics         (30,000)         (30,00	Name         Control         C		•					Bring In		•	44,133.00		42,733.86
Microsoftent Index         03(400)         01(400)	With Weith Manualization         (10000)         (10000		•			•	•	•		•	•	•	
Million         Control         Control <t< td=""><td>Non-structure         Control         Control</td><td></td><td>(246,090.62)</td><td>•</td><td></td><td>4,570.00</td><td></td><td>(250,660.62)</td><td></td><td>•</td><td>(250.660.62)</td><td></td><td>1250.660.62</td></t<>	Non-structure         Control		(246,090.62)	•		4,570.00		(250,660.62)		•	(250.660.62)		1250.660.62
E. Function function         E. Function         Contraction         Contraction <thcontraction< th=""> <thcontraction< td="" th<=""><td>E. Name         E. Name         Distriction         Districion         <thdistricion< th=""> <thdistr< td=""><td></td><td>(3, 149.00) R83 926.00</td><td>4 405 043 50</td><td>•</td><td>-</td><td>•</td><td>(3,149.00)</td><td></td><td>•</td><td>(3,149.00)</td><td></td><td>(3,149.00</td></thdistr<></thdistricion<></td></thcontraction<></thcontraction<>	E. Name         E. Name         Distriction         Districion <thdistricion< th=""> <thdistr< td=""><td></td><td>(3, 149.00) R83 926.00</td><td>4 405 043 50</td><td>•</td><td>-</td><td>•</td><td>(3,149.00)</td><td></td><td>•</td><td>(3,149.00)</td><td></td><td>(3,149.00</td></thdistr<></thdistricion<>		(3, 149.00) R83 926.00	4 405 043 50	•	-	•	(3,149.00)		•	(3,149.00)		(3,149.00
Matterier         2.071 visci (minimum biological biolog	Maker (Aller         27/341         7/367/201          7/367/201 <t< td=""><td>537 E Twin Improvements</td><td>(38,385.29)</td><td>-</td><td></td><td>13,033.00</td><td></td><td>5,360,530,591</td><td></td><td>, ,</td><td>5,380,830.59</td><td></td><td>5,360,830.58</td></t<>	537 E Twin Improvements	(38,385.29)	-		13,033.00		5,360,530,591		, ,	5,380,830.59		5,360,830.58
Electrolity (Enertocing)         (51/3/1)(5) (53/3/3)         800000 (53/3/3)         (51/3/1)(5) (53/3/3)         (51/3/1)(5) (53/3/3)         (51/3/1)(5) (53/3/3)         (51/3/1)(5) (53/3/3)         (51/3/1)(5) (53/3/3)         (51/3/1)(5) (53/3/3)         (51/3/1)(5) (53/3/3)         (51/3/3/3) (53/3/3)         (51/3/3/3)         (51/3/3/3)         (51/3/3/3)         (51/3/3/3)         (51/3/3/3)         (51/3/3/3)         (51/3/3/3)         (51/3/3/3)         (51/3/3/3)         (51/3/3/3)         (51/3/3/3)         (51/3/3/3)         (51/3/3/3)         (51/3/3/3)         (51/3/3/3)         (51/3/3/3)         (51/3/3/3)         (51/3/3/3)         (51/3/3/3)         (5	Metrolity         Module         Modu	-	2,677,381.51	4,710,337.02	•	289,971.62		7,097,746.91		815.09	7,098,562.00		7,098,562.00
Current feature Status         Control         Contro         Control <thcontrol< t<="" td=""><td>Minimum         Minimum         <t< td=""><td>Toriae Funds</td><td></td><td></td><td></td><td></td><td></td><td></td><td></td><td></td><td></td><td></td><td></td></t<></td></thcontrol<>	Minimum         Minimum <t< td=""><td>Toriae Funds</td><td></td><td></td><td></td><td></td><td></td><td></td><td></td><td></td><td></td><td></td><td></td></t<>	Toriae Funds											
Clippendonic         2,73,20         0,400         2,73,20         2,400         2,50,30         2,50,50         2,50,50         2,50,50         2,50,50         2,50,50         2,50,50         2,50,50         2,50,50         2,50,50         2,50,50         2,50,50         2,50,50         2,50,50         2,50,50         2,50,50         <	Circle Function         Circle Fun	601D Electric Improvement Reserve		_		539,403,43		(355,730.09)	5,411,964.46	27,382.10	(328,347.99)	300,000.00	(28,347.95
0. Of Figure Notations         2.53.00         10.00         0.00000         0.0000         0.00000	Officient Statute         2010         100         000         00000         00000         00000         00000         00000         00000         00000         00000         00000         00000         00000         00000         00000         00000         00000         0000000 <t< td=""><td>Project Share Donations</td><td>13,263.53</td><td>484.00</td><td>• •</td><td>•</td><td></td><td>3,586,588,38</td><td></td><td>•</td><td>3,586,588.38</td><td>4</td><td>3,586,588.36</td></t<>	Project Share Donations	13,263.53	484.00	• •	•		3,586,588,38		•	3,586,588.38	4	3,586,588.36
Construction         Solution         17.8         Solution         17.8         Solution         17.8         Solution         Sol	Construction         Construction<	Green City Energy Donations	2,673.00	10.00	-			2,683.00			2.683.00		2 682 00
Sectore         377,561 (3) (45000)         377,561 (3) (45100)         371,164,46 (3) (411) (411)           L Ber Revenue Luxin         557,524 (3) (411)         1,423,456 (3) (411)         1,423,456 (3) (411)         1,423,456 (3) (411)         3,411,164,46 (3) (411,164)         3,411,164,40 (3) (411,164)         3,411,164,4	Montentier         Types         Sector         Sect	Construction of the second of	524.447.30	175.02	•			510.00			510.00		510.00
C Edenome         1,273(1):46         685.66         0,245(0)         1,271(55:37)         1,211(55:37)         <	Resonance University In Elements         1/27/2114         BEG         Image         L/27/2014         1/27/2014         1/27/2014         1/27/2014         1/27/2014         1/27/2014         1/27/2014         1/27/2014         1/2010/2014         1/20	Customer Deposit Trust	377,938.13	3,763.42			•	341 701 55			524,026.67	4	524,026.67
dial         Each         Litteria          Litteria         Lit	abb         Same time         Same series         Sam	Electric Economic Development	1,272,619.46	885.86	•	42,450.00		1,231,055.32		•	1,231,065.32		381,701.55
UBI/ End String         1.342,388.17         384.18.16         389.418.16         289.48.04         1.659.3725         5.281.54.06         1.522.10.56         5.281.54.16         1.522.10.56         5.281.54.16         1.522.10.56         5.281.54.16         1.522.10.56         5.281.54.16         1.522.10.56         5.281.54.16         1.522.10.56         5.281.54.16         1.522.10.56         5.281.54.16         1.522.10.56         5.281.54.16         1.522.10.56         5.281.54.16         1.522.10.56         5.281.54.16         1.522.10.56         5.281.54.16         1.522.10.56         5.281.54.16         1.522.10.56         5.281.54.16         1.522.10.56         5.281.54.16         1.522.71.56         5.281.54.16         1.522.71.56         5.281.54.16         1.522.71.56         5.281.54.16         1.522.71.56         5.281.54.16         1.522.71.56         5.281.54.16         1.522.71.56         5.881.52         1.522.71.56         5.881.52         1.522.71.56         5.881.52         1.522.71.56         5.881.52         1.562.54.17         1.516.34.41         1.516.34.41         1.516.34.41         1.516.34.41         1.516.34.41         1.516.34.41         1.516.34.41         1.516.34.41         1.516.34.41         1.516.34.41         1.516.34.41         1.516.34.41         1.516.34.41         1.516.34.41         1.516.34.41         1.516.34.41         1.516.	(10)         130,380 (1)	Subtotal - Electric Utility Fund			• •	982,450.08		5.384.582.36	5 411 064 46	27 342 10	5 411 DEA 40		- 144 044 44
Flag         Marcine         5.811 SM         Scalar SM (Second)         5.821 SM (Second)	Client         Client <thclient< th=""> <thclient< th=""> <thclient< td="" th<=""><td>602 Water Utility</td><td>1 342 398 97</td><td>306 419 16</td><td></td><td></td><td></td><td></td><td></td><td></td><td>04:400</td><td></td><td>04'10R'11/'C</td></thclient<></thclient<></thclient<>	602 Water Utility	1 342 398 97	306 419 16							04:400		04'10R'11/'C
International         (10363.03)         (145.000)         (150.000)	Constrained         Constrained <thconstrained< th=""> <thconstrained< th=""></thconstrained<></thconstrained<>	602A Water Plant Improvements	54,811,94			40'R04'R07		54.811.94	-	53,210.86	4,592,558.15		4,592,558.15
Clashing Celebraterin Marker Unling Marker Unling Marker Unling Marker Unling Marker Unling Marker Unling Schröding         Brit Schröding Schrö	Component         Component <thcomponent< th=""> <thcomponent< th=""> <thc< td=""><td></td><td>(20,920.75)</td><td>(445,000.00)</td><td>4</td><td></td><td></td><td>(465,920.75)</td><td></td><td></td><td>(465,920,75)</td><td></td><td>54,811,94</td></thc<></thcomponent<></thcomponent<>		(20,920.75)	(445,000.00)	4			(465,920.75)			(465,920,75)		54,811,94
Old         Victor         2,73,541,0         5,231,544,16         5,231,544,16         5,231,544,16         5,231,544,16         5,231,544,16         5,201,041,16         5,201,040,16         5,201,040,16         5,201,040,16         5,201,040,16         5,201,000,00         1,341,430         7,341,430	old         Value         2.737 (91:6)         (3.377 32)         2.837 (54.66)         7.832 (10:6)         7.831 (54.16)         7.841 (54.16) <th7< td=""><td>Water Equipment Replacement</td><td>289,507,10</td><td>184.52</td><td>' '</td><td></td><td></td><td>810,393.90</td><td></td><td></td><td>810,393.90</td><td></td><td>810,393.90</td></th7<>	Water Equipment Replacement	289,507,10	184.52	' '			810,393.90			810,393.90		810,393.90
W Utility         1.427.666.66         200.000.0         150.037.56         76.898.10         1.50.015.17         2.573.561.32         1.5.68.0.47         1.516.204.64         200.000.0           M Dott         1.427.666.66         200.000.1         1.60.015.17         2.573.561.32         1.5.68.0.47         1.516.204.64         200.000.0           M Dott         1.427.666.67         1.6.62.463.30         1.6.44.50         1.516.204.64         1.516.204.64         1.516.204.64         200.000.0           M Dott         1.800.72.04         1.80.72.30         1.81.73.30         1.516.202.64         1.516.202.64         1.516.202.64         1.5267.060.54         500.000.00           M Dott         1.800.72.04         1.81.73         1.800.22         1.737.134.06         1.737.134.06         1.5267.060.54         500.000.00           M Dott         1.868.77         1.868.67         1.16.83.73         1.366.82         1.366.82         1.366.82         1.366.82         1.366.82         1.366.82         1.366.82         1.366.82         1.366.82         1.3287.564.77         1.3289.82         200.000.00           M Dott         1.384.33         1.386.32         1.3366.82         1.3366.82         1.3369.82         2.327.567.130         1.3369.82         2.327.567.130         1.3369.82	Unity         1,273,661         200,000         150,001         150,001         151,004,61         151,004,61         151,004,61         200,000           Cubic         10,001         10,001         10,001         10,001         10,001         151,004,61         151		2,478,191.16	(58,397.32)	•	289,469.84		2,128,324.00	1	53,210.86	5,281,534,86		289,691.62 5 281 534 A6
Nond Shriling         (3,414,30)         (3,4	Root Statiling         (	603 Sewer Utility				- 76.889.10		1 500 815 17	581 10	16,490,47	1 510 201 04		
Inconvention         Inc.453.30         Inc.454.330         Inc.454.330         Inc.454.330         Inc.454.330         Inc.454.330         Inc.454.330         Inc.454.330         Inc.454.330         Inc.454.330         Inc.454.353         Inc.454.353         Inc.454.353         Inc.454.353         Inc.454.353         Inc.454.353         Inc.454.353         Inc.454.360         Inc.454.360         Inc.454.360         Inc.454.360         Inc.456.361.32         Inc.456.361.32 <thinc.456.361.32< th="">         Inc.456.361.32         In</thinc.456.361.32<>	Intervention         No.         No. <t< td=""><td>Sewer Bond Sinking</td><td></td><td>•</td><td></td><td></td><td></td><td>(3,414.98)</td><td>ŝ</td><td>things in a</td><td>(3,414,98)</td><td></td><td>1,/10,304.64</td></t<>	Sewer Bond Sinking		•				(3,414.98)	ŝ	things in a	(3,414,98)		1,/10,304.64
optic Server Trust         127,104.36         68,72         86,702.244         56,502.144         55,502.14         55,502.14         55,502.14         55,502.14         55,502.14         55,502.14         55,502.14         55,502.14         55,502.14         55,502.14         55,702.14         55,73,561.22         25,00,000         10,077,396.21         11,3,567,7080.64         10,077,396.21         11,3,567,7080.64         25,000,000         11,3,567,7080.64         25,000,000         11,3,567,7080.64         25,000,000         11,3,567,7080.64         25,000,000         11,3,567,7080.64         25,000,000         11,3,567,7080.64         25,000,000         11,3,567,7080.64         25,000,000         11,3,567,7080.64         25,000,000         11,3,567,7080.64         25,000,000         11,3,567,7080.64         25,000,000         11,3,567,7080.64         11,3,567,7080.64         11,3,567,7080.64         11,3,567,7080.64         11,3,567,7080.64         11,3,563,7	Biolocol         127,101.30         06.72         06.72.41         05.002.30         05.002.30         05.002.30         05.002.30         05.002.30         05.002.30         05.002.30         05.002.30         05.002.30         05.002.30         05.002.30         05.002.30         05.002.30         05.000.30         05.002.30         05.000.30         05.		585,022,24		-			162,453.30			162,453.30		162,453.30
Harmenter Highpannenter         1186.022.04         113.080.02	Alternet         136,02.04         132,03.06         132,03.06         132,02.06         136,02.04         132,02.06         136,02.04         132,02.06         136,02.04         132,02.06 <th< td=""><td>Interceptor Sewer Trust</td><td>127,104.36</td><td>89.72</td><td></td><td></td><td></td><td>127.194.08</td><td></td><td></td><td>585,022.24</td><td></td><td>585,022.24</td></th<>	Interceptor Sewer Trust	127,104.36	89.72				127.194.08			585,022.24		585,022.24
Diple         Zisse, 10, 250, 158, 66         Source on the second	Other Fertine         1.255,158         0.000000         1.154,463.59         7.6898:10         2.556,001         2.557,361.32         15,453.7         2.573,561.32         2.573,561.22         2.000000           0161         Finternal Savvice Funda         13,324,33         13,354,33         13,356,32         26,045,061,43	Sever Equipment Replacement Statistical - Secure (Mithy Econd						186,022.04			186,022.04		186.022.04
36/Feer Trust 36/Feer Trust 26/90.563 26 5,190.563 26 5,190.563 26 5,190.563 26 13,059 26 (5,226.47) 13,059.82 (5,226.47) 13,059.82 20,000.00 20,970.563 26 500,000.00 11,457,100.81 5,382,602.24 26,045,081.83 13,059.82 (5,226.47) 13,059.82 29,273,391,12 500,000 0 Leese Petry Cash & Cash Reg. Change 13,158 29 13,059.82 (5,226.47) 13,059.82 29,273,391,12 500,000 0 Computer Cesh Balance 20,050.00 11,457,100.81 5,382,502.24 26,045,081.83 20,273,391,12 500,000 0	Miller Trust       13.594.33       5,190.86       19.125.39       13.668.62       13.366.67       13.369.22       5.00.00       13.369.22       10.00.00       10.20.20.20       11.457.10.20       10.20.20       10.20.20       11.367.20       10.20.20       11.367.20       10.20.20       10.20.20.20       10.20.20.20       10.20.20.20					1,348,809.02	1.1	2,558,091.85		15,489.47	2,573,581.32 13 287 PBD 64		2,773,581.32
902 Medical/Floar Truet         13,354,33         5,190,366         19,125,26         13,886.82         (5,256,47)         13,886.82         5         13,886.82	902 Medical/Flux Truet         13.364.30         5,190.36         19.125.39         13.066.62         (5.256.47)         13.898.82           Subtidal - Internal Service Fundie         13.84.33         5,100.36         13.066.62         (5.256.47)         13.898.82           Subtidal - Internal Service Fundie         20.970.563.26         50.000.00         11.457.100.81         5.366.02.24         26.045.061.83         13.366.62         5.00.000.00         29.           Total         20.970.563.26         500.000.00         11.457.100.81         1.457.100.81         26.045.061.83         13.366.62         32.273.991.12         500.000.00         29.											1.1	13,101,000
ULX-0-0.00         0.130.583 26         500,000.00         11,457,100.81         6.382,602.24         26,045,081.83         (5,226,47)         13,898.82         500,000.00         29,273,991,12         500,000.00         29,273,991,12         500,000.00         29,273,991,12         500,000.00         29,273,991,12         500,000.00         29,273,991,12         500,000.00         29,273,991,12         500,000.00         29,273,991,12         500,000.00         29,273,991,12         500,000.00         29,273,991,12         500,000.00         29,273,991,12         500,000.00         29,273,991,12         500,000.00         29,273,991,12         500,000.00         29,273,991,12         500,000.00         29,273,991,12         500,000.00         29,272,991,12         500,000.00         29,272,991,12         500,000.00         29,272,991,12         500,000.00         29,272,991,12         500,000.00         29,272,991,12         500,000.00         29,272,991,12         500,000.00         29,272,991,12         500,000.00         29,272,991,12         500,000.00         29,272,991,12         500,000.00         29,272,991,12         500,000.00         29,272,991,12         500,000.00         29,272,991,12         500,000.00         29,272,991,12         500,000.00         29,272,991,12         500,000.00         29,272,991,12         500,000.00         29,272,991,12         500,000.00	Underward       0-190,583 26       500,000.00       11,657,10.81       6,382,602.24       26,045,061,85       13,896.82       (5,226,47)       13,896.82       590,000.00       29         20,970,583 26       500,000.00       11,657,10.81       6,382,602.24       26,045,061,85       29,273,991,12       500,000.00       29         1       Less Petry Cash Reg. Change       1       Computer Cash Belance       29,273,991,12       500,000.00       29,273,991,12       500,000.00       29,273,991,12       500,000.00       29,273,991,12       500,000.00       29,272,991,12       500,000.00       29,272,991,12       500,000.00       29,272,991,12       500,000.00       29,272,991,12       500,000.00       29,272,991,12       50,272,991,12       500,000.00       29,272,991,12       500,000.00       29,272,991,12       50,272,991,12       50,272,991,12       50,272,991,12       50,272,991,12       50,272,991,12       50,272,991,12       50,272,991,12       50,272,991,12       50,272,991,12       50,272,991,12       50,272,991,12       50,272,991,12       50,772,991,12       50,772,991,12       50,772,991,12       50,772,991,12       50,772,991,12       50,772,991,12       50,772,991,12       50,772,991,12       50,772,991,12       50,772,991,12       50,772,991,12       50,772,991,12       50,772,991,12       50,772,991,12       50,7	802	13,934.33	5,190.96			-	19,125.29		(5,226.47)	13,898.82		13.898.82
20,970,563.26         500,000.00         11,457,100.81         6,382,602.24         26,045,061.63         29,045,061.63         29,273,991.12         500,000.00         28,           Less Petry Cash & Cash & Cash Batance         Less Petry Cash & Cash Batance         29,045,061.63         21,100.00         29,272,991.12         500,000.00         29,           Computar Cash Batance         Computar Cash Batance         29,772,991.12         29,772,991.12         29,772,991.12         29,772,991.12	20,970,583.26         500,000.00         11,457,100.81         6.382,602.24         26,045,061.63         29,273,991.12         500,000.00         28,           Less         Pethy Cash & Cash Reg. Change         Less         Pethy Cash & Cash Reg. Change         (1,000.00)         29,273,991.12         500,000.00         28,           Computar Cash Belence         Computar Cash Belence         29,272,961.12         29,272,961.12         29,272,961.12         29,272,961.12         29,272,961.12         29,272,961.12         20,202,00         29,272,961.12         29,272,961.12         29,272,961.12         29,272,961.12         29,272,961.12         29,272,961.12         29,272,961.12         20,272,961.12         29,272,961.12         29,272,961.12         29,272,961.12         29,272,961.12         29,272,961.12         29,2772,961.12		13,834,33	5,190.96		•		19,125.29		(5,226.47)	13,898.62	*	13,898.82
(1,000.00) (1,000.00) (1,000.00)	(1,000.00)		ļļ	1-1-		- 6,382,602.24		26,045,081,83			29.273.991.12		29.773.991.12
N OR	29				Les	is Peth Cash & Cash Reo	Chanon				in roo and		
											(00.000.1)		
						Computer Cash Bala	5		-		29,272,991.12	-	

#### CITY OF WEBSTER CITY

#### **Bank Reconciliation Report**

#### Report Criteria:

Print Outstanding Checks and Deposits and Bank and Book Adjustments

GENERAL CHECKING (GENERAL CHECKING) (1)	
March 31, 2021	

Account: 00110000 Bank Account Number: 7021673

Outstandi			102,561.76 122,056.99 73,895.22 33,568.01 184,291.54	Total Rec	bursements: ustments:	10 1	0,688,154.82 0,618,481.36 .925,436.86 .00 .381,199.32	
				Outstanding	Deposits			
Deposit Number	Deposit Amount	Deposit Number	Deposit Amount	Deposit Number	Deposit Amount	Deposit Number	Deposit Amount	
18 1184	188.67 100.00-	1232 1233	1,551.23 1.00	1242 1243	13,793.07 3,530.80	– Total:	18,964.77	

Deposits cleared: 70 items Deposits Outstanding: 6 items

**Outstanding Checks** Check Check Check Check Check Check Check Check Number Amount Number Amount Number Amount Number Amount 6 559.90 2514 73.88 21362 21.47 51808 7.01 7 29.49 2516 184.73 21368 1.82 51842 45.58 8 29.45 2518 68.75 21796 46.03 52148 59.99 9 668.39 2519 18.47 50049 44.27 52249 7.28 1020 29.09 2546 65.00 50350 58.63 52296 74.44 1072 28.63 2547 32.50 50419 80.15 52555 32.31 1073 35,79 2548 215.00 50432 152.90 52557 25.00 1710 23.09 3754 55.41 50508 42.57 52814 88.87 1733 18.47 6804 28.63-50509 40.83 52900 29.62 1741 55.41 17532 247.00 50631 12.47 52934 54.42 1742 14.78 17542 97.12 50792 2.67 53208 111.27 1818 62.33 17791 64.67 50833 64.37 53242 13.59 1844 55.41 17939 1.86 50838 56.57 53285 6.00 1881 17.08 18050 71.73 50893 138.91 53306 72.35 1895 36.94 18333 49.48 50896 75.11 53452 34.78 1916 92.35 18616 2.25 50927 2.07 53534 76.38 2237 8.31 18738 39.35 51131 40.29 53551 15.21 2449 18.47 18760 44.22 51172 28,13 53637 5.17 2464 18.47 18862 68.08 51447 16.00 53693 132.41 2472 18.47 19009 377.00 51583 163.26 53704 83.58 2474 16.62 19329 11.93 51589 243.78 53752 2.87 2488 42.96 20274 62.14 51590 24.73 53783 1.32 2490 64.64 20489 274.07 51592 48.15 53811 166.00 2495 46.17 20538 31,15 51595 10,11 53818 61,147.67 2498 64.64 20570 71.91 51601 18,75 53832 35.31 2511 51.56 20579 75.00 51682 64.72 53891 90.33 2512 73.88 20909 69.01 51691 16.30 53921 136.62

CITY OF WEBSTER CITY

#### Bank Reconciliation Report

Page: 2 Apr 08, 2021, 08:21AM

Check Number	Check Amount	Check Number	Check Amount	Check Number	Check Amount	Check Number	Check Amount
54029	81.99	54129	200.00	54162	58.18	843738	33,230,39-
54098	3,776.67	54130	18,039.00	54187	467.90		
54109	150.00	54138	21,48	54217	30.00	Total:	73.895.22
54116	2,637.00	54154	9,078.75	401202	3,990.33	=	

Checks cleared: 258 items Checks Outstanding: 121 items

		Bank Adjustments	
Description	Amount	Description	Amount
CONG MEALS AR DD UTILITY DD	20.83- 1,255.51-	F TRUST PYMT CB DD ON 4/1	9,154.30 25,690.05
		Total:	33,568.01

**Book Adjustments** 

No book adjustments found!

\*\*\* Bank Balance does not equal Book Balance

\*\*\* Outstanding Deposit amount is incorrect

#### Report Criteria:

Print Outstanding Checks and Deposits and Bank and Book Adjustments



#### **RETURN SERVICE REQUESTED**

CITY OF WEBSTER CITY 400 SECOND ST PO BOX 217 WEBSTER CITY IA 50595-0217

# Statement Ending 03/31/2021

Page 1 of 38

\$500,000.00

Mai	naging You	r Accounts
	Customer Service	e (515)832-1133
	Telephone Banking	(800)260-8419
$\boxtimes$	Mailing Address	635 1st Street Webster City, IA 50595
	Online Banking	www.availa.bank

# Summary of Accounts

Account Type	Account Number	Ending Balance
PUBLIC FUNDS CHECKING	7021673	\$500,212.33

## PUBLIC FUNDS CHECKING-7021673

Account SL	ımmary		Interest Summary	
Date	Description	Amount	Description	Amount
03/01/2021	Beginning Balance	\$500,191.78	Annual Percentage Yield Earned	0.50%
	106 Credit(s) This Period	\$11,914,947.34	Interest Days	31
	274 Debit(s) This Period	\$11,914,926.79	Interest Earned Not Paid	\$0.00
03/31/2021	Ending Balance	\$500,212.33	Interest Paid This Period	\$212.33
			Interest Paid Year-to-Date	\$616.44

**Minimum Balance** 

#### Deposits

Date	Description	Amount
03/01/2021	Deposit	\$17,524.71
03/01/2021	Deposit	\$72,649.22
03/01/2021	Transfer Deposit	\$319.48
	From DDA XXXXXX1682	+
03/02/2021	Deposit	\$37,590.75
03/03/2021	Deposit	\$48,421.06
03/04/2021	Deposit	\$20,050.40
03/04/2021	Transfer Deposit	\$86,921.47
	From DDA XXXXX1682	· · · · · · · · · · · · · · · · · · ·
03/05/2021	Deposit	\$53,709.42
03/08/2021	Transfer Deposit	\$119,894.03
	From DDA XXXXXX1682	+ · · · · · · · · · · · · · · · · · · ·
03/09/2021	Deposit 3366	\$75,281.52
03/09/2021	Deposit	\$118,561.45
03/10/2021	Deposit	\$35,069.57
<u>03/11/2021</u>	Deposit	\$125,824.07
03/12/2021	Deposit	\$40,783.02
03/15/2021	Deposit	\$89,154.82
<u>03/16/2021</u>	Deposit	\$31,629.33
03/18/2021	Deposit	\$13,211.44
03/19/2021	Deposit	\$26,498.43
03/19/2021	Deposit	\$92,702.03
03/22/2021	Deposit	\$73,451.70
03/22/2021	Deposit	\$269.22





Page 3 of 38

# PUBLIC FUNDS CHECKING-7021673 (continued)

Date	Description	Amoun
03/22/2021	Transfer Deposit From DDA XXXXX1682	\$95,672.43
03/23/2021	Transfer Deposit From DDA XXXXX1682	\$755,158.78
03/24/2021	Transfer Deposit From DDA XXXXX1682	\$11,897.31
03/25/2021	Deposit	\$18,281.20
03/25/2021	Deposit	\$12,698.56
03/25/2021	Deposit	\$14,432.28
03/25/2021	Transfer Deposit From DDA XXXXXX1682	\$109,174.58
03/26/2021	Deposit	E10 404 44
03/29/2021	Deposit	\$16,481.14 \$39,270.62
03/30/2021	Deposit	\$17,315.41
03/30/2021	Deposit	\$517.31
03/31/2021	Deposit	\$23,836.05
03/31/2021	Accr Earning Pymt Added to Account	\$212.33
Electronic Date	Credits Description	
03/01/2021		Amount
	ACH Deposit PAYMENTECH DEPOSIT CITY OF WEBSTER CITY	\$3,689.59
03/01/2021	ACH Deposit ST OF IA-E.F.T. E.F.T. WEBSTER CITY CITY OF	\$60,376.91
03/01/2021	ACH Deposit ST OF IA-E.F.T. E.F.T. WEBSTER CITY CITY OF	\$16,590.98
03/02/2021	ACH Deposit PAYMENTECH DEPOSIT CITY OF WEBSTER CITY	\$3,608.23
03/02/2021	ACH Deposit PAYMENTECH DEPOSIT CITY OF WEBSTER CITY	\$720.67
03/02/2021	ACH Deposit PAYMENTECH DEPOSIT CITY OF WEBSTER CITY	\$1,175.36
03/03/2021	ACH Deposit PAYMENTECH DEPOSIT CITY OF WEBSTER CITY	\$5,803.94
03/03/2021	ACH Deposit PAYMENTECH DEPOSIT Webster Service Fee	\$1.46
03/03/2021	ACH Deposit PAYMENTECH DEPOSIT Webster City Govt	\$53.00
03/04/2021	ACH Deposit FCSAMERICA FCSA AFCSA EXP CITY OF WEBSTER CI	\$1,395.36
03/04/2021	ACH Deposit PAYMENTECH DEPOSIT CITY OF WEBSTER CITY	\$3,381.66
03/05/2021	ACH Deposit CAPTURIS BILL PAY CITY OF WEBSTER	\$834.17
03/05/2021	ACH Deposit PAYMENTECH DEPOSIT CITY OF WEBSTER CITY	\$1,905.78
03/05/2021	ACH Deposit	\$538.92
03/08/2021	THRIFTY WHITE DIRECT PAY City Of Webster Cit ACH Deposit EIRST STATE BANK CASH TRANS CITY OF WERDTER	\$20.83
03/08/2021	FIRST STATE BANK CASH TRANS CITY OF WEBSTER ACH Deposit PAYMENTECH DEPOSIT CITY OF WEBSTER CITY	\$1,214.79
03/08/2021	PAYMENTECH DEPOSIT CITY OF WEBSTER CITY ACH Deposit PAYMENTECH DEPOSIT Webster Service For	\$0.96
3/09/2021	PAYMENTECH DEPOSIT Webster Service Fee ACH Deposit PAYMENTECH DEPOSIT CITY OF WEBSTER CITY	\$5,354.12



Page 4 of 38

# PUBLIC FUNDS CHECKING-7021673 (continued)

	Description	Amoun
03/09/2021	ACH Deposit PAYMENTECH DEPOSIT CITY OF WEBSTER CITY	\$1,174.33
03/09/2021	ACH Deposit PAYMENTECH DEPOSIT CITY OF WEBSTER CITY	\$1,189.71
03/09/2021	ACH Deposit THE HANOR CO WI PAYABLES CITY OF WEBSTER CIT	\$839.18
03/10/2021	ACH Deposit Corn Belt Power AP CITY OF WEBSTER CITY	\$237.42
03/10/2021	ACH Deposit PAYMENTECH DEPOSIT CITY OF WEBSTER CITY	\$2,447.75
03/10/2021	ACH Deposit Webster City UTILITY CITY OF WEBSTER CITY U	\$108,093.86
03/11/2021	ACH Deposit GRAND TRUNK WEST PAYMENT CITY OF WEBSTER CIT	\$1,385.81
03/11/2021	ACH Deposit MEMBERS TRUST CO DEPOSIT CITY OF WEBSTER CIT	\$5,078.62
03/11/2021	ACH Deposit MEMBERS TRUST CO DEPOSIT CITY OF WEBSTER CIT	\$4,075.68
03/11/2021	ACH Deposit PAYMENTECH DEPOSIT CITY OF WEBSTER CITY	\$3,588.55
03/11/2021	ACH Deposit ST OF IA-E.F.T. E.F.T. WEBSTER CITY CITY OF	\$300.00
03/12/2021	ACH Deposit PAYMENTECH DEPOSIT CITY OF WEBSTER CITY	\$3,829.89
03/15/2021	ACH Deposit GRAND TRUNK WEST PAYMENT CITY OF WEBSTER CIT	\$1,413.83
03/15/2021	ACH Deposit HAMILTON COUNTY Treas Ord Webster City Corp.	\$105,209.56
03/15/2021	ACH Deposit MARY ANNS SPECIA USDA CITY OF WEBSTER CITY	\$8,403.36
03/15/2021	ACH Deposit PAYMENTECH DEPOSIT CITY OF WEBSTER CITY	\$1,804.71
03/16/2021	ACH Deposit CAPTURIS BILL PAY CITY OF WEBSTER	\$11,907.37
3/16/2021	ACH Deposit PAYMENTECH DEPOSIT CITY OF WEBSTER CITY	\$1,849.25
3/16/2021	ACH Deposit PAYMENTECH DEPOSIT CITY OF WEBSTER CITY	\$266.47
3/16/2021	ACH Deposit PAYMENTECH DEPOSIT CITY OF WEBSTER CITY	\$2,027.98
3/16/2021	ACH Deposit ST OF IA-E.F.T. E.F.T. WEBSTER CITY CITY OF	\$34,931.95
3/17/2021	ACH Deposit PAYMENTECH DEPOSIT CITY OF WEBSTER CITY	\$3,831.69
3/17/2021	ACH Deposit PAYMENTECH DEPOSIT Webster Service Fee	\$0.96
3/17/2021	ACH Deposit PAYMENTECH DEPOSIT Webster City Govt	\$35.00
3/18/2021	ACH Deposit PAYMENTECH DEPOSIT CITY OF WEBSTER CITY	\$2,066.16
3/18/2021	ACH Deposit WEBSTER CITY CREDITS Webster City	\$281,328.44
3/19/2021	ACH Deposit Corn Belt Power AP CITY OF WEBSTER CITY	\$90,504.46
3/19/2021	ACH Deposit MARY ANNS SPECIA WC ECONOM WEBSTER CITY	\$14,104.05



Page 5 of 38

\$30.00

# PUBLIC FUNDS CHECKING-7021673 (continued)

Date	Credits (continued) Description	Amoun
03/19/2021	ACH Deposit	\$2,601.7
	ST OF IA-E.F.T. E.F.T. WEBSTER CITY CITY OF	
03/19/2021	ACH Deposit Webster City UTILITY CITY OF WEBSTER CITY U	\$61,640.89
03/22/2021	ACH Deposit PAYMENTECH DEPOSIT CITY OF WEBSTER CITY	\$4,089.55
03/22/2021	ACH Deposit ST OF IA-E.F.T. E.F.T. WEBSTER CITY CITY OF	\$197.57
03/23/2021	ACH Deposit PAYMENTECH DEPOSIT CITY OF WEBSTER CITY	\$6,372.85
3/23/2021	ACH Deposit PAYMENTECH DEPOSIT Webster City Govt	\$50.00
03/23/2021	ACH Deposit PAYMENTECH DEPOSIT Webster Service Fee	\$1.38
03/23/2021	ACH Deposit	\$982.53
)3/23/2021	PAYMENTECH DEPOSIT CITY OF WEBSTER CITY	
-	ACH Deposit PAYMENTECH DEPOSIT CITY OF WEBSTER CITY	\$1,376.74
03/24/2021	ACH Deposit PAYMENTECH DEPOSIT CITY OF WEBSTER CITY	\$1,960.54
03/25/2021	ACH Deposit Corn Beit Power AP CITY OF WEBSTER CITY	\$213.00
03/25/2021	ACH Deposit PAYMENTECH DEPOSIT CITY OF WEBSTER CITY	\$1,678.53
03/26/2021	ACH Deposit FAREWAY STORES ACH CITY OF WEBSTER CITY U	\$8,747.77
03/26/2021	ACH Deposit PAYMENTECH DEPOSIT CITY OF WEBSTER CITY	\$2,959.24
03/29/2021	ACH Deposit PAYMENTECH DEPOSIT Webster Service Fee	\$2.83
03/29/2021	ACH Deposit	\$1,839.77
03/29/2021	PAYMENTECH DEPOSIT CITY OF WEBSTER CITY ACH Deposit	\$103.00
3/29/2021	PAYMENTECH DEPOSIT Webster City Govt ACH Deposit	\$60,376.91
	ST OF IA-E.F.T. E.F.T. WEBSTER CITY CITY OF	400,570.91
3/30/2021	ACH Deposit PAYMENTECH DEPOSIT CITY OF WEBSTER CITY	\$3,170.94
3/30/2021	ACH Deposit PAYMENTECH DEPOSIT CITY OF WEBSTER CITY	\$308.43
3/30/2021	ACH Deposit PAYMENTECH DEPOSIT CITY OF WEBSTER CITY	\$410.32
3/31/2021	ACH Deposit FCSAMERICA FCSA AFCSA EXP CITY OF WEBSTER CI	\$1,255.51
3/31/2021	ACH Deposit	\$4,589.00
3/31/2021	PAYMENTECH DEPOSIT CITY OF WEBSTER CITY Wire Dep-Domestic	\$5,608,154.88
3/31/2021	WIRE IN-D A DAVIDSON & CO-MKW Wire Dep-Domestic	\$3,043,796.00
	WIRE IN-D A DAVIDSON & CO-MKW	φο,υτο,/ 20.00
Date	Description	Amount
3/01/2021	ACH Payment RUAN, INCORPORAT PAYMENTS CITY OF WEBSTER CI	\$3,990.33
010010004		

ACH Payment

PAYMENTECH FEE Webster City Govt

03/03/2021



Page 6 of 38

# PUBLIC FUNDS CHECKING-7021673 (continued)

03/03/2021	ACH Payment	Amour
03/03/2021	PAYMENTECH FEE Webster Service Fee	\$30.0
03/04/2021	ACH Payment Webster City PAYROLL CITY OF WEBSTER CITY	\$111,036.7
03/05/2021	ACH Payment	A 105 0
	Xpress Bill Pay BILLING Webster City	\$465.2
03/08/2021	ACH Payment IA CHILD SUPPORT CHILD SUPP CITY OF WEBSTER	\$532.1
03/08/2021	ACH Payment IA DEPT OF REV IA REV PAY WEBSTER CITY CITY	\$6,727.0
03/11/2021	ACH Payment IA DEPT OF REV IA REV PAY WEBSTER CITY CITY	\$12,694.0
03/11/2021	ACH Payment	\$3,421.0
03/11/2021	IA DEPT OF REV IA REV PAY WEBSTER CITY CITY ACH Payment	
	IA DEPT OF REV IA REV PAY WEBSTER CITY CITY	\$3,637.00
03/11/2021	ACH Payment IRS USATAXPYMT CITY OF WEBSTER CITY	\$34,371.37
03/18/2021	ACH Payment IA DEPT OF REV IA REV PAY WEBSTER CITY CITY	\$6,396.00
03/18/2021	ACH Payment IPERS PAYROLL CITY OF WEBSTER CITY	\$37,492.00
03/18/2021	ACH Payment	\$106,015.00
03/19/2021	Webster City PAYROLL CITY OF WEBSTER CITY ACH Payment	\$32,697.16
03/22/2021	IRS USATAXPYMT CITY OF WEBSTER CITY ACH Payment	\$3,000.00
0000000	CITY OF WEBSTER USDA TRANS CHECKING * * * 1673	\$3,000.00
03/22/2021	ACH Payment IA CHILD SUPPORT CHILD SUPP CITY OF WEBSTER	\$532.14
03/22/2021	ACH Payment USDA RD RUS PAYMENT WEBSTER CITY, CITY	\$16,806.72
03/23/2021	ACH Payment NORTH IOWA MUNIC ACH Collec Webster City	\$660,260.68
3/24/2021	ACH Payment	\$9,668.00
	IA DEPT OF REV IA REV PAY WEBSTER CITY CITY	· · · · · · · · · · · · · · · · · · ·
Other Debit Date	s Description	<b>•</b>
3/02/2021	Transfer Withdrawal	Amount \$42,616.28
3/03/2021	To DDA XXXXXX1682 Transfer Withdrawal	
0/05/0004	To DDA XXXXXX1682	\$53,691.51
3/05/2021	Transfer Withdrawal To DDA XXXXXX1682	\$42,690.27
3/09/2021	Transfer Withdrawal To DDA XXXXX1682	\$178,994.76
3/10/2021	Transfer Withdrawal To DDA XXXXXX1682	\$131,085.61
3/11/2021	Transfer Withdrawal	\$70,536.32
3/12/2021	To DDA XXXXX1682 Dep Item Rtn ACH	\$269.22
3/12/2021	Webster City UTILITY BENITEZ, GUADALUPE	
JI TZIZUZ I	Transfer Withdrawal To DDA XXXXXX1682	\$36,876.96
3/12/2021		



Page 7 of 38

# PUBLIC FUNDS CHECKING-7021673 (continued)

<b>Other Debi</b>	ts (continued)	
Date	Description <sup>2</sup>	Amoun
03/16/2021	Transfer Withdrawal To DDA XXXXX1682	\$82,612.35
03/17/2021	Transfer Withdrawal To DDA XXXXX1682	\$3,501.96
03/18/2021	Transfer Withdrawal To DDA XXXXX1682	\$144,945.82
03/19/2021	Transfer Withdrawal To DDA XXXXX1682	\$89,582.13
03/22/2021	Dep Item Rtn ACH Webster City UTILITY CHALFANT, BURNITH-NSF	\$517.31
03/22/2021	Dep Item Ret Chrg	\$5.00
03/26/2021	Transfer Withdrawal To DDA XXXXX1682	\$23,679.67
03/29/2021	Transfer Withdrawal To DDA XXXXXX1682	\$49,669.26
03/30/2021	Transfer Withdrawal To DDA XXXXX1682	\$20,931.58
03/31/2021	Transfer Withdrawal To DDA XXXXX1682	\$8,679,828.11

#### **Checks Cleared**

1824       03/01/2021       \$43.86       2524       03/22/2021       \$184.01       54041       03/08/2021       \$1,500.74         2445'       03/01/2021       \$287.95       2552       03/22/2021       \$51.26       54043       03/02/2021       \$75.00         2473'       03/01/2021       \$161.42       2527       03/22/2021       \$234.28       54044       03/02/2021       \$901.85         2480'       03/01/2021       \$81.16       2528       03/22/2021       \$903.86       54045       03/08/2021       \$901.85         2480'       03/01/2021       \$92.35       2530       03/24/2021       \$65.00       54044       03/08/2021       \$801.85         2489'       03/01/2021       \$92.35       2530       03/24/2021       \$85.00       54044       03/08/2021       \$827.37         2449'       03/01/2021       \$24.64       2531       03/24/2021       \$32.00       54049       03/08/2021       \$45.33       33.33         2442       03/09/2021       \$83.11       2533       03/24/2021       \$32.00       54049       03/08/2021       \$46.00         2493'       03/11/2021       \$161.65       5586'       03/04/2021       \$102.67       \$40550       30/08/2021	<u>Check Nbr</u>	Date	Amount	Check Nbr	Date	Amount	_ Check Nbr	Date	Amount
2445         03/01/2021         \$267.95         2525         03/24/2021         \$56.56         54042         03/08/2021         \$13,833.32           2468*         03/03/2021         \$287.95         2526         03/22/2021         \$51.26         54043         03/23/2021         \$75.00           2473*         03/01/2021         \$81.16         2528         03/23/2021         \$93.96         54046         03/08/2021         \$80.16           2486*         03/01/2021         \$82.26         2529         03/23/2021         \$80.50         54046         03/09/2021         \$88.92           2489*         03/01/2021         \$80.46         2531         03/23/2021         \$82.20         54048         03/08/2021         \$88.72           2491*         03/10/2021         \$204.53         2532         03/24/2021         \$215.00         54049         03/08/2021         \$88.72           2491*         03/10/2021         \$204.53         2532         03/24/2021         \$215.00         54049         03/08/2021         \$88.72           2494         03/09/2021         \$204.53         25300         03/17/2021         \$15.63         54046         03/08/2021         \$16.65           24949         03/11/2021         \$17.35	1824	03/01/2021	\$43.86	2524	03/22/2021	\$184.01	54041	03/08/2021	
2473*         03/01/2021         \$161.42         2527         03/22/2021         \$234.29         54044         03/09/2021         \$241.19           2480*         03/02/2021         \$81.16         2528         03/23/2021         \$93.96         54045         03/09/2021         \$901.85           2446*         03/09/2021         \$92.35         2530         03/24/2021         \$82.26         54044         03/09/2021         \$88.92           2449*         03/09/2021         \$84.64         2531         03/24/2021         \$82.05         54044         03/09/2021         \$88.72           2491*         03/10/2021         \$46.64         2531         03/23/2021         \$215.00         54049         03/08/2021         \$827.27           2493         03/11/2021         \$77.34         25320         03/23/2021         \$215.00         54050         03/08/2021         \$136.57           2494         03/03/02021         \$234.3         53886*         03/24/2021         \$102.67         54050         03/09/2021         \$131.51           2496         03/11/2021         \$94.53         53886*         03/04/2021         \$244.4         54053         03/09/2021         \$256.63           2497         03/11/2021         \$146.59				2525	03/24/2021	\$56.56	54042	03/08/2021	
2473         03/01/2021         \$161.42         2527         03/22/2021         \$234.29         54044         03/09/2021         \$241.19           2480*         03/02/2021         \$81.16         2528         03/23/2021         \$108.10         54045         03/03/2021         \$80.82           2486*         03/01/2021         \$92.35         2530         03/24/2021         \$65.00         54047         03/08/2021         \$88.92           2487         03/09/2021         \$64.64         2531         03/24/2021         \$565.00         54047         03/08/2021         \$66.83/31           2489*         03/10/2021         \$204.53         2532         03/24/2021         \$32.00         54049         03/08/2021         \$68.313           2492         03/09/2021         \$83.11         2533         03/22/2021         \$21.50         54050         03/08/2021         \$44.03           2494         03/30/2021         \$77.34         53360*         03/01/2021         \$1102.67         54052         03/09/2021         \$136.57           2496         03/15/2021         \$33.25         53906*         03/01/2021         \$24.45         54056         03/09/2021         \$131.51           2496         03/15/2021         \$130.25			\$287.95	2526	03/22/2021	\$51.26	54043	03/23/2021	
2486*         03/11/2021         \$92.26         2529         03/23/2021         \$108.10         54046         03/09/2021         \$88.92           2487         03/09/2021         \$82.35         2530         03/24/2021         \$65.00         54047         03/09/2021         \$84.64           2489*         03/11/2021         \$64.64         2531         03/23/2021         \$232.00         54049         03/08/2021         \$827.27           2491*         03/10/2021         \$204.53         2532         03/23/2021         \$232.00         54049         03/08/2021         \$40.00           2492         03/09/2021         \$83.11         2533         03/23/2021         \$215.00         54050         03/08/2021         \$40.00           2494         03/30/2021         \$236.34         53588*         03/24/2021         \$102.67         54052         03/09/2021         \$136.57           2496*         03/11/2021         \$94.53         53806*         03/04/2021         \$2445         503/09/2021         \$136.57           2496*         03/11/2021         \$94.53         53806*         03/04/2021         \$2645         03/08/2021         \$252.63           2497         03/11/2021         \$164.63         53940'         03/04/2021 <td>2473*</td> <td></td> <td>\$161.42</td> <td>2527</td> <td>03/22/2021</td> <td>\$234.29</td> <td>54044</td> <td>03/09/2021</td> <td></td>	2473*		\$161.42	2527	03/22/2021	\$234.29	54044	03/09/2021	
2487         03/09/2021         \$92.35         2530         03/24/2021         \$66.00         54047         03/08/2021         \$164.30           2489*         03/11/2021         \$64.64         2531         03/23/2021         \$27.155.24         54048         03/08/2021         \$827.27           2491*         03/10/2021         \$204.53         2532         03/24/2021         \$32.00         54049         03/08/2021         \$\$68.31.3           2492         03/09/2021         \$83.11         2533         03/23/2021         \$215.00         54050         03/08/2021         \$\$68.33.33           2493         03/11/2021         \$\$77.34         53500*         03/11/2021         \$165.91         54051         03/08/2021         \$\$40.50           2494         03/30/2021         \$236.34         53588*         03/08/2021         \$215.00         54054         03/08/2021         \$\$131.51           2496*         03/11/2021         \$94.53         53806*         03/01/2021         \$20.44         54055         03/09/2021         \$\$255.63           2494*         03/08/2021         \$94.53         53806*         03/04/2021         \$712.18         54055         03/08/2021         \$\$252.63           2494*         03/08/2021         <			\$81.16	2528	03/23/2021	\$93.96	54045	03/08/2021	\$901.85
2489*         03/11/2021         \$64.64         2531         03/23/2021         \$27,155.24         54048         03/08/2021         \$827.27           2491*         03/10/2021         \$204.53         2532         03/23/2021         \$32.00         54048         03/08/2021         \$5,833.33           2492         03/09/2021         \$83.11         2533         03/23/2021         \$215.00         54049         03/08/2021         \$40.00           2493         03/11/2021         \$77.34         53500*         03/17/2021         \$166.91         54055         03/08/2021         \$136.57           2494         03/30/2021         \$236.34         53588*         03/24/2021         \$102.67         54055         03/09/2021         \$131.51           2496*         03/11/2021         \$94.53         53885*         03/08/2021         \$54053         03/08/2021         \$136.67           2499*         03/15/2021         \$160.59         53940*         03/04/2021         \$12.18         54056         03/08/2021         \$455.63           2497         03/11/2021         \$33.25         53941         03/05/2021         \$21.18         54056         03/08/2021         \$46.59           2500         03/08/2021         \$64.64         53946	2486*	03/11/2021	\$92.26	2529	03/23/2021	\$108.10	54046	03/09/2021	\$88.92
2491*         03/10/2021         \$204.53         2532         03/24/2021         \$32.00         54049         03/08/2021         \$5,833.33           2492         03/09/2021         \$83.11         2533         03/23/2021         \$215.00         54050         03/08/2021         \$40.00           2493         03/11/2021         \$77.34         53500*         03/11/2021         \$166.91         54050         03/08/2021         \$136.57           2494         03/30/2021         \$236.34         53588*         03/04/2021         \$102.67         54052         03/09/2021         \$525.63           2496*         03/11/2021         \$94.53         53885*         03/06/2021         \$526.63         03/08/2021         \$525.63           2497         03/11/2021         \$94.53         53906*         03/01/2021         \$712.18         54055         03/15/2021         \$46.00           2500         03/25/2021         \$33.25         53941         03/05/2021         \$712.18         54056         03/08/2021         \$48.59           2501         03/08/2021         \$64.64         53945*         03/09/2021         \$75.52         54057         03/09/2021         \$315.20           2502         03/08/2021         \$84.48         53964* </td <td>-</td> <td></td> <td></td> <td>2530</td> <td>03/24/2021</td> <td>\$65.00</td> <td>54047</td> <td>03/08/2021</td> <td>\$164.30</td>	-			2530	03/24/2021	\$65.00	54047	03/08/2021	\$164.30
2492         03/09/2021         \$83.11         2533         03/23/2021         \$215.00         54050         03/09/2021         \$40.00           2493         03/01/2021         \$77.34         53500*         03/11/2021         \$156.91         54050         03/09/2021         \$136.57           2494         03/01/2021         \$236.34         53588*         03/24/2021         \$102.67         54052         03/09/2021         \$131.51           2496*         03/11/2021         \$94.53         53806*         03/08/2021         \$24053         03/09/2021         \$525.63           2499*         03/15/2021         \$160.59         53940*         03/04/2021         \$712.18         54055         03/08/2021         \$46.00           2500         03/25/2021         \$33.25         53941         03/05/2021         \$21.55         54057         03/08/2021         \$48.59           2501         03/08/2021         \$64.64         53945*         03/08/2021         \$21.57         54058         03/09/2021         \$319.20           2502         03/08/2021         \$3685*         03/02/2021         \$21.50         54059         03/09/2021         \$30.83           2504         03/08/2021         \$3865*         03/09/2021         \$21.50<			\$64.64	2531	03/23/2021	\$27,155.24	54048	03/08/2021	\$827.27
2493         03/11/2021         \$77.34         53500*         03/17/2021         \$156.91         54051         03/08/2021         \$136.57           2494         03/30/2021         \$236.34         53588*         03/24/2021         \$102.67         54052         03/09/2021         \$131.51           2496*         03/11/2021         \$94.53         53885*         03/08/2021         \$22.44         54053         03/09/2021         \$525.63           2497         03/11/2021         \$94.53         53906*         03/04/2021         \$54055         03/08/2021         \$46.00           2499*         03/15/2021         \$160.59         53940*         03/04/2021         \$712.18         54055         03/08/2021         \$46.00           2500         03/08/2021         \$33.25         53941         03/05/2021         \$21.38.50         54056         03/08/2021         \$48.59           2501         03/08/2021         \$44.48         53961*         03/02/2021         \$21.57         54058         03/09/2021         \$319.20           2502         03/08/2021         \$48.48         53961*         03/02/2021         \$21.50         54059         03/09/2021         \$319.20           2504         03/08/2021         \$85.42         53996*	2491*	03/10/2021		2532	03/24/2021	\$32.00	54049	03/08/2021	\$5,833.33
2494         03/30/2021         \$236.34         53588*         03/24/2021         \$102.67         54052         03/09/2021         \$131.51           2496*         03/11/2021         \$94.53         53885*         03/08/2021         \$29.44         54053         03/09/2021         \$525.63           2497         03/11/2021         \$94.53         53906*         03/01/2021         \$712.18         54055         03/08/2021         \$999.00           2499*         03/15/2021         \$160.59         53940*         03/04/2021         \$712.18         54055         03/08/2021         \$46.00           2500         03/25/2021         \$33.25         53941         03/05/2021         \$715.52         54057         03/09/2021         \$319.20           2502         03/08/2021         \$44.48         53945*         03/08/2021         \$272.57         54057         03/09/2021         \$319.20           2503         03/09/2021         \$16.16         53968*         03/02/2021         \$272.57         54055         03/09/2021         \$372.42           2505         03/08/2021         \$226.41         53998*         03/01/2021         \$118.33.29         54066         03/11/2021         \$171.00           2507         03/08/2021				2533	03/23/2021	\$215.00	54050	03/09/2021	\$40.00
2496*         03/11/2021         \$94.53         53885*         03/08/2021         \$29.44         54053         03/09/2021         \$525.63           2497         03/11/2021         \$94.53         53906*         03/01/2021         \$54054         03/08/2021         \$525.63           2499*         03/15/2021         \$160.59         53940*         03/04/2021         \$712.18         54055         03/08/2021         \$46.00           2500         03/25/2021         \$33.25         53941         03/05/2021         \$2,138.50         54056         03/08/2021         \$48.59           2501         03/08/2021         \$64.64         53945*         03/02/2021         \$75.52         54057         03/09/2021         \$319.20           2502         03/08/2021         \$48.48         53965*         03/02/2021         \$272.57         54058         03/09/2021         \$20.83           2504         03/08/2021         \$85.42         53986*         03/01/2021         \$112.50         54060         03/09/2021         \$20.83           2505         03/08/2021         \$85.42         53996*         03/01/2021         \$111,83.29         540662         03/11/2021         \$171.00           2506         03/15/2021         \$98.24         539			\$77.34			\$156.91	54051	03/08/2021	\$136.57
2497         03/11/2021         \$94.53         53906*         03/01/2021         \$54,073.32         54054         03/08/2021         \$999.00           2499*         03/15/2021         \$160.59         53940*         03/04/2021         \$712.18         54055         03/15/2021         \$46.00           2500         03/25/2021         \$33.25         53941         03/05/2021         \$2,138.50         54056         03/08/2021         \$48.59           2501         03/08/2021         \$64.64         53945*         03/08/2021         \$75.52         54057         03/09/2021         \$319.20           2502         03/08/2021         \$48.48         53961*         03/02/2021         \$272.57         54058         03/09/2021         \$27.37           2503         03/08/2021         \$85.42         53986*         03/02/2021         \$125.00         54059         03/09/2021         \$90.83           2504         03/08/2021         \$226.41         539986*         03/01/2021         \$805.36         54060         03/09/2021         \$372.42           2506         03/15/2021         \$98.24         53996*         03/01/2021         \$111,83.29         54062         03/11/2021         \$171.00           2507         03/09/2021 <td< td=""><td></td><td></td><td>\$236.34</td><td></td><td></td><td>\$102.67</td><td>54052</td><td>03/09/2021</td><td>\$131.51</td></td<>			\$236.34			\$102.67	54052	03/09/2021	\$131.51
2497         03/11/2021         \$94.53         53906*         03/01/2021         \$54,073.32         54054         03/08/2021         \$999.00           2499*         03/15/2021         \$160.59         53940*         03/04/2021         \$712.18         54055         03/15/2021         \$46.00           2500         03/25/2021         \$33.25         53941         03/05/2021         \$2,138.50         54056         03/08/2021         \$48.59           2501         03/08/2021         \$64.64         53945*         03/02/2021         \$75.52         54057         03/09/2021         \$319.20           2502         03/08/2021         \$48.48         53961*         03/02/2021         \$215.00         54058         03/09/2021         \$27.37           2503         03/08/2021         \$85.42         53986*         03/01/2021         \$125.00         54050         03/09/2021         \$372.42           2505         03/08/2021         \$226.41         53996*         03/01/2021         \$250.00         540661         03/09/2021         \$55.64           2506         03/15/2021         \$98.24         53996*         03/01/2021         \$111,833.29         54062         03/11/2021         \$171.00           2508         03/15/2021 <t< td=""><td></td><td></td><td>\$94.53</td><td></td><td></td><td>\$29.44</td><td>54053</td><td></td><td>\$525.63</td></t<>			\$94.53			\$29.44	54053		\$525.63
2500         03/25/2021         \$33.25         53941         03/05/2021         \$2,138.50         54056         03/08/2021         \$48.59           2501         03/08/2021         \$64.64         53945*         03/08/2021         \$75.52         54057         03/09/2021         \$319.20           2502         03/08/2021         \$48.48         53961*         03/02/2021         \$272.57         54058         03/09/2021         \$27.37           2503         03/09/2021         \$16.16         53968*         03/02/2021         \$125.00         54059         03/09/2021         \$90.83           2504         03/08/2021         \$85.42         53986*         03/01/2021         \$805.36         54060         03/10/2021         \$372.42           2505         03/08/2021         \$226.41         53993*         03/09/2021         \$250.00         54061         03/09/2021         \$372.42           2506         03/15/2021         \$98.24         53996*         03/01/2021         \$111.833.29         54062         03/11/2021         \$171.00           2507         03/09/2021         \$96.97         54000*         03/01/2021         \$10,120.00         54064         03/09/2021         \$10,120.00           2509         03/15/2021         <				53906*	03/01/2021	\$54,073.32	54054	03/08/2021	
2501         03/08/2021         \$64.64         53945*         03/08/2021         \$75.52         54057         03/09/2021         \$319.20           2502         03/08/2021         \$48.48         53961*         03/02/2021         \$272.57         54058         03/09/2021         \$27.37           2503         03/09/2021         \$16.16         53968*         03/02/2021         \$125.00         54059         03/09/2021         \$90.83           2504         03/08/2021         \$226.41         53993*         03/09/2021         \$200.00         54060         03/10/2021         \$90.83           2506         03/08/2021         \$226.41         53993*         03/09/2021         \$200.00         54060         03/10/2021         \$372.42           2506         03/15/2021         \$98.24         53996*         03/01/2021         \$111,833.29         54062         03/11/2021         \$17.100           2507         03/09/2021         \$96.97         54000*         03/08/2021         \$200.00         54064         03/09/2021         \$10,120.00           2508         03/15/2021         \$65.00         54004*         03/08/2021         \$107.14         54065         03/08/2021         \$147.01           2509         03/10/2021		03/15/2021		53940*	03/04/2021	\$712.18	54055	03/15/2021	\$46.00
2502       03/08/2021       \$48.48       53961*       03/02/2021       \$272.57       54058       03/09/2021       \$27.37         2503       03/09/2021       \$16.16       53968*       03/02/2021       \$125.00       54059       03/09/2021       \$29.83         2504       03/08/2021       \$85.42       53986*       03/01/2021       \$805.36       54060       03/10/2021       \$372.42         2505       03/08/2021       \$226.41       53993*       03/09/2021       \$250.00       54061       03/09/2021       \$55.64         2506       03/15/2021       \$98.24       53996*       03/01/2021       \$1111,833.29       54062       03/11/2021       \$1171.00         2507       03/09/2021       \$96.97       54000*       03/01/2021       \$107.14       54063       03/09/2021       \$10,120.00         2508       03/15/2021       \$65.00       54016*       03/18/2021       \$10,221       \$1147.01         2509       03/09/2021       \$31.50       54016*       03/18/2021       \$1,329.22       54065       03/15/2021       \$355.00         2510       03/09/2021       \$215.00       54032*       03/01/2021       \$40.00       54066       03/08/2021       \$17*00         2						\$2,138.50	54056	03/08/2021	\$48.59
2503         03/09/2021         \$16.16         53968*         03/02/2021         \$125.00         54059         03/09/2021         \$90.83           2504         03/08/2021         \$85.42         53986*         03/01/2021         \$805.36         54060         03/10/2021         \$372.42           2505         03/08/2021         \$226.41         53993*         03/09/2021         \$250.00         54061         03/09/2021         \$55.64           2506         03/15/2021         \$98.24         53996*         03/01/2021         \$111,833.29         54062         03/11/2021         \$171.00           2507         03/09/2021         \$96.97         54000*         03/01/2021         \$107.14         54063         03/09/2021         \$10,120.00           2508         03/15/2021         \$65.00         54016*         03/18/2021         \$107.14         54063         03/09/2021         \$10,120.00           2509         03/10/2021         \$131.50         54016*         03/18/2021         \$107.14         54065         03/08/2021         \$10,120.00           2510         03/09/2021         \$31.50         54016*         03/18/2021         \$1,329.22         54065         03/15/2021         \$147.01           2510*         03/09/2021			\$64.64	53945*	03/08/2021	\$75.52	54057	03/09/2021	\$319.20
2504         03/08/2021         \$85.42         53986*         03/01/2021         \$805.36         54060         03/10/2021         \$372.42           2505         03/08/2021         \$226.41         53993*         03/09/2021         \$250.00         54060         03/10/2021         \$372.42           2506         03/15/2021         \$226.41         53993*         03/09/2021         \$250.00         54061         03/09/2021         \$55.64           2506         03/15/2021         \$98.24         53996*         03/01/2021         \$111,833.29         54062         03/11/2021         \$171.00           2507         03/09/2021         \$96.97         54000*         03/01/2021         \$107.14         54063         03/09/2021         \$10,120.00           2508         03/15/2021         \$65.00         54004*         03/08/2021         \$200.00         54064         03/09/2021         \$147.01           2509         03/10/2021         \$31.50         54016*         03/18/2021         \$1,329.22         54065         03/15/2021         \$147.01           2510         03/09/2021         \$215.00         54032*         03/01/2021         \$40.00         54066         03/08/2021         \$17.00           2513*         03/25/2021		and the second se	\$48.48	53961*	03/02/2021	\$272.57	54058	03/09/2021	\$27.37
2505         03/08/2021         \$226.41         53993*         03/09/2021         \$250.00         54061         03/09/2021         \$55.64           2506         03/15/2021         \$98.24         53996*         03/01/2021         \$111,833.29         54062         03/11/2021         \$1171.00           2507         03/09/2021         \$96.97         54000*         03/01/2021         \$107.14         54063         03/09/2021         \$10,120.00           2508         03/15/2021         \$65.00         54004*         03/08/2021         \$200.00         54064         03/09/2021         \$10,120.00           2509         03/10/2021         \$31.50         54016*         03/18/2021         \$1,329.22         54065         03/15/2021         \$147.01           2509         03/10/2021         \$31.50         54016*         03/18/2021         \$1,329.22         54065         03/15/2021         \$355.00           2510         03/09/2021         \$215.00         54032*         03/01/2021         \$40.00         54066         03/08/2021         \$17.00           2513*         03/25/2021         \$360.95         54034*         03/12/2021         \$2,244.28         54067         03/08/2021         \$2,345.00           2517*         03/25/2021 </td <td>2503</td> <td></td> <td></td> <td>53968*</td> <td>03/02/2021</td> <td>\$125.00</td> <td>54059</td> <td>03/09/2021</td> <td>\$90.83</td>	2503			53968*	03/02/2021	\$125.00	54059	03/09/2021	\$90.83
2506         03/15/2021         \$98.24         53996*         03/01/2021         \$111,833.29         54062         03/11/2021         \$171.00           2507         03/09/2021         \$96.97         54000*         03/01/2021         \$111,833.29         54062         03/11/2021         \$171.00           2508         03/15/2021         \$96.97         54000*         03/01/2021         \$107.14         54063         03/09/2021         \$10,120.00           2508         03/15/2021         \$65.00         54004*         03/08/2021         \$200.00         54064         03/09/2021         \$1147.01           2509         03/10/2021         \$31.50         54016*         03/18/2021         \$1,329.22         54065         03/15/2021         \$355.00           2510         03/09/2021         \$215.00         54032*         03/01/2021         \$40.00         54066         03/08/2021         \$17.00           2513*         03/25/2021         \$360.95         54034*         03/12/2021         \$2,244.28         54067         03/08/2021         \$5,745.70           2515*         03/25/2021         \$51.56         54035         03/05/2021         \$100.00         54068         03/03/2021         \$240.00           2517*         03/25/2021 <td></td> <td></td> <td>\$85.42</td> <td>53986*</td> <td>03/01/2021</td> <td>\$805.36</td> <td>54060</td> <td>03/10/2021</td> <td>\$372.42</td>			\$85.42	53986*	03/01/2021	\$805.36	54060	03/10/2021	\$372.42
2507         03/09/2021         \$96.97         54000*         03/01/2021         \$107.14         54063         03/09/2021         \$10,120.00           2508         03/15/2021         \$65.00         54004*         03/08/2021         \$200.00         54064         03/09/2021         \$10,120.00           2509         03/10/2021         \$31.50         54004*         03/08/2021         \$200.00         54064         03/09/2021         \$147.01           2509         03/10/2021         \$31.50         54016*         03/18/2021         \$1,329.22         54065         03/15/2021         \$355.00           2510         03/09/2021         \$215.00         54032*         03/01/2021         \$40.00         54066         03/08/2021         \$17.00           2513*         03/25/2021         \$360.95         54034*         03/12/2021         \$2,244.28         54067         03/08/2021         \$5,745.70           2515*         03/25/2021         \$51.56         54035         03/05/2021         \$18.52         54068         03/03/2021         \$240.00           2517*         03/25/2021         \$68.75         54036         03/05/2021         \$100.00         54069         03/09/2021         \$2,345.00           2520*         03/24/2021		03/08/2021	\$226.41	53993*	03/09/2021	\$250.00	54061	03/09/2021	\$55.64
2508         03/15/2021         \$65.00         54004*         03/08/2021         \$200.00         54064         03/09/2021         \$147.01           2509         03/10/2021         \$31.50         54016*         03/18/2021         \$1,329.22         54065         03/15/2021         \$355.00           2510         03/09/2021         \$215.00         54032*         03/01/2021         \$40.00         54066         03/08/2021         \$17.00           2513*         03/25/2021         \$360.95         54034*         03/12/2021         \$2,244.28         54067         03/08/2021         \$5,745.70           2515*         03/25/2021         \$51.56         54035         03/08/2021         \$18.52         54068         03/03/2021         \$240.00           2517*         03/25/2021         \$51.56         54035         03/05/2021         \$18.52         54068         03/03/2021         \$240.00           2517*         03/25/2021         \$1,137.67         54036         03/05/2021         \$100.00         54069         03/09/2021         \$2,345.00           2520*         03/25/2021         \$1,137.67         54037         03/05/2021         \$9,154.30         54070         03/09/2021         \$25.55           2521         03/25/2021		03/15/2021		53996*	03/01/2021	\$111,833.29	54062	03/11/2021	\$171.00
250803/15/2021\$65.0054004*03/08/2021\$200.005406403/09/2021\$147.01250903/10/2021\$31.5054016*03/18/2021\$1,329.225406503/15/2021\$355.00251003/09/2021\$215.0054032*03/01/2021\$40.005406603/08/2021\$17.002513*03/25/2021\$360.9554034*03/12/2021\$2,244.285406703/08/2021\$5,745.702515*03/25/2021\$51.565403503/08/2021\$18.525406803/03/2021\$240.002517*03/25/2021\$68.755403603/05/2021\$18.525406803/09/2021\$2,345.002520*03/24/2021\$1,137.675403703/05/2021\$9,154.305407003/09/2021\$25.55252103/25/2021\$135.675403803/09/2021\$758.885407103/08/2021\$25.00252203/25/2021\$143.675403903/08/2021\$2,332.725407203/11/2021\$13,635.00	the second se		\$96.97	54000*	03/01/2021	\$107.14	54063	03/09/2021	\$10,120.00
250903/10/2021\$31.5054016*03/18/2021\$1,329.225406503/15/2021\$355.00251003/09/2021\$215.0054032*03/01/2021\$40.005406603/08/2021\$17.002513*03/25/2021\$360.9554034*03/12/2021\$2,244.285406703/08/2021\$5,745.702515*03/25/2021\$51.565403503/08/2021\$18.525406803/03/2021\$2,345.002517*03/25/2021\$68.755403603/05/2021\$100.005406903/09/2021\$2,345.002520*03/24/2021\$1,137.675403703/05/2021\$9,154.305407003/09/2021\$25.55252103/25/2021\$135.675403803/09/2021\$758.885407103/08/2021\$250.002522*03/25/2021\$74.815403903/08/2021\$2,332.725407203/11/2021\$13,635.00			\$65.00	54004*	03/08/2021	\$200.00	54064	03/09/2021	
2513*         03/25/2021         \$360.95         54034*         03/12/2021         \$2,244.28         54067         03/08/2021         \$5,745.70           2515*         03/25/2021         \$51.56         54035         03/08/2021         \$18.52         54068         03/03/2021         \$240.00           2517*         03/25/2021         \$68.75         54036         03/05/2021         \$11.00         54069         03/09/2021         \$2,345.00           2520*         03/24/2021         \$1,137.67         54037         03/05/2021         \$9,154.30         54070         03/09/2021         \$25.55           2521         03/25/2021         \$135.67         54038         03/09/2021         \$758.88         54071         03/08/2021         \$250.00           2522         03/25/2021         \$74.81         54039         03/08/2021         \$2,332.72         54072         03/11/2021         \$13,635.00	2509	03/10/2021	\$31.50	54016*	03/18/2021	\$1,329.22	54065	03/15/2021	
2515*         03/25/2021         \$51.56         54035         03/08/2021         \$18.52         54068         03/03/2021         \$240.00           2517*         03/25/2021         \$68.75         54036         03/05/2021         \$100.00         54069         03/09/2021         \$2,345.00           2520*         03/24/2021         \$1,137.67         54037         03/05/2021         \$9,154.30         54070         03/09/2021         \$25.55           2521         03/25/2021         \$135.67         54038         03/09/2021         \$758.88         54071         03/08/2021         \$250.00           2522         03/25/2021         \$74.81         54039         03/08/2021         \$2,332.72         54072         03/11/2021         \$13,635.00	and the second se		\$215.00	54032*	03/01/2021	\$40.00	54066	03/08/2021	\$17.00
2517*         03/25/2021         \$68.75         54036         03/05/2021         \$100.00         54069         03/09/2021         \$2,345.00           2520*         03/24/2021         \$1,137.67         54037         03/05/2021         \$9,154.30         54070         03/09/2021         \$25.55           2521         03/25/2021         \$135.67         54038         03/09/2021         \$758.88         54071         03/08/2021         \$250.00           2522         03/25/2021         \$74.81         54039         03/08/2021         \$2,332.72         54072         03/11/2021         \$13,635.00			the second se	54034*	03/12/2021	\$2,244.28	54067	03/08/2021	\$5,745.70
2520*         03/24/2021         \$1,137.67         54037         03/05/2021         \$9,154.30         54070         03/09/2021         \$25.55           2521         03/25/2021         \$135.67         54038         03/09/2021         \$758.88         54071         03/08/2021         \$250.00           2522         03/25/2021         \$74.81         54039         03/08/2021         \$2,332.72         54072         03/11/2021         \$13,635.00			\$51.56	54035	03/08/2021	\$18.52	54068	03/03/2021	\$240.00
2521         03/25/2021         \$135.67         54038         03/09/2021         \$758.88         54071         03/08/2021         \$250.00           2522         03/25/2021         \$74.81         54039         03/08/2021         \$2,332.72         54072         03/11/2021         \$13,635.00			\$68.75	54036	03/05/2021	\$100.00	54069	03/09/2021	\$2,345.00
2522 03/25/2021 \$74.81 54039 03/08/2021 \$2,332.72 54072 03/11/2021 \$13,635.00			\$1,137.67	54037	03/05/2021	\$9,154.30	54070	03/09/2021	\$25.55
<u>2522</u> 03/25/2021 \$74.81 54039 03/08/2021 \$2,332.72 54072 03/11/2021 \$13,635.00			\$135.67	54038	03/09/2021	\$758.88	54071		\$250.00
			\$74.81	54039	03/08/2021	\$2,332.72	54072	03/11/2021	
	<b>2523</b> 32	93/28/2021	\$64.64	54040	03/10/2021		54073	03/08/2021	



#### **RETURN SERVICE REQUESTED**

CITY OF WEBSTER CITY SWEEP ACCOUNT 400 SECOND ST PO BOX 217 WEBSTER CITY IA 50595-0217

## Statement Ending 03/31/2021

Page 1 of 4

\$19,937,720.35

# Managing Your Accounts Customer Service (515)832-1133 Telephone Banking (800)260-8419 Malling Address 635 1st Street Webster City, IA 50595 Online Banking www.availa.bank

## **Summary of Accounts**

Account Type	Account Number	Ending Balance
PUBLIC FUNDS CHECKING	7021682	\$28,727,441.28

## PUBLIC FUNDS CHECKING-7021682

Account Su	ummary		Interest Summary	
Date	Description	Amount	Description	Amount
03/01/2021	Beginning Balance	\$20,040,700.61	Annual Percentage Yield Earned	0.90%
	17 Credit(s) This Period	\$9,865,778.75	Interest Days	31
	7 Debit(s) This Period	\$1,179,038.08	Interest Earned Not Paid	\$0.00
03/31/2021	Ending Balance	\$28,727,441.28	Interest Paid This Period	\$15,612.31
			Interest Paid Year-to-Date	\$45,448,76

**Minimum Balance** 

**Deposits** 

Date	Description	Amount
03/02/2021	Transfer Deposit From DDA XXXXX1673	\$42,616.28
03/03/2021	Transfer Deposit From DDA XXXXX1673	\$53,691.51
03/05/2021	Transfer Deposit From DDA XXXXX1673	\$42,690.27
03/09/2021	Transfer Deposit From DDA XXXXX1673	\$178,994.76
03/10/2021	Transfer Deposit From DDA XXXXX1673	\$131,085.61
03/11/2021	Transfer Deposit From DDA XXXXX1673	\$70,536.32
03/12/2021	Transfer Deposit From DDA XXXXX1673	\$36,876.96
03/15/2021	Transfer Deposit From DDA XXXXX1673	\$198,923.85
03/16/2021	Transfer Deposit From DDA XXXXX1673	\$82,612.35
03/17/2021	Transfer Deposit From DDA XXXXX1673	\$3,501.96
03/18/2021	Transfer Deposit From DDA XXXXX1673	\$144,945.82





Page 3 of 4

## PUBLIC FUNDS CHECKING-7021682 (continued)

Deposits (o Date	continued) Description	
	•	Amount
03/19/2021	Transfer Deposit From DDA XXXXX1673	\$89,582.13
03/26/2021	Transfer Deposit From DDA XXXXXX1673	\$23,679.67
03/29/2021	Transfer Deposit From DDA XXXXX1673	\$49,669.26
03/30/2021	Transfer Deposit From DDA XXXXX1673	\$20,931.58
03/31/2021	Transfer Deposit From DDA XXXXX1673	\$8,679,828.11
03/31/2021	Accr Earning Pymt Added to Account	\$15,612.31

#### **Other Debits**

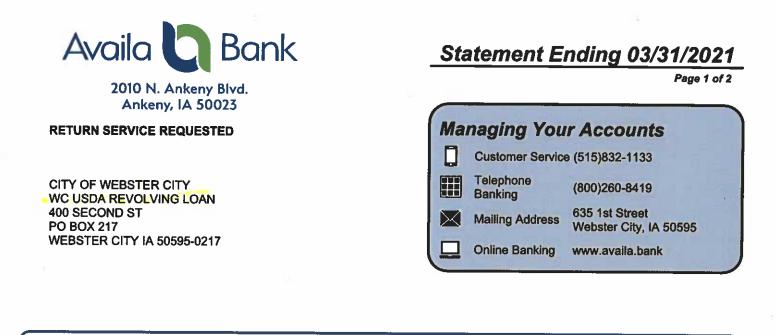
Date	Description	Amount
03/01/2021	Transfer Withdrawal To DDA XXXXX1673	\$319.48
03/04/2021	Transfer Withdrawal To DDA XXXXX1673	\$86,921.47
03/08/2021	Transfer Withdrawal To DDA XXXXX1673	\$119,894.03
03/22/2021	Transfer Withdrawal To DDA XXXXX1673	\$95,672.43
03/23/2021	Transfer Withdrawal To DDA XXXXX1673	\$755,158.78
03/24/2021	Transfer Withdrawal To DDA XXXXXX1673	\$11,897.31
03/25/2021	Transfer Withdrawal To DDA XXXXXX1673	\$109,174.58

#### **Daily Balances**

Date	Amount	Date	Amount	Date	Amount
03/01/2021	\$20,040,381.13	03/11/2021	\$20,353,180.38	03/23/2021	\$20,058,792.24
03/02/2021	\$20,082,997.41	03/12/2021	\$20,390,057.34	03/24/2021	\$20,046,894.93
03/03/2021	\$20,136,688.92	03/15/2021	\$20,588,981.19	03/25/2021	\$19,937,720.35
03/04/2021	\$20,049,767.45	03/16/2021	\$20,671,593.54	03/26/2021	\$19,961,400.02
03/05/2021	\$20,092,457.72	03/17/2021	\$20,675,095.50	03/29/2021	\$20,011,069.28
03/08/2021	\$19,972,563.69	03/18/2021	\$20,820,041.32	03/30/2021	\$20,032,000.86
03/09/2021	\$20,151,558.45	03/19/2021	\$20,909,623.45	03/31/2021	\$28,727,441.28
03/10/2021	\$20,282,644.06	03/22/2021	\$20,813,951.02		

#### **Overdraft and Returned Item Fees**

	Total for this period	Total year-to-date
Total Overdraft Fees	\$0.00	\$0.00
Total Returned Item Fees	<b>\$0.0</b> 0	\$0.00



Summary of Accounts		
Account Type	Account Number	Ending Balance
PUBLIC FUNDS CHECKING	7025498	\$174,908.15

## PUBLIC FUNDS CHECKING-7025498

Account S	Immary		Interest Summary	
Date	Description	Amount	Description	Amount
03/01/2021	Beginning Balance	\$171,834.77	Annual Percentage Yield Earned	0.50%
	2 Credit(s) This Period	\$3,073.38	Interest Days	31
	0 Debit(s) This Period	\$0.00	Interest Earned Not Paid	\$0.00
03/31/2021	Ending Balance	\$174,908.15	Interest Paid This Period	\$73.38
			Interest Paid Year-to-Date	\$209.26
			Minimum Balance	\$171,834.77
Deposits			1527	

Date	Description	Amount
03/31/2021	Accr Earning Pymt	\$73.38
32 - M	Added to Account	¢10.00

#### **Electronic Credits**

Date	Description	Amount
03/22/2021	ACH Deposit	\$3,000.00
	CITY OF WEBSTER USDA TRANS USDA TRANSFER	

#### **Daily Balances**

Date	Amount	Date	Amount	Date	Amount
03/01/2021	\$171,834.77	03/22/2021	\$174,834.77	03/31/2021	\$174,908.15

#### **Overdraft and Returned Item Fees**

	Total for this period	Total year-to-date
Total Overdraft Fees	\$0.00	\$0.00
Total Returned Item Fees	\$0.00	\$0.00



# City of Webster City - Receipts MARCH, 2021

FUND	AMOUNT
GENERAL FUND	\$1,062,016.09
ROAD USE TAX FUND	\$35,699.93
TIF	\$2,933.54
SSMID	\$713.65
SPECIAL REVENUE FUNDS	\$35,879.70
DEBT SERVICE FUND	\$228,548.70
FIDUCIARY FUNDS	\$10.29
PERMANENT FUND	\$0.00
IMPROVEMENT FUNDS	\$4,710,337.02
ELECTRIC UTILITY FUND	\$1,099,780.30
WATER UTILITY FUND	\$2,985,398.60
SEWER UTILITY FUND	<u>\$150,265.59</u>
TOTAL	\$ <u>10,311,583.41</u>

City of Webster City Summary of Investments - March 2021

	Interest <u>YTD</u> 42,516.16 24,567.12	7,116.25 23,601.75	216,503.92 601.54 1,873.28 316,780.02
	Month Interest	• •	15,612.31 73.38 212.33 15,898.02
	Ending Balance 507,619.45		- 507,619.45
	edeemed		
	Purchased Redeemed	5 Ø X	
	Begin Balance 507,619.45		507,619.45
March 2021	느	0.65% 2.35% 1.95%	Split 0.50% 0.50%
ournmary of investments - March 202.	-	09/08/20 09/08/20 12/19/20	
nary or inve	Due Date 08/14/20 06/20/20 04/10/21	09/06/20 09/06/20 12/19/20	
Ime	Purchase <u>Date</u> 08/14/19 06/19/20 07/10/20	02/02/c0 09/19/20 12/19/20	
	3549930 3549698 126597	2734 2795	
	Term 12 month 3549 12 month 35496 9 month 1260	12 month	
	<u>Investment</u> CD CD-9 mo-purch-July 2020 CD-6 mo ourch Arach 2020	CD-12 mo purch Sept 2019 CD-12 mo purch Dec 2019 Sween Arrount	USDA Revolving Loan Checking Checking Account
137	Etinancial Institution Etinancial Institution Orist State Bank First State Bank Availa Bank Peoples Credit Union	Peoples Credit Union Peoples Credit Union Availa Bank	Availa Bank Availa Bank

Only response to March CD bid request was United Bank from Fort Dodge for .10% for 6 months and .15% for 12 months

Sweep account now earning 1.87% on \$6,000,000 and .50% on remaining funds

.

## ELECTRIC REPORT FOR THE MONTH OF MARCH 2021

(Production Month-February 2021; Billing Month (Due) - March 2021

	MONTH March	Year to Date 2021	MONTH March	Year to Date 2020
TOTAL PURCHASED POWER K.W.	8,875,731	27,025,388	8,262,298	26,553,678
Gross K.W. Generated For Maint. For Corn Belt	3,359,190 0			29,610 0
Station Power K.W.	41,932	84,435	23,979	67,173
NET K.W.TO BOARD	8,833,799	26,940,953	8,238,319	26,486,505
Billed by Clerk's Office to Customers K.W:				
Commercial Sales	2,287,852	6,660,243	2,051,608	6,476,934
Industrial Sales	2,352,157	7,443,294	2,245,300	7,305,967
Residential Sales	2,489,540	8,298,709	2,295,540	7,911,232
Sales for Resale-Wholesale	705,200	2,278,900	2,278,900 650,300	
City Departments & Street Lights	425,878	1,329,390	444,820	1,435,422
KILOWATTS UNACCOUNTED	573,172	930,417	550,751	1,108,550
Percentage of Unaccounted for	6.49%	3.45%	6.69%	4.19%
LOAD COMPARISON	2021		2020	
Peak K.W. Demand	15,942		17,058	
Purchased Power	8,875,731		8,262,298	
Net to Board	8,833,799		8,238,319	
BEMARKS.				

REMARKS:

## WASTEWATER TREATMENT PLANT REPORT FOR THE MONTH OF MARCH 2021

	MONTH March	Year to Date 2021	MONTH March	Year to Date 2020
Total gallons flow	38,971,000	85,358,000	71,468,000	156,332,000 gal
Average daily flow	1,257,000		2,305,419	gal/da
Percentage treated	100		100	%
Total gallons raw sludge	157,658	381,294	148,209	402,545 gai
Total galions digested sludge out	0		0	gal
Total gallons sludge transferred to storage tank	178,600		172,020	gal
Total gallons supernatant returned	87,669		221,160	gal
Methane gas produced	20,082		174,920	cu.ft.
Average effluent CBOD (25 mg/l aver. 40 mg/l max.)	15.7		7.25	mg/l
Number of days max. limit was exceeded	0		0	da
Average % removal	95.3		96.3	%
Average effluent suspended solids (30 mg/l aver. 45 mg/l max.)	12.1		6.7	mg/l
Number of days max. limit was exceeded	0		0	da
Average percent removal	96.1		95.3	%
Average effluent ammonia nitrogen "Mar" (4.5 mg/l average,14.7 mg/l max. limitation)	2.05		0	mg/l
Number of days max. limit was exceeded	0		0	da

## WATER PLANT REPORT FOR THE MONTH OF MARCH 2021

(Production Month-February 2021 Billing Month (Due) - March 2021

	MONTH March	Year to Date 2021	MONTH March	Year to Date 2020
Total Gallons Pumped from Wells (Inf)	20,498,000	62,798,000	21,293,000	67,451,000
Average Gallons Pumped	(661,225)		(734,241)	
Gallons for Sludge	72,850	232,650	58,750	119,850
Total Gallons to Water Plant	20,425,150	62,565,350	21,234,250	67,331,150
Gallons to Distribution System From From Water Plant			<i>;;</i>	
(Effluent reading)	22,855,000	70,329,000	22,792,000	70,849,000
TOTAL TO SYSTEM - CUBIC FEET	3,055,269	9,401,620	3,046,847	9,471,133
Billed by Clerk's Office to Customers Cubic Feet	2,315,300	6,956,500	2,135,900	6,841,200
Billed by City Departments Cubic Feet	188,000	475,200	126,000	362,400
Used by City Departments, but not billed-estimated Cubic Feet Fire	0	0	0	0
	0	U	0	0
Meter	0	0	0	0
Sew. Disp.	0	0	0	0
Street,Water,SewerDistribution,Line Est (main breaks,hydrant flush,sewer,valve rpr,w.tower, line dept	13,368	125,706	65,049	125,606
Water Plant filter backwash Ground storage tank loss	127,050	381,150	127,050	381,150
Recreation-Drink.Fount.	0	0	0	0
Cemetery	0	· 0	0	0
Change in Distribution System	0	0	<sup>~</sup> 0	0
Used by Contractor	0	0	0	0
CUBIC FEET UNACCOUNTED FOR	411,551	1,463,064	592,848	1,760,777
Percentage of Unaccounted for	13.47%	15.56%	19.46%	18.59%
NOTE:31 loads of lime sludge			NOTE: 25 loads of lin	ne sludge

hauled to farm ground

NOTE: 25 loads of lime sludge hauled to farm ground

#### CITY OF WEBSTER CITY, IOWA - UTILITY REPORT ELECTRIC UTILITY PURCHASES & SALES - 2021

			Pur Pwr		Col D Net to Soard	1				
Purch.	Billing	Month	lessStaPwr	Month	less Col E Mo bille	d Month	Yr To Date	Yr To Date	Yr To Date	Yr To Date
Power Period	Month (Due)	Purch.Power kWh	= Net to Board	Billed KWh	Mo Unaccounte			Billed & SPwi		Unaccounted
Dec	Jan 2021	9,160,377	kWh 9,140,322	less StaPwr 9,054,143	For 86,179	For % 0.94%	less sta pwrkWh	kWh	<u>kWh</u>	For %
Jan	Feb 2021	8,989,280	8,966,832	8,695,766		3.02%	9,140,322 18,107,154	9,054,143 17,749,909	86,179 357,245	0.94% 1.97%
Feb	Mar 2021	8,875,731	8,833,799	8,260,627		6.49%	26,940,953	26,010,536	930,417	3.45%
Mar	Apr 2021								000,417	0.40%
Apr	May 2021									
May	Jun 2021									
Jun July	July 2021 Aug 2021									
Aug	Sept 2021									
Sep	Oct 2021									
Oct	Nov 2021									
Nov	Dec 2021									
	TOTALS	27,025,388	26,940,953	26,010,536	930,417					
	Billings By Type of			City Depts &				Station	Dillard R. Can. Dura	Desidence Marc
	Serv-kWh	Commercial	Industrial	Street Lights	Residential	Wholesale		Power-N/C	Billed & Sta. Pwr Total	Previous Year Bill&Sta.Pwr Tot
	Jan 2021	2,067,683	2,683,800	457,490	2,898,070	947,100		20,055	9,074,198	8.888.956
	Feb 2021	2,304,708	2,407,337	446,022	2,911,099	626,600		22,448	8,718,214	8,844,625
	Mar 2021	2,287,852	2,352,157	425,878	2,489,540	705,200		41,932	8,302,559	7,711,547
	Apr 2021 May 2021									
	Jun 2021									
	July 2021									
	Aug 2021									
	Sep 2021									
	Oct 2021 Nov 2021									
	Dec 2021									
		0.000.040								
	TOTALS	6,660,243	7,443,294	1,329,390	8,298,709	2,278,900		84,435	26,094,971	25,445,128
	BILLING AMOUNT	Commercial Sales	Industrial Sales	City Depts. & St. Light Sales	Residential Sales	Wholesale Sales		Station Power	TOTAL SALES	PREVIOUS YEAR
	Jan 2021	\$247,539.39	\$252,774.59	\$47,689.13	\$372,724.09	\$82,729.97		N/C	\$1,003,457.17	\$964,047.71
	Feb 2021	\$269,389.33	\$217,887.74	\$47,528.00	\$374,166.41	\$64,232.34		N/C	\$973,203.82	\$987,081.59
	Mar 2021 Apr 2021	\$268,046.73	\$227,271.24	\$45,696.33	\$334,734.31	\$69,282.99		N/C	\$945,031.60	\$896,470.43
	May 2021									
	Jun 2021									
	July 2021									
	Aug 2021									
	Sep 2021									
	Oct 2021 Nov 2021									
	Dec 2021									
	TOTALS	\$784,975.45	\$697,933.57	\$140,913.46	\$1,081,624.81	\$216,245.30			\$2,921,692.59	\$2,847,599.73
	Number of		(	City Depts &						Previous
	Customers	Commercial	_ Industrial	St. Lights	Residential	Wholesale			Total	Year
	Jan 2021	519	8	44	3,872	3	· · · · ·		4,446	4,441
	Feb 2021 Mar 2021	514 518	7	44	3,870	3			4,438	4,426
	Apr 2021	516	'	44	3,874	3			4,446	4,460
	May 2021									
	Jun 2021									
	July 2021									
	Aug 2021									
	Sep 2021 Oct 2021									
	Nov 2021									
	Dec 2021									

#### WATER UTILITY PRODUCTION SALES & USAGE 2021

Prod Mo.	Billing Month (Due)	Month to Distribution System C/F	Month Billed & Unbilled Usage C/F	Month Unaccounted For C/F	Month Unaccounted For %	Yr to DateTo Distribution System C/F	Yr to Date Billed & Unbilled C/F	Yr To Date Unaccounted For C/F	Yr To Date Unaccounted For %
Dec	Jan 2021	3,127,323	2,715,312	412,011	13.17%		2,715,312	412,011	13.17%
Jan	Feb 2021	3,219,028	2,579,526	639,502	19.87%	• • •	5,294,838	1,051,513	
Feb	Mar 2021	3,055,269	2,643,718	411,551	13.47%		7,938,556	1,463,064	16.57%
Mar	Apr 2021	-,,	-,	11,001	10.4770	3,401,020	7,000,000	1,403,004	15.56%
Apr	May 2021								
May	Jun 2021								
June	July 2021								
July	Aug 2021								
Aug	Sep 2021								
Sep	Oct 2021								
Oct	Nov 2021								
Nov	Dec 2021								
	TOTALS	9,401,620	7,938,556	1,463,064		Lineal his City Day			
	Billings & Usage					Used by City Dec		Dravia	Deputeur
	By Type of					i.e. water breaks		Previous	Previous
	Service-C/F	Commercial	Industrial	City Depts.	Desidential	llush.etc.	<b>T</b>	Year	Year
	Jan 2021	626,700	436,700		Residential	Not metered	Total		Produced
	Feb 2021	624,000		143,200	1,357,600	151,112	2,715,312	2,720,638	3,201,248
	Mar 2021		362,200	144,000	1.234,000	215,326	2,579,526	2,535,719	3,223,038
	Apr 2021	728,300	365,900	188,000	1,221,100	140,418	2,643,718	2,453,999	3,046,847
	May 2021								
	Jun 2021								
	July 2021								
	Aug 2021								
	Sep 2021								
	Oct 2021								
	Nov 2021								
	Dec 2021								
	TOTALS	1,979,000	1,164,800	475,200	3,812,700	506,856	7,938,556	7,710,356	9,471,133
	BILLING AMOUNT	Commercial Sales	Industrial Sales	City Depts. Sales	Residential Sales	City Depts Not Sold	TOTAL SALES	PREVIOUS YEAR	
	Jan 2021	\$30,188,90	\$14,925.32	\$5,080.34	\$101,377.49	N/C		\$ 149,828.76	
	Feb 2021	\$29,963.33	\$12,609.74	\$5,074.60	\$94,366.33	N/C		\$ 143,415.60	
	Mar 2021	\$33,990.49	\$12,717.93	\$6,436.20	\$93,238.68	N/C		\$ 137,776.78	
	Apr 2021	10 C	16				<b>.</b>	•	
	May 2021								
	Jun 2021								
	July 2021								
	Aug 2021								
	Sep 2021								
	Oct 2021								
	Nov 2021								
	Dec 2021								
	TOTALS	\$94,142.72	\$40,252.99	\$16,591.14	\$288,982.50		\$439,969.35	\$ 431,021.14	
	Number of							Den in	
	Customers	Commercial	Industrial	City Depts.	Residential			Previous Year	
-			the section of the se	ony bopto.				1847	
	Jan 2021	346	9	13	3,167		3,535	3,532	
	Feb 2021	344	8	13	3,169		3,534	3,516	
	Mar 2021	354	8	13	3,170		3,545	3,523	
	Apr 2021				0		-,	0,020	
I	May 2021								
	Jun 2021								
	July 2021								
	Aug 2021								
	Sept 2021								
	Oct 2021								
	Nov 2021								
1	Dec 2021								



DAILY FIELD LOG INSPECTION DEPARTMENT

DATE			REASON		FINDING	ACTIO	REASON:
3/1/2021	1:21 PN	1 608 Des Moines St. (load Bearing Wall)					01 Routine Inspection
5/1/2021	1:21 PR	Site Visit (Permit Review)	1	13(a)	30	40	02 Complaint Inspection
3/1/2021	1:51 PN	2 403 Broadway St. (Abandoned Property)		20	31	47	03 Routine re-Inspection
5/1/2021		D.B.I. (Follow-Up to 1st letter)(AMBER)	2	20			04 Complaint Re-Insp.
3/1/2021	1:59 PN	3 907 James St. (Junk in Yard)	2	27	31	47	05 Permit Research
		D.B.I. (Verbal Agreement)(AMBER)	2	27			ACTIVITY:
3/1/2021	2:01 PM	4 829 James St. (Junk on Porch)	2	27	31	47	10 Mechanical
		D.B.I. (Send 1st Letter)		2/			11 Plumbing
3/1/2021	2:07 PN	5 408 Grove St. (Garbage on Trailer)	2	27	71	47	a. Service-Sewer-Water
100		D.B.I. (Follow-UP)(Update Photo)	4	27	31	47	b. Rough In
3/1/2021	2:13 PN	6 1305 Grand St. (Junk Vehicles)	2	28	31	47	c. Under Slab
		D.B.I. (Send Violation Letter)	2	20			d. Final
3/1/2021	2:44 PN	7 516 Webster St. (NEW Furnace)	1	10	30	40	12 Electrical
		Site Visit (GREEN)	1				a. Service
3/2/2021	1:46 PM	8 605 Second St. (DEMO Fuhs Pastry Shop)	1	15	30	40	b. Rough In
-, -,		D.B.I. (Foundation Spray Foam)		15			c. Final
3/2/2021	2:11 PM	9 416 Water ST. (NEW Detached Garage)	5	12(2)	30	40	13 Building
		Site Visit (Setback)		13(a)			a. Zoning
3/3/2021	10:34 AN	10 712 Willson Ave. (Manhole Cover)	5	22			b. Footing
-,-,-		Site Visit (Email Street Department Q's)	2	22	30	40	c. Framing
3/3/2021	10:32 AN	11 605 Second St. (DEMO Fuhs Pastry Shop)	4				d. Sheet Rock
	10.52 /11	Site Visit (Shut Off Water & Sewer)	1	11(a)	30	40	e. Final
3/4/2021	8:32 AM	12 225 E. Commerce Dr. (NEW Construction)	4	474.3			14 Entrance
		Site Visit (Final Interior Inspection)(GREEN)	1	13(e)	30	40	15 Demolition
3/4/2021	9:01 AM	13 601 Third St. (NEW Sign)		19	30	40	16 Moving
5/ 4/2021		Site Visit (Setback)	1				17 Excavation
3/4/2021	9:08 AM	14 2000 Second St. (Load Bearing Walls)	100		30	40	18 Mobile Home
		Site Visit (Framing E. Wall & Rafters)	1 I	13©			19 Sign
3/4/2021	9:25 AM	15 1971 James St. (Remodel)(Cookie Factory)	1		30	40	20 Unsafe Building
		Site Visit (Steel Roof)		13©			21 Property Maintenance
3/4/2021	9:30 AM	16 1911 James St. (NEW Self Storage)			30	40	22 Other
		Site Visit (Framing Interior Walls)	1	13©			NUISANCE:
3/4/2021	11:40 AM	17 1437 First St. (NEW Detached Garage)			30	40	26 Weeds or Grass
5/ 4/2021	11.40 MIVI	Site Visit (Setback)	5	13(a)			27 Rubbish &/or Debris
3/4/2021	11:53 AM	18 605 Second St. (DEMO Fuhs Pastry Shop)			30		28 Other
-, ,,2021		Site Visit (Foundation Slab Removed)	1	15		40	FINDINGS:
3/4/2021	12:01 PM	19 620 Second St. (NEW Sign)			30		30 Satisfactory
-, ,, LOLL		Site Visit (GREEN)	1	19		40	31 Unsatisfactory
3/4/2021	1:51 PM	20 420 E. Dubuque St. (Vehicle in Front Yard)	-	28	30	40	32 Continued Unsatisfactory
-, ,,		D.B.I. (Follow-UP)(GREEN)	2				33 Permit Needed
3/5/2021	1:33 PM	21 222 Cedar St. (NEW Deck)			30		34 City Not Involved
0,0,2021	1.55 FIVI	Site Visit (Footing Inspection)	1	13(b)		40	35 Not Home
3/5/2021	1:45 PM	22 635 First St. (NEW Sign Fronts)	1	191	30		36 Other
5, 5, 2021		Site Visit (Setback)				40	ACTION:
3/5/2021	1:52 PM	23 221 N. White Fox Rd. (Fire Damage)	1		30	— – į	10 No Cause for Action
5/ 5/ 2021		Site Visit (Structure IS Safe)		_22		411	11 Abatement
3/8/2021	11 43 AM	24 104 Maple Ave. (NEW Foundation)	1	l0/11(b)	30	40	2 Condemnation
		Site Visit (Gas Line Pre-Inspection)(Rough-In Plumbing)					3 Demolition
3/8/2021	12-01 PM	25 1302 Seneca St. (NEW Accessory Bldg)	5		30	40	4 Vacate Order Issued
		Site Visit (Setback)(NO Permit Needed 10'X12')		13(a)			5 Office Hearing
3/8/2021	1:49 PM	26 408 Grove St. (Garbage on Trailer)					6 Show Cause Action
5/ 6/ 2021	1.45 MW	D.B.I. (Start Municipal Infraction)	2	27	30		7 Other
Red	Friangle refe	rs to a Comment in that event. See: shared (\\SHARED); Zo	oning Inspi	ection: Corv S	: Daily Field	Log 2019	Look In Month // Date(c)

in that event. See: shared (\\SHARED); Zoning Inspection; Cory S; Daily Field Log 2019; Look Up Month // Date(s) Approved: 08/14/2019 By: CLS 143 of 176



DAILY FIELD LOG INSPECTION DEPARTMENT

sey Limpson INSPECTOR:

DATE	TIME	1 1500 Grove St. (Junk Vehicle)	REASON	ACTIVITY	FINDING	ACTION	
3/8/2021	2:01 PM	D.B.I. (Send 1st Letter)	2	28	31	47	01 Routine Inspection
	-	2 Empty Lots on Mall St		-	-		02 Complaint Inspection
3/8/2021	2:11 PM	Site Visit (Setbacks)	5	22	30	40	03 Routine re-Inspection
	-	2 222 Codar St. (NEW Deals)					04 Complaint Re-Insp.
3/9/2021	9:35 AM	Site Visit (Framing Inspection)	1	13©	30	40	05 Permit Research
							ACTIVITY:
3/9/2021 3/9/2021	-	4 844 Webster St. (Garbage in Yard) D.B.I. (Send 1st Letter)	2	27 27	31 31	47	10 Mechanical
							11 Plumbing
		5 1532 Division St. (Garbage in Yard) D.B.I. (Send 1st Letter)	2			47	a. Service-Sewer-Water
3/9/2021	10:34 AM			13	30		b. Rough In
		6 424 Willow St. (NEW Dwelling)	5			40	c. Under Slab
	-	Site Visit (Setbacks)			-		d. Final
3/10/2021	. 10:41 AM	7 2314 Highland Dr. (Detached Garage)	S	13	39	40	12 Electrical
		Site Visit (Setback Q's w/Owner & Buyer)					a. Service
3/10/2021	10:57 AM	8 827 Walnut St. (Temp. Yard Sign)	2	19	30	40	b. Rough In
		D.B.I. (Remove Temp. Sign)(Compliance)	-			40	c. Final
3/10/2021	11:05 AM	9 1311 Seneca St. (Vehicle in F-Yard & Garbage)	2	27	31	41	13 Building
		D.B.I. (Send Text to Owner)	2	21	31	41	a. Zoning
3/10/2021	11:08 AM	10 515 Walnut St. (NEW Retaining Wall)	1	12	20	40	b. Footing
	11.007.00	Site Visit (No Permit Needed)	-	13	30	40	c. Framing
3/10/2021	11:13 AM	11 711 Seneca St. (NEW Sign)(Farm Bureau)					d. Sheet Rock
57 107 2021		Site Visit (Update Photos)	1	19	30	40	e. Final
2/10/2021	2.15 014	12 913 Seneca St. (NEW Sign)					14 Entrance
3/10/2021	2:15 PM	D.B.I. (Send Letter, NO Permit Pulled)	2	19	31	47	15 Demolition
3/10/2021	2:19 PM	13 1000 Grove St. (NEW Detached Garage)		13©	31		16 Moving
		Site Visit (Update Photos)	1			47	17 Excavation
3/10/2021	2:32 PM	14 801 Crestview Dr. (Foundation Repair Q's)	1	22	30		18 Mobile Home
		Site Visit (Setback)				40	18 Mobile Home 19 Sign
3/10/2021	2:43 PM	15 1133 Second St. (NEW Sign)	2	19	31	-	-
		D.B.I. (Send Letter, NO Permit Pulled)				47	20 Unsafe Building
3/10/2021	2:58 PM	16 605 Second St. (DEMO Fuhs Pastry Shop)	1	15	31	47	21 Property Maintenance
		Site Visit (Update Photos)(Brick Falling)					22 Other
3/11/2021	1:45 PM	17 803 Des Moines St. (UNSAFE Bldg)	2	20	31		NUISANCE:
		D.B.I. (Bidg Secured)				4/h	26 Weeds or Grass
		18 805 Des Moines St. (Lean-To Access Door)					27 Rubbish &/or Debris
3/11/2021	1 13-60 1	Site Visit (Setback & Rough-In Framing)	1	13©	30	40	28 Other
			-+				FINDINGS
3/11/2021		19 727 Division St. (Nuisance Enforcement)	2	28	31	4/	30 Satisfactory
		D.B.I. (Replace Shingles, Abate Back Yard)					31 Unsatisfactory
3/11/2021		20 916 Third St. (Garbage in Yard)	2	27	31		32 Continued Unsatisfacto
		D.B.I. (Verbal Complaint)(In-Person Agreement)					33 Permit Needed
/11/2021	I Z:14 PR/ P	21 917 Third St. (Abate Property)	2	21	31	47	34 City Not Involved
		D.B.I. (Send 1st Letter)	-		31	4/	35 Not Home
/11/2021		22 1441 First St. (NEW Detached Garage)	1	13(e)	30	40	36 Other
		Site Visit (Interior Finish, Inspection)				40	ACTION:
3/12/2021	10:22 AIVI	23 607 Oakwood Dr. (NEW Dwelling)	1	13©	30	40	0 No Cause for Action
		Site Visit (Insulation Inspection)(GREEN)					1 Abatement
3/12/2021		24 733 Second St. (NEW Egress Doors)	5	22	30		2 Condemnation
		Site Visit (Code Review)				40	3 Demolition
8/12/2021	11.09 AM	25 605 Second St. (DEMO Fuhs Pastry Shop)		15	31	47	4 Vacate Order Issued
		Site Visit (UNSAFE Bricks Falling)	1				5 Office Hearing
/15/2021		26 930 Water St. (Junk in Yard)	-	27	31		6 Show Cause Action
(1E /2024 -			2				

Red Triangle refers to a Comment in that event. See: shared (\\SHARED); Zoning Inspection; Cory S; Daily Field Log 2019; Look Up Month // Date(s) 144 of 176 Approved 08/14/2019 By: CLS



DAILY FIELD LOG INSPECTION DEPARTMENT

DATE	TIME		REASON	ACTIVITY	FINDING	ACTION	REASON:
3/15/2021	2:32 PM	1 916 Elm St. (UNSAFE Porch)	2	20	31	47	01 Routine Inspection
	-	D.B.I. (Follow-UP, Waiting on taxes)	-	20	51	47	02 Complaint Inspection
3/15/2021	2:46 PM	2 605 Second St. (DEMO Fuhs Pastry Shop)	1	15	30	40	03 Routine re-Inspection
	-	Site Visit (Follow-Up Photos, Brick Wall)	-		50	40	04 Complaint Re-Insp.
3/16/2021	2:40 PM	3 829 James St. (Garbage on Porch)	2	27	30	40	05 Permit Research
	-	D.B.I. (Follow-UP)(AMBER)	-		50	40	ACTIVITY:
3/17/2021	2:06 PM	4 1539 Second St. (Junk in Yard)	2	28	31	47	10 Mechanical
	-	D.B.I. (1st Photos)(Verbal Phone Call Contact)		10	51		11 Plumbing
3/17/2021	2:15 PM	5 1991 James St. (Addition & New Construction)	5	13	30	40	a. Service-Sewer-Water
	-	Site Visit (Setback Q's)			50	40	b. Rough in
3/17/2021	2:29 PM	6 1217 Betsy Ln. (NEW Fence)	5	13	30	40	c. Under Slab
	-	Site Visit (Setback)				-10	d. Final
3/17/2021	3:09 PM	7 2402 N Terrace Dr. (Sump pump Q's)	2	11(a)	30	40	12 Electrical
	-	Site Visit (Q's over water into Sump Pump)	-	11(0)	30	40	a. Service
3/17/2021	3:10 PM	8 2404 Kamen Dr. (Remodel Basement)	1	11(b)	30	40	b. Rough tn
		Site Visit (Rough-In Water Closet)	- <b>-</b>	11(0)	50	40	c. Final
/17/2021	3:20 PM	9 702 Fair Meadow Dr. (NEW Entrance)	1	14	-		13 Building
, 1, 1, 1011	5.201101	Site Visit (Setback, 1st Photos)	1	14	30	40	a. Zoning
/17/2021	3:24 PM	10 207 Edgewood Dr. (NEW Foundation)				47	b. Footing
/1//2021	J.24 PIVI	Site Visit (Needed Permit Pulled)	5	13	33		c. Framing
/17/2021	3:34 PM	11 607 Oakwood Dr. (NEW Dwelling)					d. Sheet Rock
11/2021	5.54 PIVI	Site Visit (Drywall Inspection)	1	13©	30	40 1	e. Final
/18/2021	1:39 PM	12 203 Bank St. (Sewer Service Line)			-		14 Entrance
/18/2021	1:39 PM	Site Visit (GREEN)	1	11(a)	30	40	15 Demolition
110/2024	12024 4 50.044	13 424 Willow St. (NEW Dwelling)		22	30	40	16 Moving
/18/2021	1:58 PM	Site Visit (Setback Follow-Up Q's)	5				17 Excavation
10/2024		14 412 W. Curve St. (Front Facade Damage)		-			18 Mobile Home
3/8/2021	2:16 PM	D.B.I. (Wind Damage, Insurance Claim)	2	20	31	<i>a i</i>	19 Sign
140 10004		15 Empty Lot (Elm & Seneca)		-		the second se	20 Unsafe Building
/19/2021	9:36 AM	Site Visit (Setback)	5	22	30		
1		16 407 Walnut St. (Water Service Line)	1	11(a)	) 30	_	21 Property Maintenance 22 Other
/19/2021	5.33 AIVI I	Site Visit (1st Photos)				40	
		17 916 Superior St. (Kroona Law Office)					NUISANCE:
/19/2021		Site Visit (Old Sign NO Permit Needed)	1	19	30	40	26 Weeds or Grass
		14 805 Des Moines St. (Lean-To Access Door)			-		27 Rubbish &/or Debris
/22/2021		Site Visit (Final)(GREEN)	1	13(e)	30	40 4	28 Other
		15 1305 Grand Street (Junk Vehicles)	-			_	FINDINGS:
22/2021		D.B.I. (Follow-UP, Verbal w/Owner)(Send Letter)	2	28	31	47	80 Satisfactory
		16 1413 First St. (Snow Removal)					1 Unsatisfactory
22/2021	ZI A PIVI P	D.B.I. (Alley Rock in Yard)	2	28	34		2 Continued Unsatisfactor
			-				3 Permit Needed
22/2021		21 2000 Second St. (Load Bearing Walls) Site Visit (Framing W. Wall & Rafters)	1	13©	30		4 City Not Involved
			-	_	-		5 Not Home
23/2021		22 526 Richardson Drive (Vehicles in Yard)	2	28	31	41 3	6 Other
		D.B.I. (Neighbor Complaint)(Send Letter)			-		ACTION:
23/2021		23 1000 Grove St. (NEW Detached Garage)	1	13(b)	31	47 4	0 No Cause for Action
		Site Visit (Framing Inspection)(RED)	-		54	4/ 4	1 Abatement
23/2021		24 S05 Fair Ave. (Junk Vehicles & Illegal Salvage Yard)	2	28	31	47 4	2 Condemnation
		D.B.1. (Follow-Up Inspection)(AMBER)(Send Letter)	2	28	31	4	3 Demolition
23/2021	2:46 PM H	25 1605 Second St. (NEW Construction)	1	13(e)	30	40 4	4 Vacate Order Issued
	5	ite Visit (Exterior Final Inspection)	-	13(6)	50	41(1)	5 Office Hearing
23/2021	SUZ PIVE P	26 930 Water St. (Junk in Yard)	1	37	24	4	6 Show Cause Action
	J.J. 1 101	D.B.I. (Follow-Up Cert.)	2	27	31	41 1	7 Other

Red Triangle refers to a Comment in that event. See: shared {\\SHARED}; Zoning Inspection; Cory S; Daily Field Log 2019; Look Up Month // Date(s) 145 of 176 Approved: 08/14/2019 By: CLS



DAILY FIELD LOG INSPECTION DEPARTMENT

DATE	TIME	1 1141 Third St. (NEW Accessory Bldg ROW)	REASON	ACTIVITY	FINDING	ACTION	
3/23/202	1 3:27 PN	D.B.I. (Compliance)	2	22	30	40	01 Routine Inspection
		2 1012 Wohster St Haterie St D	-				02 Complaint Inspectio
3/24/202:	1   11:56 AM	Site Visit (load Bearing Q's)(GREEN)	1	13(e)	30	40	03 Routine re-Inspectio
	-	2 1102 Minton Ct. (Dama dall)	-				04 Complaint Re-Insp.
3/24/2021	1 3:11 PM	Site Visit (Rough-In Plmbg)(GREEN)	1	11(b)	30	40	05 Permit Research
	-		-				ACTIVITY:
3/24/2021	1 3:27 PM	4 1232 Second St. (Garbage in Yard) D.B.I. (Send 1st Letter)	2	27	31	41	10 Mechanical
	-						11 Plumbing
3/24/2021	1 3:47 PM	5 1101 Third St. (Garbage in Yard) D.B.I. (Verbal Ten Business Day)	2	27	31	41	a. Service-Sewer-Water
	-						b. Rough In
3/24/2021	3:54 PM	6 1111 Third St. (Garbage in Yard)	2	27	31	41	c. Under Slab
	-	D.B.I. (Send 1st Letter)				41	d. Final
3/24/2021	4:09 PM	7 1230 Third St. (TLC in Yard)	2	28	31	41	12 Electrical
	-	D.B.I. (Sent Text Verbal Agreement)		20	31	41	a. Service
3/25/2021	8:20 AM	8 623 Second St. (DEMO Rubber Roof)	1	15	30	40	b. Rough In
		Site Visit (New Rubber Roof)	1	15	30	40	c. Final
3/25/2021	1:46 PM	9 407 Walnut St (NEW Water Service Line)	1	11(-)	30		13 Building
1.5		Site Visit (Replace Entire Line)	1	11(a)		40	a. Zoning
3/25/2021	1:58 PM	10 1200 Seneca St. (NEW HVAC)		40			b. Footing
		Site Visit (NEW Furnace)	1	10	30	40 /	c. Framing
3/26/2021	1:17 PM	11 1336 Locust St. (Damage Entrance)					d. Sheet Rock
5, 20, 2021	1.17 - 101	Site Visit (Street damage)(AMBER)	1	14	34	40 1	e. Final
3/26/2021	2:04 PM	12 615 E. Second St. (DEMO)					14 Entrance
5/20/2021 2:04 PM		Site Visit (1st Photos)	1	15	30	40	15 Demolition
3/26/2021	2.20.014	13 916 Third St. (Garbage in Yard)					
5/20/2021	2:20 PM	D.B.I. (Follow-Up)(AMBER)	2	27	31	4/	16 Moving
2/26/2024		14 917 Third St. (Abate Property)					17 Excavation
3/26/2021	2:25 PM	D.B.I. (Follow-Up)(AMBER)(Send Final Letter)	2	28	31	4/	18 Mobile Home
120/2024		15 1500 Grove St. (Junk Vehicle)			-		19 Sign
3/26/2021	2:34 PM	D.B.I. (Compliance)	2	28	30		20 Unsafe Building
		16 637 Boones St. (NEW Dog Kennel)			-		21 Property Maintenanc
8/26/2021	2:54 PM	Site Visit (Setback)	5	13(a)	30	40	22 Other
		17 1801 Des Moines St. (OLD Shelter Project)	-		-		NUISANCE.
8/26/2021	3:08 PM	Site Visit (1st Photos)	5	13	30	411	26 Weeds or Grass
							27 Rubbish &/or Debris
/26/2021		18 2402 N Terrace Dr. (Sump pump Q's)	1	11(a)	30	40 2	28 Other
		Site Visit (Storm Sewer Damage, Tree Roots)	-				FINDINGS:
/26/2021	3:42 PM	19 101 Edgewood Dr. (NEW Water Service Line)	1	11(a)	30	40 3	0 Satisfactory
		Site Visit (1st Photos)		(4)		3	1 Unsatisfactory
/26/2021	1:58 PM P	20 Fuel Truck				3	2 Continued Unsatisfact
	_	Gals. 12.0 Mils. 12981					3 Permit Needed
/29/2021		21 1000 Des Moines St. (Remodel 2nd Phase)	1	13	20	· · · · · · · · · · · · · · · · · · ·	4 City Not Involved
		Site Visit (1st Photos)	1	13	30	40	5 Not Home
/29/2021		22 407 Walnut St (NEW Water Service Line)	1	11/4)	20	3	6 Other
-		Site Visit (Replace Entire Line)	1	11(a)	30	40	ACTION
/29/2021	11:09 AM	23 2402 N Terrace Dr. (Sump pump Q's)				4	0 No Cause for Action
_		Site Visit (Storm Sewer Damage, Tree Roots)	1	11(a)	30		1 Abatement
/29/2021		24 844 Webster St. (Garbage in Yard)				1	2 Condemnation
-,		D.B.I. (Compliance)	2	27	30	411	3 Demolition
29/2021	2:58 PM	25 1532 Division St. (Garbage in Yard)					4 Vacate Order Issued
-3/2021	2.30 PIVI	D.B.I. (Follow-UP 1st Letter)(AMBER)	2	27	31		5 Office Hearing
						4	o once nearing
29/2021	3:09 PM	6 1210 Division St. (Garbage in Yard)					5 Show Cause Action

Red Triangle refers to a Comment in that event. See: shared (\\SHARED); Zoning Inspection; Cory S; Daily Field Log 2019; Look Up Month // Date(s) 146 of 176

Approved 08/14/2019 By CLS




DAILY FIELD LOG INSPECTION DEPARTMENT

Sumpson INSPECTOR:

DATE	TIME	1 1112 Third St. (Water, Concrete Patch)	KEASON	ACTIVITY	HNDING	ACTION	
3/29/2021	3:13 PM	D.B.I. (Send 1st Letter)	- 2	28	31	47	01 Routine Inspection
		2 635 First St. (Availa Bank)	-	-			02 Complaint Inspection
3/29/2021	3:41 PM	Site Visit (Update Photos)	1	19	30	40	03 Routine re-Inspection
		3 1024 Third St. (Remodel-Load Bearing)	-		-	-	04 Complaint Re-Insp.
3/31/2021	9:01 AM	Site Visit (1st Walk-Through)	- 1	13©	30	40	05 Permit Research
		4 408 Grove Street (Vehicles & Garbage)	-		-		ACTIVITY:
3/31/2021	1:26 PM	D.B.I. (Update Photos, Municipal Infraction)	2	27	31	41	10 Mechanical
		5 626 Walnut St. (NEW Deck?)	-				11 Plumbing
3/31/2021	2:07 PM	Site Visit (Setback)	- 5	13	30	40	a. Service-Sewer-Water b. Rough In
124 /2024		6 715 Ohio St. (NEW Deck?)				-	c. Under Slab
3/31/2021	2:27 PM	Site Visit (Setback)	- 5	13	30	40	d. Final
3/31/2021	2:44 PM	7 101 Edgewood Dr. (NEW Water Service Line)					12 Electrical
5/51/2021	2:44 PW	Site Visit (GPS)(GREEN)	- 1	11(a)	30	40	a. Service
3/31/2021	3:10 PM	8 401 Des Moines St. (NEW Shrimp Plant)				-	b. Rough In
5/51/2021	5:10 PIVI	Site Visit (1st Walk-Through, Pre-Remodel)	5	13	30	40	c. Final
31-31	5:34 PM	9 1200 Seneca St. (Remodel, Change of OC)					13 Building
51-51	J.J4 PIVI	Site Visit (1st Walk-Through, Pre-Remodel)	5	13	30	40	a. Zoning
		10					b. Footing
1							c. Framing
		11					d. Sheet Rock
						100	e. Final
		12					14 Entrance
	1						15 Demolition
		13				_	16 Moving
-							17 Excavation
		14					18 Mobile Home
-							19 Sign
		15				The second se	20 Unsafe Building
							21 Property Maintenance
		16					22 Other
							NUISANCE:
		17				_	26 Weeds or Grass
		10			-		27 Rubbish &/or Debris
	ł	18					28 Other
					_		FINDINGS:
	ł	19					30 Satisfactory
				-	-		1 Unsatisfactory
	H	20					2 Continued Unsatisfacto
							3 Permit Needed
	F	21				3	4 City Not Involved
		12		-		-	5 Not Home
	ľ	22				3	6 Other
	-	23					ACTION:
	F	εφ					0 No Cause for Action
	-	24		-	-	-	1 Abatement
	ľ	.4	1				2 Condemnation
		25				-	3 Demolition
	F				N		4 Vacate Order Issued
		6					5 Office Hearing
	4					14	6 Show Cause Action

ted Triangle refers to a Comment in that event. See: shared (\\SHARED); Zoning Inspection; Cory S; Daily Field Log 2019; Look Up Month // Date(s) 147 of 176 Approved: 08/14/2019 By CLS



# WEBSTER CITY POLICE DEPARTMENT STATISTICAL REPORT MARCH 2021

#### **INCIDENT ANALYSIS - DAY**

Date

04/01/2021

Date	04/01/2021								
Time Report	1:44:35PM CFS03	Agency Dates	Webster City Police Department 03/01/2021 Thru 03/31/2021						
Activity		Sun	Mon	Tue	Wed	Thur	Fri	Sat	Total
Agency:	WCPD Webster City Police I								
		0	0	0	0	0	1	0	1
01050	Traffic Accident PD	0	4	4	2	0	1	1	12
1050H	Hit And Run	I	2	0	0	0	0	1	4
911P	911P Phone Dispatched	0	0	0	1	0	1	l l	3
911R	911 Radio Dispatched	2	4	3	6	2	3	4	24
ALARM	Alarm Actual/False	1	1	1	1	0	2	3	9
ANIM	Animal Complaint	6	9	5	3	4	5	4	36
ASSAG	Asssit Other Agency	6	9	7	4	5	2	4	37
ASSLT	Assault	0	1	0	l	0	0	0	2
ASSSO	Assist Sheriffs Office Bar Check	3	0	0	0	1	0	0	4
BAR BIKE		0	0	1	0	0	0	0	1
BURG	Bicycle Violations	1	1	0	0	0	0		3
CIVIL	Burg/Breaking & Entering Civil Disputes	0	0	0	1	3		1	6
CR	Commercial/Resd Patrol	0	0 18	0	0 15	1	10	0	2
DIREC	Directed Assignment	19 0		17		8	18	14	109
DISO	Disorderly Conduct	0	3	3	1	0	0 0	0	7
DOM	Domestic Disturbances	0	0	1	3	0	0	0	3
DP	Downtown Foot Patrol	1	2	3	3	3	3	0 2	4 17
DRIVE	Driving Complaints	3	2	4	3	5	3 7	4	
FIRE	Fire	5	0	ĩ	0	2	2		28
FOLL	Follow Up	10	6	9	11	10	11	2 6	7 63
FRAUD	Fraud	0	0	0	1	10	1	0	3
FUNER	Escort/Funeral	Ő	1	ŏ	1	0	1	0	3
HARR	Harassement	0	1	Ő	1	0	1	2	5
MISC	All Other Offenses	Ő	6	4	4	0	t t	0	15
MISS	Missing Person	ů 0	ĩ	0	0	Ő	ů 0	0	15
MOTOR	Motorist Assist	ĩ	4	2	3 3	i i	Ĭ	2	14
MVT	Motor Vehicle Theft	ī	0	õ	0	0	0	0	14
NOISE	Noise Complaints	i	Ő	Ŏ	1	1	2	2	7
OPEN	Open Window/Door	i	ĩ	õ	0	2	õ	õ	. 4
DWI	Operating While Intoxicat	0	0	õ	õ	ō	ŏ	1	1
PARK	Parking Violations	5	6	8	5	7	8	4	43
PROJA	Project Awareness	14	6	13	9	14	4	7	67
ROP	Lost/Found Property	5	1	5	4	1	i	3	20
VUB	Assistance Public	16	36	35	16	26	26	13	168
SIGN	Signs/Signals	1	1	0	1	0	0	0	3
TAP	Staionary Patrol	9	6	5	9	7	2	3	41
TR	Debris/Street Problems	2	2	1	0	1	2	3	11
USP	Suspicious Activity	8	8	5	4	6	9	4	44
°CS	Traffic Control/School	0	7	6	6	4	3	0	26
HEFT	Theft	3	0	2	1	0	2	6	14
IP	Tip	0	0	0	1	0	0	0	1
RASH	Trash Violation	0	1	0	0	0	0	0	1
RESP	Criminal Trespass	0	0	0	1	0	0	1	2
S	Traffic Stop	47	20	32	24	24	40	32	219
INLOC	Vehicle Unlock	2	3	3	3	5	5	0	21
TIL	Utility Problems	2	1	1	3	5	1	2	15
AND	Vandalism	0	0	1	0	2	1	0	4
'C	Vacation House Watch	0	0	0	2	0	0	0	2
'IOL	Violation Restraining Ord	0	1	0	0	0	0	1	2
VARR	Warrant Served	2	2	1	0	1	2		9

#### **INCIDENT ANALYSIS - DAY**

Date	04/01/2021	monder		1 010 - 1	DAI				
Time Report	1:44:35PM CFS03	Agency Dates	Webster C 03/01/202		Departmer hru 03				
Activity	······································	Sun	Mon	Tue	Wed	Thur	Fri	Sat	Total
WELF WIND	Welfare Check Public Window Assist	1 0	3 0	2 0	4 3	2 2	2 2	2 0	16 7
Nebster (	City Police Department Agency Total	175	181	185	162	157	175	137	1,172
	Total	175	181	185	162	157	175	137	1,172

#### FIRE DEPARTMENT REPORT

#### March 2021

#### <u>ALARMS</u>

DATE	TIME	ADDRESS	TYPE OF SITUATION FOUND
3-4	1238	221 White Fox Rd.	Building fire
3-5	0834	605 Brewer	Cooking Fire
3-10	1251	1220 E Second St.	Hazmat Investigation
3-13	1325	2207 220 <sup>th</sup> St.	Grass Fire
3-13	1600	408 Grove St.	Unauthorized Burning
3-17	0606	E. Second and High St.	Oil Spill
3-23	2236	1200 Block of James	Oil Spill
3-25	1256	500 Fair Meadow Dr.	Smoke Removal
3-30	1554	Hwy 17 Bridge over Hwy 20	Oil Spill
3-30	1715	1435 Second St.	Brush or grass fire

Year to Date Total = 25

March Total = 10

#### **TRAINING**

DATE	TIME	TYPE OF TRAINING	HOURS	PERSONNEL
3-6	0800	Fire Cadet Training	3	12
			<u> </u>	
Veen to D	ate Total — 1			

Year to Date Total = 231

March Total =36

#### **INSPECTIONS**

DATE	BUSINESS	REASON FOR INSPECTION
<u>3-10</u>	Hamilton County Fairgrounds	<u>CMB</u>
<u>3-19</u>	Heart N Home	<u>CMB</u>
	Doc Stop	CMB

Year to Date Total = 8

March Total =02

#### **MISCELLANEOUS**

DATE	TIME	EVENT
		Review AFG grants as peer review
3-30		Flush Hydrants
		Fill Cylinders for Blairsburg FD

#### MEETING ROOM

DATE	TIME	USED BY

## HAMILTON COUNTY SOLID WASTE COMMISSION

Serving: BLAIRSBURG ELLSWORTH JEWELL KAMRAR RANDALL

STANHOPE

WEBSTER CITY WILLIAMS RURAL HAM. CO. WEBSTER CITY, IOWA 50595

TELEPHONE: 515-539-4420 800-535-1145

#### AGENDA Regular Meeting 2605 McMurray Avenue 1 ½ Miles Northwest of Kamrar, Iowa 7:00 P.M. April 14, 2021

- 1. Roll Call
- 2. Minutes of March 10, 2021
- 3. Approve Payment of Bills and Payrolls
- 4. Secretary-Treasurer's Financial Reports for March
- 5. Manager's Reports for March
- 6. 2021-2022 Budget Review
- 7. Consider Approval of Dust Control Applications
- 8. Consider Approval of a One Time Discounted Tonnage Rate for Communities Holding City Wide Clean Up Events
- 9. Open Discussion
- 10. Adjourn

#### REGULAR MEETING OF THE HAMILTON COUNTY SOLID WASTE COMMISSION MINUTES

A regular meeting of the Hamilton County Solid Waste Commission was held at the Transfer Station Office building on March 10, 2021 at 7:00 P.M. The meeting was called to order by Chairperson Dan Campidilli and roll being called, members were present as follows:

Webster City-Brian Miller Hamilton County-Dan Campidilli Stanhope-Terry Painton

Jewell-Leo Reiter Williams-Dennis Frayne Kamrar-Lendall Mechaelsen

The representatives from the Cities of Blairsburg, Randall, and Ellsworth were absent.

It was moved by Painton and seconded by Frayne that:

- 1. The Minutes of February 10, 2021 be approved.
- 2. The issuance of Payroll for the period ending February 12, 2021 and paid on February 19, 2021 in the amount of \$6,143.90 be approved.
- 3. The issuance of Payroll for the period ending February 26, 2021 and paid on March 5, 2021 in the amount of \$6,098.98 be approved.
- 4. Payment of Bills for February 2021 in the amount of \$57,401.58 be approved.
- 5. The Secretary-Treasurer's Report for February 2021 be approved.

Motion carried with six ayes, Blairsburg, Randall, and Ellsworth absent.

It was moved by Painton and seconded by Miller that the Manager's reports for February 2021 be approved. Motion carried with six ayes, Blairsburg, Randall, and Ellsworth absent.

It was moved by Miller and seconded by Painton to approve the proposal for annual services from Evora Consulting. Motion carried with six ayes, Blairsburg, Randall, and Ellsworth absent.

The Commission briefly reviewed the proposed 2021-2022 budget and plan to discuss it again at next month's meeting.

Campidilli suggested a tour of the facilities in the spring to increase new Commissioners' understanding of the operations.

It was moved by Painton and seconded by Frayne that the Hamilton County Solid Waste Commission adjourn. Motion carried with six ayes, Blairsburg, Randall, and Ellsworth absent.

The Commission stood adjourned at 7:35 P.M.

Dan Campidilli, Chairperson

Cherie Ferguson, Secretary-Treasurer

## Bills Approved 3/10/2021

ARNOLD MOTOR SUPPLY	\$177.93
AVERY'S IMPLEMENT	\$51.64
BLUE RIBBON PELHAM WATERS	\$71.25
BOMGAARS	\$6.00
CARD SERVICES	\$602.47
CINTAS	\$209.77
CLEAN HARBORS	\$4,917.09
COLLECTION SERVICES CENTER	\$348.92
COOPERATIVE TELEPHONE EXCHANGE	\$136.85
EFTPS	\$3,261.12
HY-VEE	\$18.08
IPERS	\$2,161.23
MIDWEST ELECTRONICS	\$1,160.45
NAPA AUTO PARTS	\$555.72
NCIARSWA	\$27,658.40
PER MAR SECURITY	\$348.48
POSTMASTER	\$22.00
REES TRUCK & TRAILER	\$839.75
ROGERS TIRE SERVICE	\$265.00
TITAN MACHINERY	\$574.30
UNITED COOPERATIVE	\$1,183.65
U.S. CELLULAR	\$134.68
VANDIEST MEDICAL CENTER	\$80.00
WEBSTER CITY MUNICIPAL UTILITIES	\$957.78
WELLMARK	\$3,658.68
PAYROLL	\$8,000.34
Total	\$57,401.58
	401,101.00

March 11 through April 14, 2	2021
------------------------------	------

Туре	Num	Date	Name	Item Account	Paid Amount	Original Amount
Liability Check	ËFT	03/13/2021	IPERS	OPERATING FUND		-1,946.4
				Payroll Liabilities	-778,32	778.32
TOTAL				Payroll Liabilities	-1,168.10	1,168.10
					-1,946.42	1,946.42
Liability Check	EFT	03/15/2021	United States Treasury	OPERATING FUND		-2,924.20
				Payroll Liabilities	-1,031.00	1,031.00
				Payroll Liabilities Payroll Liabilities	-767.18 -767.18	767.18
				Payroll Liabilities	-179.42	767.18 179.42
TOTAL				Payroll Liabilities	-179.42	179.42
					-2,924.20	2,924.20
Liability Check	EFT	03/22/2021	Collection Services	OPERATING FUND		-174.46
				Payroll Liabilities	-174.46	174.46
TOTAL					-174.46	174.46
Liability Check	EFT	04/01/2021	WELLMARK	OPERATING FUND		-3,658.68
				Payroll Liabilities	-914.67	914.67
TOTAL				Payroll Liabilities	-2,744.01	2,744.01
					-3,658.68	3,658.68
lability Check	EFT	04/08/2021	Collection Services	OPERATING FUND		-174.46
				Payroll Liabilities	-174.46	174.46
OTAL					-174.46	174.46
aycheck	11280	03/19/2021	CHERIE L FERGUSON	OPERATING FUND		-466.25
				Wages	-52.49	52,49
				Wages	-533.43	533.43
				Payroll Liabilities	36.85	-36.85
				Payroll Liabilities	-55.31 55.31	55.31 -55.31
				Payroli Liabilities	27.00	-33.31
				Medicare & Social Se Payroli Liabilities	-36.33	36.33
				Payroll Liabilities	36.33 36.33	-36.33 -36.33
				Medicare & Social Se	-8.49	-30.33
				Payroll Liabilities Payroll Liabilities	8.49	-8.49
				Payroll Liabilities	8.49 11.00	-8.49
				Unemployment Insura	-0.59	-11.00 0.59
OTAL				Payroli Liabilities	0.59	-0.59
					-468.25	466.25
lycheck	11281	03/19/2021	KEENAN L ELLIOTT	OPERATING FUND		-915.34
				Wages	-1,640.87	1,640.87
				Payroll Liabilities Health Insurance	103.21	-103.21
				Payroll Liabilities	-343.01 343.01	343.01 -343.01
				IPERS	-154.90	154.90
				Payroll Liabilities Payroll Liabilities	154.90	-154.90
				Payroll Liabilities	114.33	-114.33
				Payroll Liabilities	174.46 151.00	-174.46
				Medicare & Social Se	-101.74	-151.00 101.74
				Payroll Liabilities	101.74	-101.74
				Payroll Liabilities Medicare & Social Se	101.74 -23.79	-101.74
				Payroll Liabilities	23.79	23.7 <del>9</del> -23.79

March 11 through April 14, 2021

Туре	Num	Date	Name	Item	Account	Paid Amount	Original Amount
					Payroli Liabilities Unemployment Insura Payroli Liabilities	57.00 -1.64 1.64	-57.00 1.64 -1.64
TOTAL						-915.34	915.34
Paycheck	11282	03/19/2021	NICK T SCHUTT		OPERATING FUND		-859.95
					Wages Payroll Liabilities	-1,340.09 84.29	1,340.09
					IPERS	-126,50	-84,29 126,50
					Payroll Liabilities	126.50	-126.50
					Health Insurance	-343.01	343.01
					Payroll Liabilities	343.01	-343.01
					Payroll Liabilities Payroll Liabilities	114.33 115.00	-114.33
					Medicare & Social Se	+83.08	-115.00 83.08
					Payroll Liabilities	83,08	-83.08
					Payroll Liabilities	83.08	-83.08
					Medicare & Social Se	-19.44	19.44
					Payroll Liabilities Payroll Liabilities	19.44 19.44	-19.44
					Payroll Liabilities	64.00	-19.44 -64.00
					Unemployment Insura	-1,34	1.34
2024					Payroll Liabilities	1.34	-1.34
TOTAL						-859.95	859.95
Paycheck	11283	03/19/2021	TERRY A KLAVER		OPERATING FUND		-1,835.53
					Wages	-2,665.42	2,665,42
					Payroll Liabilities	114,33	-114,33
					Health Insurance Payroll Liabilities	-343.01	343.01
					Payroll Liabilities	343.01 167.65	-343.01 -167.65
					IPERS	-251.62	-167.65 251.62
					Payroll Liabilities	251.62	-251.62
					Payroll Liabilities	228.00	-228.00
					Medicare & Social Se Payroll Liabilities	-165.26	165.26
					Payroll Liabilities	165.26 165.26	-165.26 -165.26
					Medicare & Social Se	-38.65	-105.20 38.65
					Payroll Liabilities	38.65	-38.65
					Payroll Liabilities	38.65	-38.65
					Payroll Liabilities Unemployment Insura	116.00	-116.00
					Payroll Liabilities	-2.66 2.66	2.66 -2.66
TOTAL					-	-1,835.53	1,835.53
Check	11284	03/16/2021	UNITED COOPERATI		FIRST STATE BANK		-482.50
					Diesel Fuel/Fuel Oll	-462.50	462.50
TOTAL					-	-462.50	462.50
Check	11285	03/11/2021	T&TLINE-X		FIRST STATE BANK		-425.00
					Vehicle&Equip. Parts	-425.00	425.00
TOTAL					-	-425.00	425.00

### March 11 through April 14, 2021

Туре	Num	Date	Name	Item Account	Paid Amount	Original Amount
Paycheck	11286	04/02/2021	CHERIE L FERGUSON	OPERATING FUND		-466.24
				Wages	-26,24	
				Wages	-20.24	26.24 22.58
				Wages	-537.09	537.09
				Payroll Liabilities IPERS	36.85	-36.85
				Payrol! Liabilities	-55.31	55.31
				Payroll Liabilities	55,31 27,00	-55.31
				Medicare & Social Se	-36.32	-27.00 36.32
				Payroll Liabilities	36.32	-36.32
				Payroll Liabilities	36.32	-38.32
				Medicare & Social Se Payroll Liabilities	-8.50	8.50
				Payroll Liabilities	8.50	-8.50
				Payroll Liabilities	8.50 11.00	-8.50
				Unemployment Insura	-0.59	-11.00 0.59
TOTAL				Payroll Liabilities	0.59	-0.59
					-466.24	466.24
Paycheck	11287	04/02/2021	KEENAN L ELLIOTT	OPERATING FUND		-904.61
				Wages	-1,624,91	1,624.91
				Payroll Liabilities	102.21	-102.21
				Health Insurance	-343.01	343.01
				Payroll Liabilities	343.01	-343.01
				IPERS Payroll Liabilities	-153.39	153.39
				Payroll Liabilities	153.39	-153.39
				Payroll Liabilities	114.33 174.46	-114.33
				Payroll Liabilities	149.00	-174.46 -149.00
				Medicare & Social Se	-100.74	100.74
				Payroll Liabilities	100.74	-100.74
				Payroll Liabilities Medicare & Social Se	100.74	-100.74
				Payroll Liabilities	-23.56	23.58
				Payroli Liabilities	23.56 23.56	-23.56
				Payroll Liabilities	56.00	-23.56 -56.00
				Unemployment Insura	-1.63	1.63
OTAL				Payroll Liabilities	1.63	-1.63
					-904.61	904.61
aycheck	11288	04/02/2021	NICK T SCHUTT	OPERATING FUND		-993.14
				Wages	-42.05	42.05
				Wages	-124.95	124,95
				Wages Payroll Liabilities	-1,365.03	1,365.03
				IPERS	96.36	-96.36
				Payroll Liabilities	-144.62 144.62	144.62
				Health Insurance	-343.01	-144.62 343.01
				Payroll Liabilities	343.01	-343.01
				Payroll Liabilities	114.33	-114.33
				Payroll Liabilities	138.00	-138.00
				Medicare & Social Se Payroll Liabilities	-94,99	94.99
				Payroll Liabilities	94.99	-94.99
				Medicare & Social Se	94.99 -22.21	-94.99 22.21
				Payroll Liabilities	22.21	-22.21
				Payroll Liabilities	22.21	-22.21
				Payroll Liabilities	73.00	-73.00
				Unemployment Insura Payroll Liabilities	-1.53	1.53
OTAL					1.53	-1.53
					-993_14	993.14

### March 11 through April 14, 2021

Туре	Num	Date	Name	ltem	Account	Pald Amount	Original Amount
Paycheck	11289	04/02/2021	TERRY A KLAVER		OPERATING FUND		-1,835.54
TOTAL					Wages Payroll Liabilities Health Insurance Payroll Liabilities Payroll Liabilities Payroll Liabilities Payroll Liabilities Medicare & Social Se Payroll Liabilities Payroll Liabilities Payroll Liabilities Payroll Liabilities Payroll Liabilities Payroll Liabilities Payroll Liabilities	-2,665.42 114.33 -343.01 343.01 167.65 -251.62 228.00 -165.25 165.25 165.25 165.25 -38.65 38.65 38.65 116.00 -2.67 2.67	2,665,42 -114,33 343,01 -343,01 -167,85 251,62 -251,62 -251,62 -228,00 165,25 -165,25 -165,25 -165,25 -38,65 -38,65 -38,65 -38,65 -116,00 2,67 -2,67
Check	11291	03/30/2024				-1,835.54	1,835.54
	11201	03/30/2021	UNITED COOPERATI		FIRST STATE BANK		-443.75
TOTAL					Diesel Fuel/Fuel Oil	-443.75	443.75
						-443.75	443.75

## HAMILTON COUNTY SOLID WASTE COMMISSION Unpaid Bills Detail As of April 14, 2021

Memo	Amount
AUDITOR OF STATE AUDIT FILING FEE	175.00
Total AUDITOR OF STATE	175.00
BAUER TIRE &TAXIDERMY LLC TIRES	811.00
Total BAUER TIRE & TAXIDERMY LLC	811.00
BLUE RIBBON PELHAM WATERS BOTTLED WATER SERVICE	7.75
Total BLUE RIBBON PELHAM WATERS	7.75
BOMGAARS TARP REPAIR GROMMET AND STRAPS	20.98
Total BOMGAARS	20.98
CARD SERVICES	
STAMPS PICK UP WASH	55.00 10.70
Total CARD SERVICES	65.70
COOPERATIVE TELEPHONE EXCHANGE PHONE & INTERNET SERVICE	138.37
Total COOPERATIVE TELEPHONE EXCHANGE	138.37
EVORA CONSULTING LANDFILL FINANCIAL ASSURANCE REVIEW	950.00
Total EVORA CONSULTING	950.00
FREEMAN JOURNAL MINUTES PUBLICATION	204.22
Total FREEMAN JOURNAL	204.22
HY-VEE MEETING SNACKS, SPOONS, COFFEE	20.45
Total HY-VEE	20.45
LIBERTY TIRE RECYCLING, LLC	
	594.27
Total LIBERTY TIRE RECYCLING, LLC	594.27
MIDWEST ELECTRONIC RECOVERY TV & ELECTRONICS RECYCLING	1,302.20
Total MIDWEST ELECTRONIC RECOVERY	1,302.20
NAPA AUTO PARTS	
VOLVO STARTER DEISEL EXHAUST FLUID	509.99 119.88
	2.98
FUEL LINE HOSE BATTERIES	1.69 3.89
Total NAPA AUTO PARTS	638.43
NCIARSWA MARCH GATE FEES	47,256.40
Total NCIARSWA	47,256.40
	47,200.40

Мето	Amount
OVERHEAD DOOR COMPANY OF WEBSTER COUNTY	
VERHEAD DOOR SERVICED	221.35
Total OVERHEAD DOOR COMPANY OF WEBSTER COUNTY	221.35
PRINTING SERVICES, INC.	
DDRESS LABELS	
NER	35.99
ST-ITS	126.99
HLIGHTERS	14.99
PY PAPER	7.99
	45.90
otal PRINTING SERVICES, INC.	231.86
THE TILE PROS	
CHATE DISPOSAL	
	391.22
otal THE TILE PROS	
	391.22
J.S. CELLULAR	
L PHONE SERVICE	139.68
	100.00
otal U.S. CELLULAR	139.68
NITED COOPERATIVE	
UP GAS	
	74.43
Total UNITED COOPERATIVE	
	74.43
EBSTER CITY MUNICIPAL UTILITIES	
CTRICAL SERVICE	114.55
TRICAL SERVICE	378.48
	378.48
tal WEBSTER CITY MUNICIPAL UTILITIES	493.03
AL	
	53,736.34

#### HAMILTON COUNTY SOLID WASTE COMMISSION A/R Aging Summary As of March 31, 2021

	Current	<u> </u>	31 - 60	61 - 90	> 90	TOTAL
AG SOURCE	219.71	0.00	-61.82	0.00		
ALL SEASON GUTTERS	78.07			0.00		
ANDY JONES ROCK & DIRT	16.05	0.00				
APPLIANCE PLUS	107.94		0.00		0.00	
BRIAN CRAVEN CONSTRUCTION	16.05		0.00			
CASADY BROTHERS IMPLEMENT	422.82		0.00	0.00		
CITY OF BLAIRSBURG	0.00	0.00	241.88	0.00		
CITY OF KAMRAR	15.00	0.00	0.00	0.00		4.1.00
CITY OF WEBSTER CITY	0.00	31.53	0.00	0.00		10.00
DAILY FREEMAN JOURNAL	16.05	0.00	0.00	0.00		01.00
DAVE SCOTT CONSTRUCTION	179.80	0.00	0.00	0.00	0.00	14.00
DAYTON DEVELOPMENT	16.05	0.00	0.00	0.00	0.00	
FOAM CATZ	1,005.11	0.00	0.00	0.00	0.00	
GOOD LIFE RV	154.51	0.00	0.00	0.00	0.00	11000.11
HAMILTON COUNTY ENGINEER	391.64	0.00	0.00	0.00	0.00	
HUBBARD CONCRETE	38.22	0.00	0.00	0.00	0.00	391.64
INGRAHAM CONSTRUCTION	387.90	0.00	0.00	0.00	0.00	38.22
INTERIOR SPACES	50.21	0.00	0.00	0.00	0.00	387.90
IOWA DEPARTMENT OF TRANSPORTATION	0.00	0.00	0.00	0.00	2.98	50.21
J&C BUILDERS, LCC	491.97	0.00	0.00	0.00	0.00	2.98
JAYCOX CONSTRUCTION	55.30	0.00	0.00	0.00	0.00	491.97
MANN-SON PROPERTIES	52.85	0.00	0.00	0.00	0.00	55.30 52.85
MCDOWELL & SONS CONTRACTORS, INC.	375.80	0.00	0.00	0.00	0.00	
MERTZ ENGINEERING CO.	290.31	0.00	0.00	0.00	0.00	375.80 290.31
MIDWEST ECOSTRUCTION	315.31	0.00	0.00	0.00	0.00	315.31
MORTENSON PROPERTIES	16.05	0.00	0.00	0.00	0.76	16.81
NICK MURPHY CONSTRUCTION	59.36	0.00	0.00	0.00	0.00	59.36
NORTH CENTRAL TURF	195.97	0.00	0.00	0.00	0.00	195.97
PAGEL REPAIR AND LOCK	143.13	0.00	0.00	0.00	0.00	143,13
REMINGTON SEEDS	261.85	0.00	0.00	0.00	0,00	261.85
RUBA LAWN CARE SEAMLESS PROS LLC	72.03	45.32	0.00	0.00	0.00	117.35
STANKODE TELEDUONE COOPER ANNO	306.08	130.12	0.00	0.00	0.00	436.20
STANHOPE TELEPHONE COOPERATIVE STARK AG	224.70	0.00	0.00	0.00	0.00	224.70
STEIN HEATING & COOLING	95.15	0.00	0.00	0.00	0.34	95.49
STEVE'S CENTRAL VACUUM	1,924.05	-91.89	0.00	0.00	0.00	1,832.16
T&T RENTALS	25.21	0.00	0.00	0.00	0.00	25.21
THE TRASH MAN	57.74	0.00	0.00	0.00	0.00	57.74
TILE PROS, INC.	72,210.76	0.00	0.00	0.00	0.00	72.210.76
TONY'S TIRE SERVICE, INC.	51.23	0.00	0.00	0.00	0.00	51.23
UNITED CO-OPERATIVE	0.26	17.08	0.00	0.00	0.00	17.34
VAN DIEST MEDICAL CENTER	0.00	0.00	1.00	0.00	0.00	1.00
WASTE MANAGEMENT	0.00	0.00	0.00	0.00	0.46	0.46
WEBSTER CITY COMMUNITY SCHOOLS	183.96	199.91	0.00	0.00	0.00	383.87
ZATLOUKAL CONSTRUCTION	41.80	0.00	0.00	0.00	0.00	41.80
	16.05	0.00	0.00	0.00	0.00	16.05
TOTAL	80,582.05	332.07	181.06	0.00	4.54	81,099.72

Accrual Basis

## HAMILTON COUNTY SOLID WASTE COMMISSION Sales by Customer Summary March 2021

	Mar 21
AG SOURCE	205.32
ALL SEASON GUTTERS	72.96
ANDY JONES ROCK & DIRT	15.00
	100.88
BRIAN CRAVEN CONSTRUCTION	15.00
CASADY BROTHERS IMPLEMENT	395.16
	14,929,71
DAILY FREEMAN JOURNAL	15.00
DAILT FREEMAN JOURNAL	75.00
DAVE SCOTT CONSTRUCTION DAYTON DEVELOPMENT	168.04
FOAM CATZ	15.00
GOOD LIFE RV	939.36
	144.40
HAMILTON COUNTY ENGINEER HUBBARD CONCRETE	391,64
INGRAHAM CONSTRUCTION	35.72
INTERIOR SPACES	362.52
	61.92
IOWA DEPARTMENT OF TRANSPORTATION J&C BUILDERS, LCC	351.12
JAYCOX CONSTRUCTION	459.80
MANN-SON PROPERTIES	51.68
	49.40
MCDOWELL & SONS CONTRACTORS, INC. MERTZ ENGINEERING CO.	375.80
MIDWEST ECOSTRUCTION	271.32
MORTENSON PROPERTIES	294.68
NICK MURPHY CONSTRUCTION	15.00
NORTH CENTRAL TURF	148.20
PAGEL REPAIR AND LOCK	183.16
REMINGTON SEEDS	133.76
RUBA LAWN CARE	244.72
SEAMLESS PROS LLC	67.36
STANHOPE TELEPHONE COOPERATIVE	286.19
STARK AG	210.00
STEIN HEATING & COOLING	88.92
STEVE'S CENTRAL VACUUM	1,798.16
T&T RENTALS	23.56
THE TRASH MAN	53.96
TILE PROS, INC.	72,210.76
TONY'S TIRE SERVICE, INC.	47.88
WASTE MANAGEMENT	0.26
WEBSTER CITY COMMUNITY SCHOOLS	183.96
ZATLOUKAL CONSTRUCTION	95.00
	15.00
TOTAL	95,602.28

#### HAMILTON COUNTY SOLID WASTE COMMISSION Profit & Loss March 2021

**Cash Basis** 

	Mar 21
Income	
OPERATING FUND	
ASSESSMENTS	15,957,22
GATE CHARGES	10,007.EL
APPLIANCES	360.00
C&D	12,588.37
CONCRETE	4.00
ELECTRONICS	35.00
MSW	46,759.92
	40,708.92
PACKER	1,160.00
TIRES	149.00
TVS	825.00
GATE CHARGES - Other	-131.32
Total GATE CHARGES	61,749.97
SCRAP METAL SOLD	322.30
OPERATING FUND - Other	3.31
Total OPERATING FUND	78,032.80
Total Income	78,032.80
Expense	
Operating Fund Expenses	
Building Supplies	
Cell Phone Service	92.34
	134.68
Diesel Fuel/Fuel Oil	1,461.25
Drinking Water Service	71.25
	957.78
ELECTRONICS RECYCLING	1,160.45
Equipment and Vehicle Repairs	839.75
Gasoline	151.21
Meeting/Training Expenses	14.97
MISC EXPENSES	80.00
NCIARSWA Gate Fees	27,658.40
Office Supplies	9.11
Payroll Expenses	
Health Insurance	2,058.06
IPERS	1,164.08
Medicare & Social Security	943.36
Unemployment Insurance	12.32
Wages	12,331.28
Total Payroli Expenses	16,509.10
Phone & Internet Service	136.85
Postage	22.00
RCC DISPOSAL/SUPPLIES	4,917.09
Security Monitoring	348.48
Tires	265.00
Uniform Service	129.13
Vehicle&Equip. Parts&Supplies	2,224.15
Total Operating Fund Expenses	57,182.99
Total Expense	57,182.99
Net Income	20,849.81
	20,043.01

HAMILTON COUNTY SOLID WASTE COMMISSION Profit & Loss Budget vs. Actual July 2020 through March 2021	
---	--

Besis	- 165 of 176
Cash	165 of 176

	1ul 20 - Mar 21	Budget	\$ Over Budget	% of Budget
	11,088.76	0:00	11,088.76	100.0%
ASSESSMENTS BAD CHECK FEES FARM INCOME CAST TAY REFLIND	50,147,56 0.00 1,893.41	67,185,00 0.00 1,500,00	-17,037,44 0.00 393,41	74.6% 0.0% 126.2%
GATE CHARGES	<b>0</b> .0	20.02	-50.00	0.0%
APPLIANCES C&D	4,160.00 254 992 59	88	4,150.00	100.0%
CONCRETE	394.24	0.00	204,24 394,24	100.0%
LATEX PAINT	7.35.00 288.00	800	735.00 288.00	100.0%
MSW	445,922.57	000	445,922.57	100.0%
PACKER PCC FRES	8,117.00	0.00	8,117.00	100.0%
TIRES	1200.07 5,9990.50	0.00	-873.93 5 939 50	12.6%
TVS GATE CHARGES - Other	7,5500.00 -887.89	0.00	7,580.00	100.0%
Total GATE CHARGES	727,437.08	1,051,000.00	-323,562.92	69.2%
INTEREST	0.0	1,800.00	-1,800.00	%O'O
SCRAP METAL SOLD	2,288.28 4 260 53	200.00	2,088.28	1,144.1%
<b>OPERATING FUND - Other</b>	335.18	000	- / 39.4/ 335.18	85.2% 100.0%
Total OPERATING FUND	786,362.04	1,126,735.00	-340,372,96	%869
POST CLOSURE RESERVE FUND INTEREST ON INVESTMENTS	0.00	6,000.00	-6,000.00	0.0%
Total POST CLOSURE RESERVE FUND	0.00	6,000.00	-6,000.00	200
Total Income	797,450.80	1,132,735.00	-335,284,20	70.4%
Expense Equipment reserve fund Equipment purchases	45,080.00	145,000.00	00'026'66-	31.1%
Total EQUIPMENT RESERVE FUND	45,080,00	145,000.00		311%
LANDFILL POST CLOSURE FUND CONSULTING ENGINEERING FEES DISCONTINIATEND PROJECT	1,625.00	5,058,00	-3,433.00	
LAB TESTING	1,009.35	4 595 00	0.00	0.0%
LEACHATE DISPOSAL	1,160.54	2,500.00	-1,339.46	46.4%
LEACHATE SEEP KEPAIK LEACHATE SYSTEM REPORTS	0.00	3,000.00	-3,000.00	0.0%
OTHER DYSURSEMENTS WATER QUALITY REPORTS	143.75 7,375.00	2,000,00 790,00 9,250,00	-6,553.00 -646.25 -1 875 m	27,3% 18.2% 70.7%
Total LANDFILL POST CLOSURE FUND	13.788 64	24.261 M		
		nn's03'50	-20,472.36	40.2%

Page 1

HAMILTON COUNTY SOLID WASTE COMMISSION Profit & Loss Budget vs. Actual July 2020 through March 2021

Page 2

## HAMILTON COUNTY TRANSFER STATION

## (Managers Report for March 2021)

#### Travis Trailer New Tarp Project

The Travis trailer tarp started tearing at the rear of the trailer resulting in it being sidelined for repair. After we took trailer measurements for the new tarp and passed them off to Bill at Central Trailer the plan was to deliver trailer and have new tarp installed with in 3-4 days. With the help of the Covid Virus the Tarp manufacturer had consolidated operations to one shop with in the state of Iowa. That consolidation pushed new tarp completion out 7-10 days. After that Central Trailer lost a good portion of their operations to Covid also. Our Travis Trailer finally returned home after 3-weeks. The new tarp is mesh which is a better fit for our industry less wind drag and litter containment. Its great to have it back with the large inbound tonnages.

## **Employee Planned Return to Work**

We had planned on Kevin returning to work on Tuesday, April 6th. With the return of our Trailer from Altoona on the 5th I decided to move that back to the 13th of April. Kevin was okay with that along with the rest of my employees. We look forward to having the extra help back to work.

## **Reduction Of Landfill Activities Project**

I made a phone call to Lauren at Evora a couple weeks ago regaurding our Landfill Water Quality and Leachate Measurements that are still being done at a quarterly frequency with our system being capped off. My request was for a proposed action plan to understand future cost saving opportunities. She assured me that we would have a report with in the next couple weeks.

TENNY A. KLAVER

						OMMISSIC	<b>VIN</b>		
		TOTAL	arch - 202					<u> </u>	
			CHARGE	CASH	CASH		PACKER	DAY PACKER	LATE
DATE	DAY	TONS	RECEIPTS	RECEIPTS		TOTAL	WEIGHT	DUMPED &	PAINT
1		TO BLDG.	TO BLDG.	TO PACKE		RECEIPTS	(TONS)	DISPOSAL CHG	FEES
2	Monday Tuesday	53.93							
3	Wed	36.36							
4		51.84		<u> </u>					
	Thursday	52.61				4381.37			
_	Fri	78.8				6181.58			
6	Sat	9.59		119.00	698.37	1035.71			
7	Sun			0.00	0.00	0.00			
8	Monday	59.03		114.00	881.38	4754.98			
9	Tuesday	51.33		0.00	373.66	4108.47			
10	Wed	54.63	3859.67	38.00	364.93	4321.60			
	Thursday	50.88	3282.35	54.00	463.15	3914.58			
_12	Fri	65.7	4535.27	40.00	607.53	5272.80			
13	Sat	12.97	108.68	102.00	1072.08	1481.06			
14	Sun	0	0.00	0.00	0.00	0.00			
15	Monday	39.4	2949.71	0.00	250.08	3244.79			
16	Tuesday	27.93	1647.75	8.00	511.78	2177.53			
17	Wed	40.24	2480.67	8.00	239.41	2835.05			
18	Thursday	62.36	4162.62	40.00	432.81	4660.43			
19	Fri	53.3	3536.66	16.00	651.79	4332.45			
20	Sat	12.15	444.87	195.00	612.95	1287.82	3.52	267.52	- <u>·</u>
21	Sun	0	0.00	0.00	0.00	0.00			
22	Monday	67.37	4324.67	48.00	983.47	5471.14			
23	Tuesday	40.45	2971.48	8.00	253.00	3257.48			
24	Wed	50.13	3579.92	24.00	268.69	3887.61			
25	Thursday	33.27	2415.84	8.00	173.00	2596.84			
26	Fri	43.08	2901.63	16.00	434.28	3601.61			
27	Sat	15.06	419.57	72.00	895.27	1580.84			
28	Sun	0	0.00	0.00	0.00	0.00			
29	Monday	52.01	3364.54	8.00	744.35	4240.89			
30	Tuesday	42.55	3004.52	32.00	308.84	3375.36		·	
31	Wed	40.93	2982.82	63.00	198.62	3584.64			
Τ	TOTAL	1197.90	79921.59	1157.00	13255.72	96786.56	3.52	267.52	0.00
ŀ	TOTAL AVG	44.37	2960.06	42.85	490.95	3584.69	0.13	9.91	0.00 0.00

### HAMILTON COUNTY SOLID WASTE COMMISSION March - 2021 MONTHLY REPORT

										r
				1				DAILY	TONS O	F TONS
B			ubes & Rims		-White Good		Tv & Electronics		GECONSTR	R. OF MS
DATE	DAY			UNITS	RECEIPTS		RECEIPTS	TONS	TO BLDO	WAST
1	Monday	2.00	10.00	4.00	40.00	0.00	0.00	43.81	2.37	50.
2	Tuesday	0.00	0.00	0.00	0.00	0.00	0.00	34.74	5.97	30.
3	Wed	2.00	7.00	0.00	0.00	0.00	0.00	40.56	2.61	49.
4	Thursday	16.00	80.00	6.00	60.00	8.00	120.00	50.27	5.01	47.
5	Fri	2.00	10.00	2.00	20.00	1.00	15.00	37.20	14.25	64.
6	Sat	0.00	0.00	2.00	20.00	0.00	0.00	42.01	0.00	9.
7	Sun	0.00	0.00	0.00	0.00	0.00	0.00	0.00	0.00	0.0
8	Monday	3.00	15.00	1.00	10.00	1.00	15.00	49.14	1.83	57.
9	Tuesday	0.00	0.00	2.00	20.00	7.00	105.00	83.50	2.87	48.
10	Wed	3.00	15.00	0.00	0.00	4.00	44.00	40.33	1.81	52.
11	Thursday	2.00	14.98	5.00	52.10	3.00	48.00	65.72	2.52	48.
12	Fri	15.00	75.00	0.00	0.00	1.00	15.00	35.64	12.27	53.4
13	Sat	12.00	63.50	3.00	30.00	7.00	105.00	20.69	0.00	12.9
14	Sun	0.00	0.00	0.00	0.00	0.00	0.00	0.00	0.00	0.0
15	Monday	0.00	0.00	0.00	0.00	3.00	45.00	38.60	1.78	
16	Tuesday	0.00	0.00	1.00	10.00	0.00	0.00	54.56	2.81	37.6
17	Wed	13.00	65.00	2.00	20.00	2.00	22.00	39.01	0.64	25.0
18	Thursday	0.00	0.00	1.00	10.00	1.00	15.00	35.12	2.30	39.6
19	Fri	7.00	35.00	3.00	30.00	3.00	45.00	33.39	1.92	60.0
20	Sat	0.00	0.00	2.00	20.00	1.00	15.00	24.24	1.05	51.3
21	Sun	0.00	0.00	0.00	0.00	0.00	0.00	0.00	0.00	11.1
22	Monday	0.00	0.00	10.00	100.00	1.00	15.00	55.21	2.55	0.0
23	Tuesday	0.00	0.00	1.00	10.00	1.00	15.00	65.27	0.00	64.8
24	Wed	1.00	5.00	1.00	10.00	0.00	0.00	48.98	1.88	40.4
25	Thursday	0.00	0.00	0.00	0.00	0.00	0.00	59.05	0.00	48.2
	Fri	0.00	0.00	1.00	10.00	31.00	239.70	18.67	2.56	33.2
27	Sat	0.00	0.00	6.00	60.00	10.00	134.20	22.18	┝━─━╋	40.5
	Sun	0.00	0.00	0.00	0.00	0.00	0.00	0.00	0.00	15.0
	Monday	4.00	20.00	3.00	30.00	6.00	74.00		0.00	0.00
	Tuesday	0.00	0.00	0.00	0.00	2.00	30.00	31.31	3.08	48.93
	Wed	17.00	172.27	2.00	20.70	11.00	147.23	53.39	2.70	39.85
	TOTAL	99.00	587.75	58.00				52.93	2.04	38.89
- F	TOTAL AVG	3.67	21.77		582.80	104.00	1264.13	1175.52	76.82	1120.13
Ľ		5.07	41.//	2.15	21.59	3.85	46.82	43.54	2.85	41.49

# **BINNS & STEVENS DUST CONTROL**

WE ARE TAKING ORDERS IN HAMILTON COUNTY FOR 2021.

PHONE – 641-672-2566 Check out our website at <u>www.binnsandstevens.com</u>

When you spread LIQUIDOW<sup>TM</sup> Liquid Calcium Chloride on unpaved roads, a lot of problems clear up. <sup>\*TM Trademark of Occidental Chemical Corporation</sup>

CALCIUM CHLORIDE ATTRACTS MOISTURE; THIS IS WHAT MAKES IT AN EXCELLENT DUST CONTROL AGENT. IT IS PRODUCED FROM NATURAL BRINE DEPOSITS FOUND UNDERGROUND SO IT IS SAFE TO THE ENVIRONMENT. DUST CONTROL IS NOT TOTAL DUST ELIMINATION.

IF YOU WOULD LIKE TO HAVE DUST CONTROL APPLIED IN HAMILTON COUNTY THE PERMIT MUST BE FILLED OUT COMPLETELY, <u>AND SIGNED</u>, THEN SENT TO BINNS & STEVENS, P.O. BOX 1005 OSKALOOSA, IA. 52577 (WITH PAYMENT) BEFORE <u>APRIL 15, 2021.</u>

LATE APPLICATIONS WILL NOT GET DUST CONTROL UNTIL A LATER DATE

## DUE TO WEATHER, ROAD, & TRAFFIC CONDITIONS 2 APPLICATIONS ARE RECOMMENDED

<u>A MINIMUM LENGTH OF 500' IS REQUIRED</u> PRICES FOR THE 2021 SEASON (TAX INCLUDED)

1 APPLICATION 500' - \$224.00 - ADDITIONAL FOOTAGE OVER 500' (\$.448 per foot)

2 APPLICATIONS 500' - \$423.00 - ADDITIONAL FOOTAGE OVER 500' (\$.846 per foot)

\*THERE IS A \$25.00 FEE ON ALL RETURNED CHECKS\* \*\$100.00 FEE IF A SMALL CLAIM IS FILED\*

PLEASE HAVE AREA TO BE TREATED CLEARLY FLAGGED AND VISIBLE AT EACH END FOR THE ENTIRE SEASON (MAY TO OCTOBER) EXPLAIN ON THE PERMIT WHERE TREATMENT IS TO BE PLACED. IF FLAGS ARE NOT VISIBLE DRIVERS WILL USE THEIR OWN JUDGMENT FOR LOCATION. PLEASE NOTE: ALL SPOTS WILL BE MEASURED. <u>ANY FOOTAGE FLAGGED OVER AMOUNT ORDERED WILL BE BILLED TO CUSTOMER.</u> IF YOU ARE NOT SURE OF FLAG DISTANCE AND DO NOT WANT MORE THAN ORDERED PLEASE WRITE IT ON THE PERMIT.

※ことでは2月初間後後後に20日にに決壊せた。	Contractory of the State of the
	and the second secon
•	Dust Control Permit No.
	Expiration Date
PERMIT APPL SURFACE APPLICATION OF IN HAMILTON ( February	ICATION FOR DUST CONTROL MATERIAL
Applicant Name: AREUD ALSEN	1
Address: 2295- 26071+ ST	1010. 17.
City, State, Zip: WEBSTER CITY. DA 5	Cell #:
E-Mail Address:	<u>1570</u> Fax #:
Location (Township, Section): <u>TwhePew</u> Location (E-911 System):	
Number of Applications Desired	Footage
******	*****
Contractor Name: Binns & Stevens	Tele. #: <u>641-672-2566</u>
damen DO D	Cell #:
ity, State, Zip: <u>Oskaloosa, IA 52577</u>	Fax #: <u>641-672-1904</u>

34.94

### PERMIT PROVISIONS

- 1. The contractor does agree in order to protect itself, as well as Hamilton County, to have in force a general liability insurance policy during the time of construction in the amount of at least Seven-hundred, fifty-thousand dollars (\$750,000). A Certificate of Insurance will be provided to Hamilton County prior to any construction.
- 2. Traffic control devices, procedures, layouts, signing, and pavement markings installed within the limits of this permit shall conform to the "Manual on Uniform Traffic Control Devices

for Streets and Highways" as adopted by the DOT per 761 of the Iowa Administrative Code chapter 130.

- 3. Work to be performed in May and August dependent on weather conditions.
- 4. The applicant shall obtain the permit form directly from their preferred supplier, fill the form out completely, and submit with payment to the company they select to apply the dust control material. The contractor shall also sign the permit and submit to the Hamilton County Engineer for final approval and road preparation.
- 5. Applicants shall make arrangements with the supplier and applicator of their choosing and financing of the work shall be the sole responsibility of the applicant.
- 6. The <u>only</u> materials, which may be used on the roadway for dust control, are calcium chloride, magnesium chloride, lignin sulfonate, or soybean oil.
- 7. The contractor shall inform the County Engineer at least five days prior to application so the road surface can be prepared for the dust treatment or in the event the particular road is scheduled for granular resurfacing, spot resurfacing can be applied by the County prior to the dust treatment.
- 8. The county shall continue to perform the necessary maintenance and construction functions required within and upon the treated roadway, and if potholes or other roughness develops, the surface will be bladed to fill the depressions and smooth the surface. Any damage, or apparent damage, of the treated roadway resulting from any operation by Hamilton County shall in no way obligate Hamilton County for its repair or restoration. Blading roads for winter preparation will begin approximately October 1 depending on road and weather conditions.

Date 3/9/21

(Contractor's Signature)

Date

PERMIT APPROVED BY:

Hamilton County Engineer

FORM REVISED: Pebruary 13, 2020

Date

The second of th
· · · · · · · · · · · · · · · · · · ·
Dust Control Permit No.
Expiration Date
DEDMIT A DIT TO ATT AND TO A TT AND A
SURFACE APPLICATION OF DUST CONTROL MATERIAL
February 13, 2020
Applicant Name: JIM Gn/SEI/
Address: 2230-260TH ST. Coll #
City, State, Zip: WEBSTER CITY, TA 50595 Fax #:
E-Mail Address:
Location (Township, Section): INDEPENDENCE - SECTION #26
ENDEREDUCIVE - SECTION 26
Location (E-911 System):
Number of Applications Desired Footage 500 4
Special Instructions APAY FLAC TO ELAR
PERFECTION FLAG ID FLAG.
*******
Contractor Norman -
(if different from applicant)
City, State, Zip: <u>Oskaloosa. IA 52577</u> Fax #: <u>641-672-1904</u>

## PERMIT PROVISIONS

- 1. The contractor does agree in order to protect itself, as well as Hamilton County, to have in force a general liability insurance policy during the time of construction in the amount of at least Seven-hundred, fifty-thousand dollars (\$750,000). A Certificate of Insurance will be provided to Hamilton County prior to any construction.
- 2. Traffic control devices, procedures, layouts, signing, and pavement markings installed within the limits of this permit shall conform to the "Manual on Uniform Traffic Control Devices

for Streets and Highways" as adopted by the DOT per 761 of the Iowa Administrative Code chapter 130.

- 3. Work to be performed in May and August dependent on weather conditions.
- 4. The applicant shall obtain the permit form directly from their preferred supplier, fill the form out completely, and submit with payment to the company they select to apply the dust control material. The contractor shall also sign the permit and submit to the Hamilton County Engineer for final approval and road preparation.
- 5. Applicants shall make arrangements with the supplier and applicator of their choosing and financing of the work shall be the sole responsibility of the applicant.
- 6. The <u>only</u> materials, which may be used on the roadway for dust control, are calcium chloride, magnesium chloride, lignin sulfonate, or soybean oil.
- 7. The contractor shall inform the County Engineer at least five days prior to application so the road surface can be prepared for the dust treatment or in the event the particular road is scheduled for granular resurfacing, spot resurfacing can be applied by the County prior to the dust treatment.
- 8. The county shall continue to perform the necessary maintenance and construction functions required within and upon the treated roadway, and if potholes or other roughness develops, the surface will be bladed to fill the depressions and smooth the surface. Any damage, or apparent damage, of the treated roadway resulting from any operation by Hamilton County shall in no way obligate Hamilton County for its repair or restoration. Blading roads for winter preparation will begin approximately October 1 depending on road and weather conditions.

Date 3/9/21

(Contractor's Signature)

Date

PERMIT APPROVED BY:

Hamilton County Engineer

Date

FORM REVISED: February 13, 2020

Dust Control Permit No.
Expiration Date
PERMIT APPLICATION FOR SURFACE APPLICATION OF DUST CONTROL MATERIAL IN HAMILTON COUNTY, IOWA February 13, 2020
Applicant Name:       DELBORT       EGGARS       Tele. #:         Address:       2540       MCMURRAY       AVE       Cell #:       515-835-1172         City, State, Zip:       WEBSTER CITY, TA. 50595       Fax #:
E-Mail Address:
Location (Township, Section): <u>INDEPENDENCE</u> Sect 23
Location (E-911 System):
Number of Applications Desired
Special Instructions <u>APPLY</u> FLAG TO FLAG.
******
Contractor Name: Binns & Stevens Tele. #: 641-672-2566
Address: <u>PO Box 1005</u> Cell #:
City, State, Zip: <u>Oskaloosa. IA 52577</u> Fax #: <u>641-672-1904</u>

sauren daren dara (h.

12.1

1.201

### PERMIT PROVISIONS

···· 23. . 1

<u>\_</u>

- 1. The contractor does agree in order to protect itself, as well as Hamilton County, to have in force a general liability insurance policy during the time of construction in the amount of at least Seven-hundred, fifty-thousand dollars (\$750,000). A Certificate of Insurance will be provided to Hamilton County prior to any construction.
- 2. Traffic control devices, procedures, layouts, signing, and pavement markings installed within the limits of this permit shall conform to the "Manual on Uniform Traffic Control Devices

for Streets and Highways" as adopted by the DOT per 761 of the Iowa Administrative Code chapter 130.

- 3. Work to be performed in May and August dependent on weather conditions.
- 4. The applicant shall obtain the permit form directly from their preferred supplier, fill the form out completely, and submit with payment to the company they select to apply the dust control material. The contractor shall also sign the permit and submit to the Hamilton County Engineer for final approval and road preparation.
- 5. Applicants shall make arrangements with the supplier and applicator of their choosing and financing of the work shall be the sole responsibility of the applicant.
- 6. The <u>only</u> materials, which may be used on the roadway for dust control, are calcium chloride, magnesium chloride, lignin sulfonate, or soybean oil.
- 7. The contractor shall inform the County Engineer at least five days prior to application so the road surface can be prepared for the dust treatment or in the event the particular road is scheduled for granular resurfacing, spot resurfacing can be applied by the County prior to the dust treatment.
- 8. The county shall continue to perform the necessary maintenance and construction functions required within and upon the treated roadway, and if potholes or other roughness develops, the surface will be bladed to fill the depressions and smooth the surface. Any damage, or apparent damage, of the treated roadway resulting from any operation by Hamilton County shall in no way obligate Hamilton County for its repair or restoration. Blading roads for winter preparation will begin approximately October 1 depending on road and weather conditions.

HAMILTON CULTI SOLID WASTE Applicant's Signature

Date\_3/9/21

(Contractor's Signature)

Date

PERMIT APPROVED BY:

Hamilton County Engineer

Date \_

FORM REVISED: February 13, 2020